PLANNING AND ZONING COMMISSION MEETING AGENDA (CITY HALL, 385 SOUTH GOLIAD STREET, ROCKWALL, TEXAS JANUARY 14, 2025 IN THE CITY COUNCIL CHAMBERS AT 6:00 JANUARY 14, 2025 IN THE CITY COUNCIL CHAMBERS AT 6:00 PM

NOTES: [1] ADDITIONAL CASE INFORMATION CAN BE FOUND AT HTTPS://SITES.GOOGLE.COM/SITE/ROCKWALLPLANNING/DEVELOPMENT/DEVELOPMENT-CASES AND [2] TO PROVIDE INPUT ON A ZONING OR SPECIFIC USE PERMIT CASE PLEASE CLICK HERE OR CLICK ON THE LINK ABOVE AND USE THE ZONING AND SPECIFIC USE PERMIT INPUT FORM ON THE CITY'S WEBSITE.

CALL TO ORDER (I)

(II)**OPEN FORUM**

This is a time for anyone to address the Planning and Zoning Commission on any topic that is not already listed on the agenda for a public hearing. Per the policies of the City of Rockwall, public comments are limited to three (3) minutes out of respect for the time of other citizens. On topics raised during the OPEN FORUM, please know that the Planning and Zoning Commission is not permitted to respond to your comments during the meeting per the Texas Open Meetings Act.

(III)CONSENT AGENDA

These agenda items are administrative in nature or include cases that meet all of the technical requirements stipulated by the Unified Development Code (UDC) and Chapter 38, Subdivisions, of the Municipal Code of Ordinances, and do not involve discretionary approvals.

(1) Approval of Minutes for the December 30, 2024 Planning and Zoning Commission meeting.

(2) P2024-042 (HENRY LEE)

Consider a request by Brian Cramer of CCD - Rockwall, LLC for the approval of a Preliminary Plat for the Southside Hills Subdivision consisting of 384 single-family residential lots on a 262.94-acre tract of land identified as Tracts 17-13, 17-14, 17-15, 17-16, & 40-8 of the W. W. Ford Survey, Abstract No. 80, City of Rockwall, Rockwall County, Texas, zoned Planned Development District 99 (PD-99) for Single-Family 10 (SF-10) and limited General Retail (GR) District land uses, located on the east side of SH-205 [S. Goliad Street] south of the intersection of SH-205 and FM-549, and take any action necessary.

(3) P2024-043 (HENRY LEE)

Consider a request by Brian Cramer of CCD - Rockwall, LLC for the approval of a Master Plat for the Southside Hills Subdivision consisting of 384 single-family residential lots on a 262.94-acre tract of land identified as Tracts 17-13, 17-14, 17-15, 17-16, & 40-8 of the W. W. Ford Survey, Abstract No. 80, City of Rockwall, Rockwall County, Texas, zoned Planned Development District 99 (PD-99) for Single-Family 10 (SF-10) and limited General Retail (GR) District land uses, located on the east side of SH-205 [S. Goliad Streef] south of the intersection of SH-205 and FM-549, and take any action necessary.

(IV) PUBLIC HEARING ITEMS

This is a time for anyone to speak concerning their issues with a public hearing case. If you would like to speak regarding an item listed in this section, please submit a Request to Address the Planning and Zoning Commission (i.e. the yellow forms available at the podium or from staff). The Planning and Zoning Commission Chairman will call upon you to come forward at the proper time or will ask if anyone in the audience would like to speak. Please limit all comments to three (3) minutes out of respect for the time of other citizens.

(4) Z2024-061 (BETHANY ROSS)

Hold a public hearing to discuss and consider a request by Adam Buczek of the Skorburg Company on behalf of Dr. Karl Erwin of the Estate of Karl W. Erwin for the approval of a Zoning Change from an Agricultural (AG) District to a Planned Development District for Single-Family 10 (SF-10) District land uses on a 101.43-acre tract of land identified as Tract 4 of the J. M. Gass Survey, Abstract No. 88, City of Rockwall, Rockwall County, Texas zoned Agricultural (AG) District, generally located on the southside of North Country Lane east of the intersection of North Country Lane and FM-1141, and take any action necessary.

(5) Z2024-062 (HENRY LEE)

Hold a public hearing to discuss and consider a request by Tzemach Moshe Kalmenson for the approval of a Zoning Change amending Planned Development District 50 (PD-50) [Ordinance No. 23-60] to incorporate an additional 0.2010-acre parcel of land and amend the land uses for the purpose of allowing the House of Worship land use by Specific Use Permit (SUP) within the district being a 21.467-acre tract of land situated within the S. S. McCurry Survey, Abstract No. 146 and B. F. Boydston Survey, Abstract No. 14, City of Rockwall, Rockwall County, Texas, zoned Planned Development District 50 (PD-50) for Residential-Office (RO) District land uses and Single-Family 10 (SF-10) District, situated within the North Goliad Corridor Overlay (NGC OV) District, generally located along N. Goliad Street [SH-205] north of Olive Street and south of Live Oak Street, and take any action necessary.

(6) Z2024-064 (ANGELICA GUEVARA)

Hold a public hearing to discuss and consider a request by Inocencio Barron on behalf of Ariel Palacios for the approval of a <u>Specific</u> <u>Use Permit (SUP)</u> for Residential Infill in an Established Subdivision on a 0.1650-acre parcel of land identified as Lot 910-A0 of Rockwall Lake Estates #2 Addition, City of Rockwall, Rockwall County, Texas, zoned Planned Development District 75 (PD-75) for Single Family 7 (SF-7) District, addressed as 178 Lynne Drive, and take any action necessary.

(V) ACTION ITEMS

These items are not advertised public hearings and deal with discretionary approvals for the Planning and Zoning Commission related to variances and special exceptions to the technical requirements of the Unified Development Code (UDC) or Chapter 38, Subdivisions, of the Municipal Code of Ordinances.

(7) MIS2024-020 (ANGELICA GUEVARA)

Discuss and consider a request by Donyelle Fenton for the approval of a <u>Miscellaneous Case</u> for an <u>Exception</u> to the <u>Fence</u> Standards to allow the construction of a fence on a 0.239-acre parcel of land identified as Lot 5, Block A, Lakeridge Park Addition, City of Rockwall, Rockwall County, Texas, zoned Single-Family 10 (SF-10) District, addressed as 214 Lakeview Drive, and take any action necessary.

(VI) DISCUSSION ITEMS

- (8) <u>Director's Report</u> of post City Council meeting outcomes for development cases (RYAN MILLER).
 - Z2024-053: Zoning Change (AG to SF-10) for 205 Dial Lane (2ND READING; APPROVED)
 - Z2024-054: Amendment to Planned Development District 9 (PD-9) (2ND READING; APPROVED)
 - Z2024-055: Specific Use Permit (SUP) for a Detached Garage at 2348 Saddlebrook Lane (2ND READING; APPROVED)
 - Z2024-057: Specific Use Permit (SUP) for a *General Retail Store* at 1915 Alpha Drive (2ND READING; APPROVED)
 - Z2024-060: Zoning Change (AG to PD) for the Juniper Subdivision (2ND READING; APPROVED)

(VII) ADJOURNMENT

The City of Rockwall Planning and Zoning Commission reserves the right to adjourn into executive session at any time to discuss any matters listed on the agenda above, as authorized by Texas Local Government Code §55.071 (Consultation with City Attorney) or any other exception allowed under Chapter 551 of the Texas Local Government Code.

This facility is wheelchair accessible and accessible parking spaces are available. Request for accommodations or interpretive services must be made 48 hours prior to this meeting. Please contact the City Secretary's Office at (972) 772-6406 for further information.

I, Melanie Zavala, Planning and Zoning Coordinator for the City of Rockwall, Texas, do hereby certify that this Agenda was posted at City Hall, in a place readily accessible to the general public at all times, on <u>January 10, 2025</u> at 5:00 PM, and remained so posted for at least 72 continuous hours preceding the scheduled time of said meeting.

PLANNING AND ZOINING COMMISSION THE CARE AND A COMMISSION THE CARE AND

NOTES: [1] ADDITIONAL CASE INFORMATION CAN BE FOUND AT HTTPS://SITES.GOOGLE.COM/SITE/ROCKWALLPLANNING/DEVELOPMENT/DEVELOPMENT-CASES, AND [2] TO PROVIDE INPUT ON A ZONING OR SPECIFIC USE PERMIT CASE PLEASE CLICK HERE OR CLICK ON THE LINK ABOVE AND USE THE ZONING AND SPECIFIC USE PERMIT INPUT FORM ON THE CITY'S WEBSITE.

I.CALL TO ORDER

Chairman Deckard called the meeting to order at 6:00PM. Commissioners present were Vice-Chairman John Womble, Jay Odom and John Hagaman. Commissioners absent were Ross Hustings and Kyle Thompson. Staff members present were Director of Planning and Zoning Ryan Miller, Senior Planner Henry Lee, Planner Bethany Ross, Planning Technician Angelica Guevara, Planning Coordinator Melanie Zavala, Assistant City Engineer Jonathan Browning and Civil Engineer Madelyn price. Absent from the meeting was City Engineer Amy Williams.

II.OPEN FORUM

This is a time for anyone to address the Planning and Zoning Commission on any topic that is not already listed on the agenda for a public hearing. Per the policies of the City of Rockwall, public comments are limited to three (3) minutes out of respect for the time of other citizens. On topics raised during the OPEN FORUM, please know that the Planning and Zoning Commission is not permitted to respond to your comments during the meeting per the Texas Open Meetings Act.

Chairman Deckard explained how the open forum is conducted and asked if anyone who wished to speak to come forward at this time; there being no one indicating such Chairman Deckard closed the open forum.

III.CONSENT AGENDA

These agenda items are administrative in nature or include cases that meet all of the technical requirements stipulated by the Unified Development Code (UDC) and Chapter 38, Subdivisions, of the Municipal Code of Ordinances, and do not involve discretionary approvals.

1. Approval of Minutes for the December 10, 2024 Planning and Zoning Commission meeting.

Commissioner Conway made a motion to approve the Consent Agenda. Vice-Chairman Womble seconded the motion which passed by a vote of 5-0 with Commissioner Hustings and Thompson absent.

IV.ACTION ITEMS

These items are not advertised public hearings and deal with discretionary approvals for the Planning and Zoning Commission related to variances and special exceptions to the technical requirements of the Unified Development Code (UDC) or Chapter 38, Subdivisions, of the Municipal Code of Ordinances.

2. SP2024-050 (BETHANY ROSS)

Discuss and consider a request by Heath Hill of Lime Media Group, Inc. on behalf of JC4H Holdings, LLC – LMGHQ Series for the approval of an Amended Site Plan for Incidental Display in conjunction with an existing Industrial Facility on a 3.634-acre parcel of land identified as Lot 4, Block E, Rockwall Technology Park Addition, City of Rockwall, Rockwall County, Texas, zoned Light Industrial (LI) District, situated within the FM-549 Overlay (FM-549 OV) District, addressed as 2700 Observation Trail, and take any action necessary.

Planner Bethany Ross provided a brief summary regarding the applicants request. The property is currently zoned Light Industrial (LI) District. There currently is an existing industrial facility for use by a media company Lime Media. The applicant is requesting an Amended Site Plan for the purpose of allowing incidental display on the lot. According to the site data table provided by the applicant the proposed incidental display will encompass 1,728 SF of the site which is about 1.09% which is well below the maximum requirement of the Unified Development Code (UDC) for 30%. The Planning and Zoning is being tasked with determining if the incidental display proposed by the applicant which is not in conformance with the UDC for screening requirements which is reasonable for the subject property and warrants approval of an exception. Staff should point out that the incidental display would be contained in an interior property inside the Rockwall Tech park and will not have any visibility from high traffic and major roadways within the city. The proposed incidental display does not seem to appear to have any negative impact on any of the adjacent properties. Staff will be working with the applicant to ensure it meets the spacing requirements for the engineering standards. Exceptions are discretionary and require a supermajority vote.

Commissioner Conway mentioned what sign would it be.

Planner Bethany Ross explained it will be vehicles for productions they may have and will be stored on there lot to showcase.

Director of Planning and Zoning Ryan Miller explained they're primarily an advertising company and they make mobile advertising displays and they've stored them in the back but what the applicant has indicated is they recently purchased a company that makes art cars and will start doing seminary's on site that talk about how they make these particular cars and would like to display them.

Commissioner Conway made a motion to approve SP2024-050. Vice-Chairman Womble seconded the motion which passed by a vote of 5-0.

3. MIS2024-021 (BETHANY ROSS)

Discuss and consider a request by Jake Hodges of Kimley-Horn on behalf of Jeff Brockette of Vue Real Estate for the approval of a Miscellaneous Case for a Variance to the underground utility requirements in conjunction with a Medical Office Building on a 8.4841-acre tract of land identified as Tract 2-2 of the W. H. Barnes Survey, Abstract No. 26, City of Rockwall, Rockwall County, Texas, zoned Planned Development District 10 (PD-10) for Commercial (C) District land uses, situated within the SH-205 Overlay (SH-205 OV) District, located at the southeast corner of the intersection of S. Goliad Street [SH-205] and SH-276, and take any action necessary.

Planner Bethany Ross provided a brief summary regarding the applicants request. The property is currently zoned Commercial (C) District. The Planning and Zoning commission just approved a site plan for a Medical Office Building on November 26th. In addition to the site plan the Planning and Zoning commission also granted variances to stone and primary articulation. The applicant is now requesting a variance to the utility placement along State Highway 205 and State Highway 276 which requires all existing overhead to be undergrounded. This requirement follows within the Planned Development District 10 (PD-10), the Unified Development Codes (UDC) and the Municipal Code of Ordinances standards. When considering this request staff should know that the City Council and Planning and Zoning Commission have not approved variances related to the undergrounding of the utilities due to the potential of creating a precedence. That being said a request for variances are considered discretionary decisions for City Council pending a recommendation from the Planning and Zoning Commission.

Matt Booth 4890 Alpha Road

65

66

67

68

69

70

71 72

73

74

75

76

77

78

79

80 81

82

83

84 85

86 87

88 89

90 91

92

93 94

95 96

99

106

107

108

109

110

120

123

131

132

Dallas, TX 75244

Mr. Booth came forward and provided additional details in regards tot his request.

Commissioner Conway asked if the reason they're asking for the variance is because of financial reasons.

Chairman Deckard asked when the Overlay was done.

Director of Planning and Zoning Ryan Miller explained that they put the Overlay District requirements in place in the early 2000s but couldn't say when the underground requirement was added to the overlay district requirements.

Commissioner Odom asked when they budgeted did thy count on getting the variance or what had changed from there request.

Commissioner Conway made a motion to deny MIS2024-021. Chairman Deckard seconded the motion which was denied by a vote of 5-0.

97 98 V.DISCUSSION ITEMS

100 These items are for discussion between staff and the Planning and Zoning Commission and relate to administrative information and/or cases that will come 101 forward for action or public hearing at a future Planning and Zoning Commission meeting. Public comment on these cases can take place when these items 102 are considered for action by the Planning and Zoning Commission. The anticipated Planning and Zoning Commission public hearing and/or action date for the 103 following cases is January 14, 2025. 104

105 4. Z2024-061 (BETHANY ROSS)

Hold a public hearing to discuss and consider a request by Adam Buczek of the Skorburg Company on behalf of Dr. Karl Erwin of the Estate of Karl W. Erwin for the approval of a Zoning Change from an Agricultural (AG) District to a Planned Development District for Single-Family 10 (SF-10) District land uses on a 101.43-acre tract of land identified as Tract 4 of the J. M. Gass Survey, Abstract No. 88, City of Rockwall, Rockwall County, Texas zoned Agricultural (AG) District, generally located on the southside of North Country Lane east of the intersection of North Country Lane and FM-1141, and take any action necessary.

Adam Buczek

- 111 112 8214 Westchester Drive
- 113 Dallas, TX 75225

114 115 Mr. Buczek came forward and provided a brief summary in regards to his request. Mr. Buczek went over the location, Comprehensive Plan, Zoning 116 Request/ Concept Plan, Adjacent Compatibility, Project Features and Representative product. Explained that the location is Southside of North 117 Country lane East of the Intersection of North Country Lane and FM 1141. There will be five (5) lot types that consist of 210 total lots. Density would 118 be 2.07 units per acre. The smallest lot size will be 72' x 120'. There is 29.05 total acres of open space and 13.18 acres are non-flood. There will be 119 two phases and the projected timeline to finish would be 7 years.

121 Chairman Deckard asked if the ETJ lots were on City sewer and water. 122

Director of Planning and Zoning Ryan Miller mentioned that the City does not serve water or sewer to any properties outside of the City.

124 125 Planner Bethany Ross provided a brief summary regarding the request. Explained that the main thing is 2.07 gross unit per acre does not include 126 what is considered an increased amenity and they requested the applicant provide an amenity center. The concept plan also does not incorporate a 127 larger lot mix and connectivity to the public park on the west side of the development. Staff has also requested the applicant provide an exhibit 128 showing all the lots less than 12,000SF are located within 800 feet of public or private open space and change all the streets adjacent to the public 129 parks and private open spaces to a minimum of 41 foot back to back roadway in accordance to the subdivision ordinance. 130

Chairman Deckard asked if they met with the neighborhood in the estate area.

133 Commissioner Hagaman asked if they took out the acre lot what would the density be. 134

135 Commissioner Odom asked if the residents on the ETJ lots if they had elected to remove themselves from the ETJ. 136

137 Director of Planning and Zoning Ryan Miller stated they had not yet requested to be removed from the ETJ. 138

Commissioner Hagaman asked what makes an amenity center.

141 Director of Planning and Zoning Ryan Miller explained an amenity center could be an enclosed space with bathroom and air conditioning or there's 142 been a lot more amenity centers that have a pool, shower and restroom facilities. 143

144 Chairman Deckard advised that this item will come back before the Commission for discussion or action on January 14, 2025.

146 5. **Z2024-062 (HENRY LEE)** 147 Hold a public hearing to dis

148

149

150

151

152

153

160

166

167

168

169

170 171

172

173

174 175

176

178

179

180

181

182 183

184

185 186

187 188

189 190

191

192

193

194

195 196

197

198 199

200

Hold a public hearing to discuss and consider a request by Tzemach Moshe Kalmenson for the approval of a <u>Zoning Change</u> amending Planned Development District 50 (PD-50) [Ordinance No. 23-60] to incorporate an additional 0.2010-acre parcel of land and amend the land uses for the purpose of allowing the House of Worship land use by Specific Use Permit (SUP) within the district being a 21.467-acre tract of land situated within the S. S. McCurry Survey, Abstract No. 146 and B. F. Boydston Survey, Abstract No. 14, City of Rockwall, Rockwall County, Texas, zoned Planned Development District 50 (PD-50) for Residential-Office (RO) District land uses and Single-Family 10 (SF-10) District, situated within the North Goliad Corridor Overlay (NGC OV) District, generally located along N. Goliad Street [SH-205] north of Olive Street and south of Live Oak Street, and take any action necessary.

Senior Planner Henry Lee provided a brief summary in regards to the request. The applicant is requesting approval of a Zoning Change to incorporate the two property's behind and to add the House of Worship land use into Planned Development District 50 (PD-50).

156 157 **Tzemach Kalmenson**

158 917 N Goliad Street

159 Rockwall, TX 75087

161 Mr. Kalmenson came forward and provided additional details in regards to his request. 162

163 Chairman Deckard advised that this item will come back before the Commission for discussion or action on January 14, 2025.

165 6. Z2024-064 (ANGELICA GUEVARA)

Hold a public hearing to discuss and consider a request by Inocencio Barron on behalf of Ariel Palacios for the approval of a <u>Specific Use Permit (SUP)</u> for *Residential Infill in an Established Subdivision* on a 0.1650-acre parcel of land identified as Lot 910-A0 of Rockwall Lake Estates #2 Addition, City of Rockwall, Rockwall County, Texas, zoned Planned Development District 75 (PD-75) for Single Family 7 (SF-7) District, addressed as 178 Lynne Drive, and take any action necessary.

Director of Planning and Zoning Ryan Miller provided a brief summary in regard to the applicants request. The applicant is requesting a Residential Infill. It does meet the majority of the zoning requirements. It does have a flat front entry garage and a bit more hardie-board then what is allowed. It does conform to the density and dimensional requirements for a home in Planned Development District 75 (PD-75).

Chairman Deckard advised that this item will come back before the Commission for discussion or action on January 14, 2025.

177 7. P2024-042 (HENRY LEE)

Discuss and consider a request by Brian Cramer of CCD – Rockwall, LLC for the approval of a <u>Preliminary Plat</u> for the Southside Hills Subdivision consisting of 384 single-family residential lots on a 262.94-acre tract of land identified as Tracts 17-13, 17-14, 17-15, 17-16, & 40-8 of the W. W. Ford Survey, Abstract No. 80, City of Rockwall, Rockwall County, Texas, zoned Planned Development District 99 (PD-99) for Single-Family 10 (SF-10) and limited General Retail (GR) District land uses, located on the east side of SH-205 [S. Goliad Street] south of the intersection of SH-205 and FM-549, and take any action necessary.

Senior Planner Henry Lee provided a brief summary in regards to the applicants request. The applicant is requesting approval of a Preliminary Plat and will be going to Parks Board on January 7, 2025. Staff is working through comments with the applicant.

Chairman Deckard asked if the road they were shifting is the one by the floodplain area.

Chairman Deckard advised that this item will come back on Consent Agenda on January 14, 2025.

8. P2024-043 (HENRY LEE)

Discuss and consider a request by Brian Cramer of CCD – Rockwall, LLC for the approval of a <u>Master Plat</u> for the Southside Hills Subdivision consisting of 384 single-family residential lots on a 262.94-acre tract of land identified as Tracts 17-13, 17-14, 17-15, 17-16, & 40-8 of the W. W. Ford Survey, Abstract No. 80, City of Rockwall, Rockwall County, Texas, zoned Planned Development District 99 (PD-99) for Single-Family 10 (SF-10) and limited General Retail (GR) District land uses, located on the east side of SH-205 [S. Goliad Street] south of the intersection of SH-205 and FM-549, and take any action necessary.

Senior Planner Henry Lee provided a brief summary in regards to the applicants request. The applicant is requesting approval of a Preliminary Plat and will be going to Parks Board on January 7, 2025. Staff is working through comments with the applicant.

Chairman Deckard advised that this item will come back on Consent Agenda on January 14, 2025.

201	9. Director's Report of post City Council meeting outcomes for development cases (RYAN MILLER).
202 203	 P2024-040: Final Plat for Phase 2 of the Homestead Subdivision (APPROVED)
204	 P2024-041: Final Plat for Lot 1, Block A, NXG Services Addition (APPROVED)
205	 Z2024-053: Zoning Change (AG to SF-10) for 205 Dial Lane (1st READING; APPROVED)
206	 Z2024-054: Amendment to Planned Development District 9 (PD-9) (1st READING; APPROVED)
207	• Z2024-055: Specific Use Permit (SUP) for a <i>Detached Garage</i> at 2348 Saddlebrook Lane (1 ST READING; APPROVED)
208	• Z2024-057: Specific Use Permit (SUP) for a <i>General Retail Store</i> at 1915 Alpha Drive (1 st READING; APPROVED)
209	• Z2024-058: Specific Use Permit (SUP) for Residential Infill in an Established Subdivision at 704 S. Alamo Road (DENIED)
210	 Z2024-059: Specific Use Permit (SUP) for a Short-Term Rental at 117 Lanshire Drive (DENIED)
211	 Z2024-060: Zoning Change (AG to PD) for the Juniper Subdivision (1st READING; APPROVED)
212	
213	VI.ADJOURNMENT
214	
215	Chairman Deckard adjourned the meeting at 7:26PM
216	
217	PASSED AND APPROVED BY THE PLANNING & ZONING COMMISSION OF THE CITY OF ROCKWALL, Texas, this day of
218	, 2025.
219	
220	
221	Derek Deckard, Chairman
222	Attest:
223	
224	Melanie Zavala, Planning Coordinator
225	



CITY OF ROCKWALL

PLANNING AND ZONING COMMISION CASE MEMO

PLANNING AND ZONING DEPARTMENT 385 S. GOLIAD STREET • ROCKWALL, TX 75087 PHONE: (972) 771-7745 • EMAIL: PLANNING@ROCKWALL.COM

TO:	Planning and Zoning Commission
DATE:	January 14, 2025
APPLICANT:	Brian Cramer; CCD – Rockwall, LLC
CASE NUMBER:	P2024-042; Preliminary Plat for the Southside Hills Subdivision

SUMMARY

Consider a request by Brian Cramer of CCD – Rockwall, LLC for the approval of a <u>Preliminary Plat</u> for the Southside Hills Subdivision consisting of 384 single-family residential lots on a 262.94-acre tract of land identified as Tracts 17-13, 17-14, 17-15, 17-16, & 40-8 of the W. W. Ford Survey, Abstract No. 80, City of Rockwall, Rockwall County, Texas, zoned Planned Development District 99 (PD-99) for Single-Family 10 (SF-10) and limited General Retail (GR) District land uses, located on the east side of SH-205 [S. *Goliad Street*] south of the intersection of SH-205 and FM-549, and take any action necessary.

PLAT INFORMATION

- Purpose. The purpose of the applicant's request is to <u>Preliminary Plat</u> a 262.94-acre tract of land (*i.e. Tracts* 17-13, 17-14, 17-15, 17-16, & 40-8 of the W. W. Ford Survey, Abstract No. 80) to show the future establishment of 384 single-family residential lots, two (2) commercial lots, ten (10) open space lots, and one (1) amenity center (*i.e. Lots* 1-126, Block A; Lots 1-18, Block B; Lots 1-8, Block C; Lots 1-14, Block D; Lots 1-23, E; Lots 1-23, Block F; Lots 1-19, Block G; Lots 1-12, Block H; Lots 1-26, Block I; Lots 1-21, Block J; Lots 1-2, Block K; Lots 1-11, Block L; Lots 1-17, Block M; Lots 1-4, Block N; Lots 1-36, Block O; Lots 1-23, Block P; Lots 1-14, Block Q, Southside Hills Subdivision). The proposed <u>Preliminary Plat</u> also lays out the necessary easements (*e.g. fire lane, public access/right-of-way, utilities, and drainage*) for the future development of the residential subdivision. Staff should note that in conjunction with the submittal of this <u>Preliminary Plat</u>, the applicant has also submitted a Master Plat [Case No. P2024-043] for the Southside Hills Subdivision.
- <u>Background</u>. The subject property is a 264.51-acre tract of land that was annexed into the City on November 4, 2010 by Ordinance No. 10-27 [Case No. A2010-001]. At the time of annexation, the subject property was zoned as an Agricultural (AG) District. According to the Rockwall Central Appraisal District (RCAD), there is an existing 8,567 SF single-family home, a 1,568 SF mobile home, a 61,200 SF metal building, and various other commercial buildings currently situated on the property. On December 18, 2021, the applicant -- Brian Cramer of Corson Cramer Development -- submitted an application requesting to change the zoning [Case No. Z2021-057] of the subject property from an Agricultural (AG) District to a Planned Development District for Single-Family 10 (SF-10) and limited Commercial (C) District land uses, which was ultimately withdrawn. Following this submittal, the applicant submitted a subsequent application on May 20, 2022. This application was requesting to change the zoning [Case No. Z2022-028] of the subject property from an Agricultural (AG) District to a Planned Development District for Single-Family 10 (SF-10) and limited Commercial (C) District land uses. The applicant also withdrew this request on June 20, 2022. The applicant submitted a third and final zoning request [Case No. Z2022-039] to change the zoning on the subject property from Agricultural (AG) District for Single-Family 10 (SF-10) and limited Commercial (AG) District for Single-Family 10 (SF-10) and limited Commercial (AG) District for Single-Family 10 (SF-10) and limited a third and final zoning request [Case No. Z2022-039] to change the zoning on the subject property from Agricultural (AG) District for Single-Family 10 (SF-10) and limited Commercial (AG) District for Single-Family 10 (SF-10) and limited Commercial (AG) District for Single-Family 10 (SF-10) and limited Commercial (AG) District to a Planned Development District for Single-Family 10 (SF-10) and limited Commercial (C) District to a Planned Development Dis

TABLE 1: LOT COMPOSITION

			MAXIMUM DWELLING	
LOT TYPE	MINIMUM LOT SIZE (FT) MINIMUM LOT SIZE (SF)	UNITS (#)	DWELLING UNITS (%)
A	130' x 240'	43,560 SF	43	11.20%
В	110' x 190'	24,000 SF	26	06.77%
С	80' x 115'	11,000 SF	66	17.19%
D	80' x 110'	9,600 SF	43	11.20%
E	62' x 110'	7,200 SF	206	53.65%
	Ma	aximum Permitted Units:	384	100.00%

TABLE 2: LOT DIMENSIONAL REQUIREMENTS

Lot Type (see Concept Plan) ►	Α	В	С	D	E
Minimum Lot Width ⁽¹⁾	130'	110'	80'	80'	62'
Minimum Lot Depth	240'	190'	115'	110'	110'
Minimum Lot Area (SF)	43,560 SF	24,000 SF	11,000 SF	9,600 SF	7,200 SF
Minimum Front Yard Setback ^{(2), (5) & (6)}	40'	30'	20'	20'	20'
Minimum Side Yard Setback	15'	10'	6'	6'	6'
Minimum Side Yard Setback (Adjacent to a Street) (2) & (5)	15'	15'	15'	15'	15'
Minimum Length of Driveway Pavement (7)	20'	20'	20'	20'	20'
Maximum Height ⁽³⁾	35'	35'	35'	35'	35'
Minimum Rear Yard Setback ⁽⁴⁾	50'	50'	10'	10'	10'
Minimum Area/Dwelling Unit (SF) [Air-Conditioned Space]	3,800 SF	3,200 SF	2,500 SF	2,500 SF	2,200 SF
Maximum Lot Coverage	50%	50%	65%	65%	65%

General Notes:

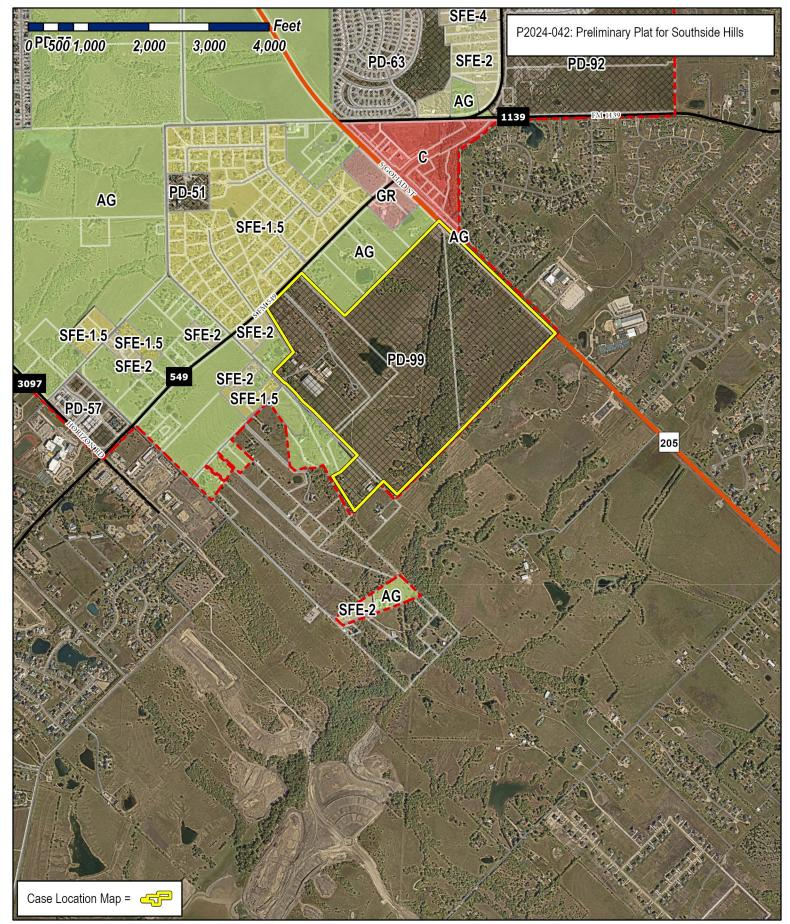
- 1: Lots fronting onto curvilinear streets, cul-de-sacs and eyebrows may have the front lot width reduced by 20% as measured at the front property line provided that the lot width will be met at the *Front Yard Building Setback*. Additionally, the lot depth on lots fronting onto curvilinear streets, cul-de-sacs and eyebrows may be reduced by up to ten (10) percent, but shall meet the minimum lot size for each lot type referenced in *Table 1*.
- ²: The location of the *Front Yard Building Setback* as measured from the front property line.
- ³: The *Maximum Height* shall be measured to the eave or top plate (whichever is greater) of the single-family home.
- ⁴: The location of the *Rear Yard Building Setback* as measured from the rear property line.
- ⁵: Sunrooms, porches, stoops, bay windows, balconies, masonry clad chimneys, eaves and similar architectural features may encroach beyond the *Front Yard Building Setback* by up to ten (10) feet for any property; however, the encroachment shall not exceed five (5) feet on *Side Yard Setbacks*. A sunroom is an enclosed room no more than 15 feet in width that has glass on at least 50% of each of the encroaching faces.
- ⁶: *J-Swing* or *Traditional Swing Garages* are permitted to encroach into the front yard building setback a maximum of five (5) feet.
- ⁷: *Type 'A', 'B', 'C' & 'D'* lots shall have a minimum of a three (3) car garage.
- Parks Board. Per the zoning ordinance for Planned Development District 99 (PD-99) [Ordinance No. 22-51], the Southside Hills Subdivision is not required to pay pro-rata equipment fees or cash-in-lieu of land fees; however, a fully amenitized 11.60-acre park must be developed and dedicated to the City of Rockwall. In addition, all improvements will need to be approved and accepted by the Parks and Recreation Board after being reviewed and recommended by the Director of Parks and Recreation. Normally the park improvements would be approved at the time of Master Plat; however, at the January 7, 2025 Parks Board meeting, the Board agreed to delay the approval of the park improvements until the PD Site Plan.
- Conformance to the Subdivision Ordinance. The surveyor has completed the majority of the technical revisions requested by staff, and this plat -- conforming to the requirements for plats as stipulated by the Chapter 38, Subdivisions, of the Municipal Code of Ordinances -- is recommended for conditional approval pending the completion of final technical modifications and submittal requirements.
- Conditional Approval. Conditional approval of this <u>Preliminary Plat</u> by the City Council shall constitute approval subject to the conditions stipulated in the Conditions of Approval section below.

CONDITIONS OF APPROVAL

If the Planning and Zoning Commission chooses to recommend approval of the <u>Preliminary Plat</u> for the Southside Hills Subdivision staff would propose the following conditions of approval:

- (1) All technical comments from the Engineering, Planning and Fire Departments shall be addressed prior to the filing of this <u>Preliminary Plat</u>; and,
- (2) Any construction resulting from the approval of this <u>Preliminary Plat</u> shall conform to the requirements set forth by the Unified Development Code (UDC), the International Building Code (IBC), the Rockwall Municipal Code of Ordinances, city adopted engineering and fire codes and with all other applicable regulatory requirements administered and/or enforced by the state and federal government.

	DEVELOPMEN City of Rockwall Planning and Zoning 385 S. Goliad Street Rockwall, Texas 75087	g Department		PLANN NOTE: CITY L SIGNE DIREC CITY E	FUSE ONLY NING & ZONING CASE NO. THE APPLICATION IS NOT CONSID INTIL THE PLANNING DIRECTOR AN D BELOW. TOR OF PLANNING: NGINEER:	ID CITY ENGINEER HAVE
		NDICATE THE TYPE OI			UEST [SELECT ONLY ONE BOX]	
 ✓ PRELIMINARY PLA □ FINAL PLAT (\$300. □ REPLAT (\$300.00 - □ AMENDING OR MIL 	00.00 + \$15.00 ACRE) ¹ IT (\$200.00 + \$15.00 ACRE) ¹ 00 + \$20.00 ACRE) ¹ + \$20.00 ACRE) ¹		D ZONI	ng Chan Ific Use Evelopi Applica Remov	ATION FEES: NGE (\$200.00 + \$15.00 ACRE) ¹ E PERMIT (\$200.00 + \$15.00 ACR MENT PLANS (\$200.00 + \$15.00 / TION FEES: AL (\$75.00) QUEST/SPECIAL EXCEPTIONS	AĆRE) 1
SITE PLAN APPLICAT		NG PLAN (\$100.00)	NOTES: 1: IN DETER PER ACRE / 2: A \$1,000	Mining The Mount. Fi 00 Fee Wi	FEE, PLEASE USE THE EXACT ACREAGE OR REQUESTS ON LESS THAN ONE ACRE, LL BE ADDED TO THE APPLICATION FE IION WITHOUT OR NOT IN COMPLIANCE	WHEN MULTIPLYING BY THE ROUND UP TO ONE (1) ACRE, E FOR ANY REQUEST THAT
PROPERTY INFOR	MATION [PLEASE PRINT]					
ADDRESS	5565 Hwy FM 549, R	ockwall, TX				
SUBDIVISION					LOT	BLOCK
GENERAL LOCATION	West of SH 205 & Sou	th of FM 549				
ZONING, SITE PLA	N AND PLATTING INFO		PRINTI			
CURRENT ZONING	PD-99		CURREN	TUSE	Ag	
PROPOSED ZONING			PROPOSE	D USE	Single Family & Cor	nmercial
ACREAGE	262.94 Ac.	LOTS [CURRENT]	0		LOTS [PROPOSED]	384 SF, 10 OS, 1 AC
SITE PLANS AND PL REGARD TO ITS APP RESULT IN THE DENI	ROVAL PROCESS, AND FAILURE	OU ACKNOWLEDGE TH. TO ADDRESS ANY OF S	AT DUE TO TH TAFF'S COMME	E PASSAG NTS BY T	GE OF <u>HB3167</u> THE CITY NO LONG HE DATE PROVIDED ON THE DEVE	2 Comm. = 397 total
OWNER/APPLICAN	T/AGENT INFORMATIC	N [PLEASE PRINT/CHE	CK THE PRIMA		ACT/ORIGINAL SIGNATURES ARE R	EQUIRED]
					CCD - RockUA	
CONTACT PERSON		C	CONTACT PER	SON	Brian Cramer	
ADDRESS			ADDF	RESS	4925 Green V.Ile	e Ave #604
CITY, STATE & ZIP			CITY, STATE		Dallas, Tx 750	987
PHONE			PH	ONE	214. 734. 5924	
E-MAIL			E-	MAIL 🟅	Beramere CCDE	UTX. COM
STATED THE INFORMATION ("I HEREBY CERTIFY THAT I AM \$ 4, 149, 10 INFORMATION CONTAINED W SUBMITTED IN CONJUNCTION	NED AUTHORITY, ON THIS DAY P ON THIS APPLICATION TO BE TRL THE OWNER FOR THE PURPOSE O TO COVER THE COST O TO COVER THE COST O TO COVER THE SIGNING TH SIGNING THE WITH THIS APPLICATION, IF SUCH F	E AND CERTIFIED THE F F THIS APPLICATION; ALL F THIS APPLICATION, HAS IS APPLICATION, I AGREE PUBLIC. THE CITY IS A PUBLIC. THE CITY IS A PEPRODUCTION IS ASSOC	OLLOWING: INFORMATION S BEEN PAID TO T THAT THE CITY VALSO AUTHORIZ INATED OR IN RES	Craw UBMITTEL HE CITY O OF ROCK ED AND F SPONSE TO		THE UNDERSIGNED, WHO
GIVEN UNDER MY HAND AND	SEAL OF OFFICE ON THIS THE _	CAY OF L	Man 1021	20 <u>24</u> .	Exp	JASON WIGHT lotary ID # 132617453 pires August_11, 2028
	0	FROCKWALL + 385 SOL	TH GOLIAD STR	EET + RO	CKWALL, TX 75087 = [P] (972) 771	-7745

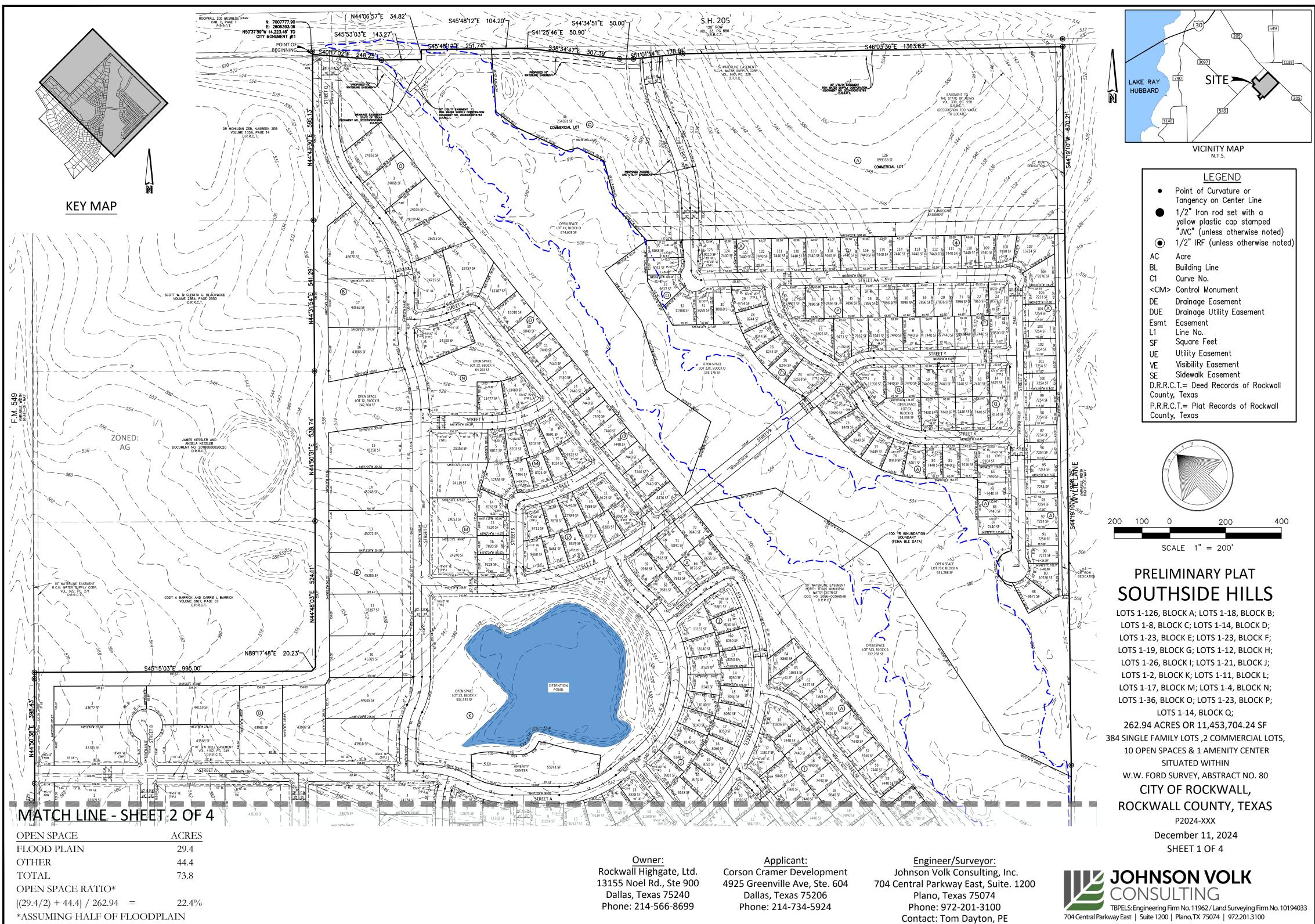




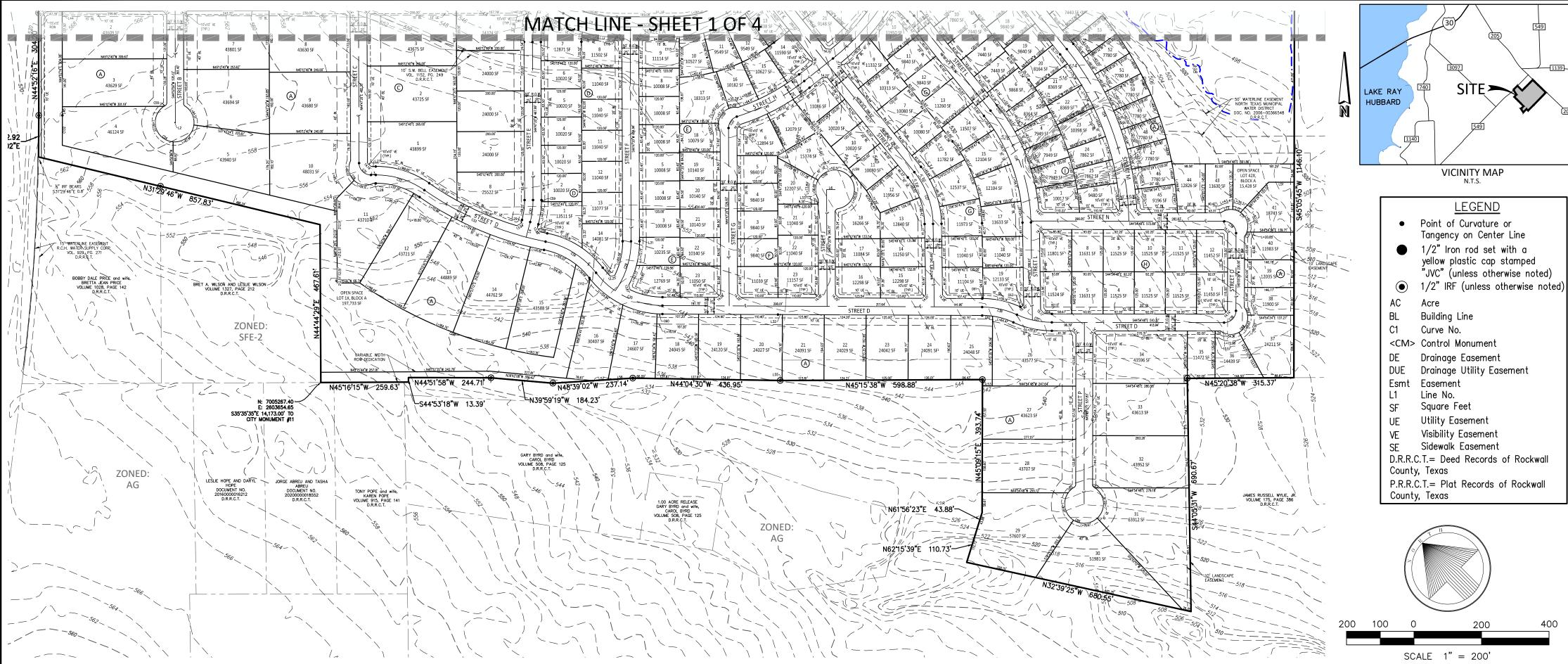
City of Rockwall Planning & Zoning Department 385 S. Goliad Street Rockwall, Texas 75087 (P): (972) 771-7745 (W): www.rockwall.com

The City of Rockwall GIS maps are continually under development and therefore subject to change without notice. While we endeavor to provide timely and accurate information, we make no guarantees. The City of Rockwall makes no warranty, express or implied, including warranties of merchantability and fitness for a particular purpose. Use of the information is the sole responsibility of the user.





Contact: Tom Dayton, PE

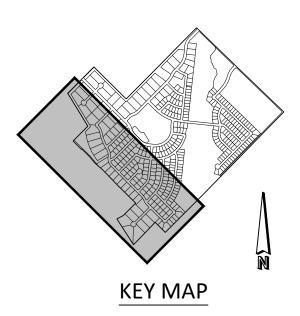


GENERAL NOTES:

- 1. OPEN SPACE LOTS SHALL BE MAINTAINED BY THE HOA. 2. THE PROPOSED SUBDIVISION WILL BE SERVED BY WATER, WASTEWATER, ROADWAY & DRAINAGE AS FOLLOWS:
- 2.1. WATER CONNECTIONS TO EXISTING WATER LINES
- ON FM 549 & SH 205
- 2.2. WASTEWATER CONSTRUCTION OF ONSITE LIFT STATION AND FORCE MAIN TO EXISTING GRAVITY WASTEWATER LINE ON FM 549
 2.3. ROADWAY CONNECTIONS TO EXISTING ROADWAYS
- FM 549 & SH 205 2.4. DRAINAGE - DRAINAGE TO LONG BRANCH CREEK

OPEN SPACE	ACRES
FLOOD PLAIN	29.4
OTHER	44.4
TOTAL	73.8
OPEN SPACE RATIO*	
[(29.4/2) + 44.4] / 262.94 =	22.4%
*ASSUMING HALF OF FLC	ODPLAIN

Owner: Applicant: Rockwall Highgate, Ltd. **Corson Cramer Development** 13155 Noel Rd., Ste 900 4925 Greenville Ave, Ste. 604 Dallas, Texas 75240 Dallas, Texas 75206 Phone: 214-566-8699 Phone: 214-734-5924



PRELIMINARY PLAT SOUTHSIDE HILLS

LOTS 1-126, BLOCK A; LOTS 1-18, BLOCK B; LOTS 1-8, BLOCK C; LOTS 1-14, BLOCK D; LOTS 1-23, BLOCK E; LOTS 1-23, BLOCK F; LOTS 1-19, BLOCK G; LOTS 1-12, BLOCK H; LOTS 1-26, BLOCK I; LOTS 1-21, BLOCK J; LOTS 1-2, BLOCK K; LOTS 1-11, BLOCK L; LOTS 1-17, BLOCK M; LOTS 1-4, BLOCK N; LOTS 1-36, BLOCK O; LOTS 1-23, BLOCK P; LOTS 1-14, BLOCK Q; 262.94 ACRES OR 11,453,704.24 SF 384 SINGLE FAMILY LOTS ,2 COMMERCIAL LOTS, **10 OPEN SPACES & 1 AMENITY CENTER** SITUATED WITHIN W.W. FORD SURVEY, ABSTRACT NO. 80 CITY OF ROCKWALL, ROCKWALL COUNTY, TEXAS P2024-XXX December 11, 2024 SHEET 2 OF 4

Engineer/Surveyor: Johnson Volk Consulting, Inc. 704 Central Parkway East, Suite. 1200 Plano, Texas 75074 Phone: 972-201-3100 Contact: Tom Dayton, PE



	Line	Table
Line	Length	Direction
L1	2.73	S45° 07' 01"E
L2	1.85	S45° 07' 01"E
L3	14.32	N45°12'40"W
L4	46.44	S59° 52' 38"W
L5	47.23	S60° 29' 40"W
L6	25.00	N45°12'40"W
L7	108.02	N83°14'53"W
L8	17.35	S14° 42' 23"E
L9	55.15	S75° 51' 12"E
L10	35.94	S17°01'57"W
L11	37.59	S39° 18' 11"W
L12	81.44	N66°01'50"W
L13	29.68	N45°12'29"W
L14	56.80	N43° 55' 12"E
L15	26.33	S86° 40' 44"W
L16	23.00	S45° 42' 01"E
L17	28.67	S6°07'12"W
L18	8.68	S6°07'12"W
L19	22.11	S44° 47' 31"W
L20	14.35	S44° 47' 31"W
L21	11.50	S44° 46' 11"W
L22	19.36	N66°01'50"W
L23	20.00	N6°10'38"E
L24	16.10	N45°16'54"W
L25	12.56	N44° 47' 31"E
L26	16.11	N45°12'40"W
L27	14.32	N45°12'40"W
L28	5.34	S45° 12' 40"E
L29	11.19	S59° 52' 38"W
L30	11.01	S59° 52' 38"W
L31	11.52	S44° 47' 20"W
L32	13.10	S44° 44' 25"E
L33	11.69	S44° 47' 20"W
L34	13.46	S44° 54' 48"E
L35	10.73	S6°06'32"W
L36	4.32	S6°06'32"W
L37	15.99	N43° 45' 48"E

	Line	Table
Line	Length	Direction
L38	21.17	S43° 55' 12"W
L39	19.18	N44° 01' 00"E
L40	11.06	S75° 51' 12"E
L41	6.19	S60° 29' 40"W
L42	6.19	S60° 29' 40"W
L43	13.30	N83° 49' 22"W
L44	137.50	N44° 52' 16"E
L45	25.58	N44° 52' 16"E
L46	30.35	S74° 55' 58"W
L47	39.81	N44° 50' 31"E
L48	11.92	S61° 10' 11"W
L49	20.22	S83° 49' 22"E
L50	10.73	N6° 06' 32"E
L51	75.75	N44° 54' 37"W
L52	15.49	N44° 05' 31"E
L53	29.24	N44° 54' 48"W
L54	19.03	S45° 09' 15"W
L55	5.43	S45° 15' 38"E
L56	73.77	S48° 39' 02"E
L57	45.30	S48° 39' 02"E
L58	6.32	N44° 47' 20"E
L59	12.86	S83° 53' 28"E
L60	17.88	N74°44'50"W
L61	25.00	S45° 42' 01"E
L62	25.00	S45° 42' 01"E
L63	12.51	S45° 59' 00"E
L64	51.74	N84° 36' 03"W
L100	54.28	S45° 16' 54"E
L101	78.16	N43° 22' 07"E
L102	32.12	S33° 54' 11"E
L103	78.23	S52° 50' 31"W

Curve Table							
Curve #	Length	Radius	Delta	Chord Length	Chord Bearing		
C1	218.75	330.00	037 * 58'48"	214.77	S25°06'36"W		
C2	290.23	430.00	038•40'19"	284.75	N25° 27' 22"E		
C3	122.29	330.00	021*13'58"	121.59	S34°10'32"W		
C4	159.18	430.00	021*12'38"	158.28	N34°09'52"E		
C5	117.39	255.00	026 ° 22'35"	116.36	N57° 57' 28"E		
C6	112.69	245.00	026°21'14"	111.70	S57° 58' 09"W		
C7	165.95	330.00	028•48'47"	164.21	N30° 48' 17"W		
C8	165.93	330.00	028•48'35"	164.19	S30° 48' 11"E		
C9	219.10	330.00	038°02'24"	215.09	S64° 13' 41"E		
C10	659.33	375.00	100 ° 44'18"	577.63	N46° 22' 58"E		
C11	146.74	400.00	021*01'08"	145.92	S06° 31' 23"W		
C12	118.11	325.00	020•49'21"	117.46	S55° 37' 09"E		
C13	44.11	35.00	072°12'28"	41.25	N29° 55' 36"W		
C14	236.38	345.00	039°15'27"	231.79	S64° 54' 37"E		
C15	23.95	250.00	005*29'20"	23.94	S42°02'51"W		
C16	48.72	35.00	079 ° 45'01"	44.88	S84° 40' 02"W		
C17	318.68	635.00	028•45'16"	315.35	S69° 50' 05"E		
C18	625.58	930.00	038 • 32'27"	613.85	S64° 33' 08"E		
C19	45.20	325.00	007*58'09"	45.17	N79° 50' 17"W		
C20	55.91	35.00	091°31'18"	50.15	N30°05'33"W		
C21	117.86	670.00	010°04'44"	117.71	S88° 17' 15"E		
C22	44.48	35.00	072*48'42"	41.55	S81°11'41"W		
C23	185.25	225.00	047 ° 10'23"	180.06	N17°28'40"W		
C24	551.69	830.00	038 ° 05'02"	541.59	N25° 09' 03"E		
C25	81.74	225.00	020 ° 48'54"	81.29	N04° 17' 55"W		
C26	358.73	540.00	038 ° 03'46"	352.17	N25° 08' 25"E		
C27	166.08	250.00	038 ° 03'46"	163.04	N25° 08' 25"E		
C28	156.70	250.00	035 ° 54'47"	154.15	N62° 44' 44"E		
C29	68.53	250.00	015°42'20"	68.31	S52 38 30"W		
C30	65.83	250.00	015 ° 05'18"	65.64	N52° 19' 59"E		
C31	54.98	35.00	090°00'00"	49.50	S00° 12' 40"E		
C32	153.32	250.00	035*08'19"	150.93	N27° 38' 30"W		
C33	393.00	945.00	023•49'39"	390.17	S21° 59' 11"E		
C34	179.69	250.00	041°10'54"	175.85	N13° 18' 33"W		
C35	226.99	250.00	052°01'19"	219.27	S18° 43' 45"E		
C36	106.12	250.00	024 ° 19'17"	105.33	N32° 34' 46"W		
C37	106.88	250.00	024 ° 29'41"	106.07	S32° 39' 58"E		
C38	54.98	35.00	089 ° 59'46"	49.50	S89° 54' 41"E		
C39	54.98	35.00	090 ° 00'14"	49.50	N00° 05' 19"E		
C40	82.89	500.00	009 ° 29'54"	82.79	S88° 34' 19"E		
C41	123.93	150.00	047 ° 20'16"	120.44	N69° 39' 08"W		
C42	242.63	500.00	027•48'13"	240.26	S30° 01' 05"W		
C43	304.35	625.00	027•54'01"	301.35	N30° 03' 59"E		
C44	54.98	35.00	090 ° 00'00"	49.50	S00° 59' 00"E		
C45	55.15	35.00	090*16'59"	49.62	N00° 50' 31"W		

GENERAL NOTES:

- 1. ALL LOT CORNERS MONUMENTED WITH A 1/2" IRON ROD WITH A YELLOW PLASTIC CAP STAMPED "JVC" UNLESS OTHERWISE NOTED.
- 2. ALL UTILITY EASEMENTS AND DRAINAGE EASEMENTS WITHIN THIS PLATTED PROPERTY ARE CREATED BY THIS PLAT, UNLESS OTHERWISE NOTED.
- 3. BASIS OF BEARING AND COORDINATES SHOWN HEREON REFER TO "TEXAS STATE PLANE COORDINATE SYSTEM, NORTH CENTRAL ZONE (4202), NORTH AMERICAN DATUM OF 1983 ON GRID COORDINATE VALUES.
- 4. LOCATION OF 1% ANNUAL FLOOD CHANCE ESTIMATED FROM FEMA FIRM PANELS 48397C0045L & & 483970110L DATED SEPTEMBER 26, 2008.
- 5. LOTS ADJACENT TO FLOODPLAIN SHALL HAVE A MINIMUM FINISHED FLOOR ELEVATION 2' ABOVE THE 100-YR WSEL.
- 6. DRAINAGE EASEMENTS SHALL BE MAINTAINED BY THE HOA.
- 7. OPEN SPACE LOTS SHALL BE MAINTAINED BY THE HOA.

Owner: Rockwall Highgate, Ltd. 13155 Noel Rd., Ste 900 Dallas, Texas 75240 Phone: 214-566-8699

	Curve Table						
Curve #	Length	Radius	Delta	Chord Length	Chord Bearing		
C46	358.57	325.00	063 ° 12'51"	340.66	S13° 34' 02"W		
C47	213.84	350.00	035*00'20"	210.53	NOO° 32' 13"W		
C48	274.67	250.00	062•56'57"	261.06	S14° 30' 32"E		
C49	227.42	625.00	020*50'55"	226.17	S72* 49' 25"E		
C50	8.87	360.00	001•24'41"	8.87	S24 15' 54"W		
C51	6.73	460.00	000°50'18"	6.73	N23° 58' 42"E		
C52	1.97	225.00	000•30'06"	1.97	N45°01'14"E		
C54	142.23	57.50	141°43'20"	108.64	S30° 43' 58"W		
C55	3.89	57.50	003*52'18"	3.88	N76°28'13"W		
C56	60.53	50.00	069•22'05"	56.90	S33° 39' 41"W		
C57	20.73	225.00	005°16'42"	20.72	N12° 42' 42"W		
C58	22.36	920.00	001 ° 23'33"	22.36	S33° 12' 14"E		
C59	5.03	275.00	001°02'50"	5.03	N45°18'45"E		
C60	15.83	275.00	003 ° 17'54"	15.83	S43° 05' 28"E		
C61	2.60	275.00	000•32'28"	2.60	N44°28'11"W		
C62	31.10	225.00	007*55'09"	31.07	N40°46'50"W		
C63	0.75	225.00	000°11'30"	0.75	S20° 30' 52"E		
C64	23.30	225.00	005•55'57"	23.29	S41° 56' 50"E		
C65	23.92	57.50	023•49'49"	23.74	N88° 03' 41"W		
C66	76.67	57.50	076*23'40"	71.11	S49° 45' 59"E		
C67	2.31	57.50	002°18'08"	2.31	N12° 31' 46"W		
C68	60.63	50.00	069*28'27"	56.98	N71° 36' 56"E		
C69	22.12	50.00	025°20'43"	21.94	N24° 12' 21"E		
C70	12.09	50.00	013°51'11"	12.06	N71° 43' 17"E		
C71	65.77	50.00	075°21'56"	61.13	N27°06'43"E		
C72	24.43	50.00	027•59'43"	24.19	N24° 34' 06"W		
C73	34.82	50.00	039 ° 54'17"	34.12	N58° 31' 06"W		
C74	34.86	805.00	002*28'52"	34.86	N07°20'58"E		
C75	12.08	695.00	000•59'46"	12.08	N47° 23' 13"E		
C76	64.64	50.00	074•04'07"	60.23	N01° 52' 06"E		
C77	17.52	350.00	002•52'04"	17.52	N82° 23' 20"W		
C78	14.45	370.00	002°14'17"	14.45	S02° 52' 02"E		
C79	14.69	955.00	000•52'52"	14.69	S83° 22' 56"E		
C80	0.48	954.99	000°01'44"	0.48	S79° 12' 09"E		
C81	25.63	200.00	007•20'30"	25.61	N82° 51' 31"W		
C82	23.58	275.00	004•54'49"	23.58	S42°20'07"W		
C83	18.79	225.00	004•47'09"	18.79	S42° 23' 57"W		
C84	40.67	50.00	046 ° 36'21"	39.56	S44° 32' 19"W		
C85	25.77	50.00	029 ° 31'57"	25.49	N46° 38' 41"W		
C86	44.29	50.00	050°44'52"	42.85	N86° 47' 05"W		
C87	60.07	50.00	068 ° 50'12"	56.52	N55°10'07"W		
C88	38.76	300.00	007 ° 24'07"	38.73	S40°18'56"W		
C89	23.45	300.00	004•28'44"	23.45	N38° 51' 15"E		
C90	15.30	300.00	002•55'23"	15.30	N42° 33' 18"E		
C91	38.76	300.00	007 ° 24'07"	38.73	N47° 43' 03"E		

		C	Curve Tat	ole	
Curve #	Length	Radius	Delta	Chord Length	Chord Bearing
C92	38.76	300.00	007°24'07"	38.73	S47° 43' 03"W
C93	23.77	50.00	027 ° 14'08"	23.54	S70° 20' 36"W
C94	32.13	50.00	036*49'16"	31.58	S68° 58' 57"E
C95	47.85	50.00	054 ° 49'35"	46.04	S29° 18' 45"W
C96	42.93	375.00	006 ° 33'34"	42.91	N14° 45' 36"W
C97	18.99	375.00	002 ° 54'03"	18.98	N10° 01' 48"W
C98	17.69	175.00	005°47'25"	17.68	N48° 52' 43"W
C99	12.43	275.00	002°35'24"	12.43	S15° 40' 15"W
C100	13.84	225.00	003•31'23"	13.83	S44° 13' 19"E
C101	0.77	275.00	000 ° 09'40"	0.77	S45° 54' 10"E
C102	18.63	57.00	018•43'25"	18.54	N23° 37' 16"E
C103	167.00	57.00	167 ° 52'14"	113.36	S40° 02' 49"W
C104	19.90	250.00	004°33'36"	19.89	N03° 49' 44"E
C105	31.55	565.00	003 ° 11'57"	31.54	N07° 42' 30"E
C106	112.51	57.50	112*06'20"	95.40	N49° 56' 38"W
C107	23.49	50.00	026 ° 54'50"	23.27	S34° 41' 22"W
C108	57.20	50.00	065 ° 33'03"	54.13	S80° 55' 18"W
C109	23.87	50.00	027 ° 21'04"	23.64	N52° 37' 38"W
C110	34.40	225.00	008 ° 45'36"	34.37	S02° 54' 06"W
C111	99.60	225.00	025 ° 21'43"	98.79	S32° 03' 33"E
C112	3.59	275.00	000°44'55"	3.59	S06° 54' 26"W
C113	15.06	360.00	002 ° 23'50"	15.06	S46° 24' 24"E
C114	14.48	360.00	002°18'19"	14.48	S82°05'43"E
C115	103.33	360.00	016 ° 26'46"	102.98	S36° 59' 05"E
C116	28.52	50.00	032°40'34"	28.13	N53°12'07"W
C117	44.29	50.00	050°44'52"	42.85	N11° 29' 24"W
C118	11.84	205.00	003 ° 18'30"	11.84	N16° 23' 08"W
C119	61.81	205.00	017 ° 16'32"	61.58	N08° 19' 41"E
C120	17.85	395.00	002•35'24"	17.85	S15° 40' 15"W
C121	0.77	395.00	000°06'44"	0.77	S45° 55' 38"E
C122	82.00	200.00	023°29'29"	81.43	S66°08'25"E
C123	123.57	246.72	028°41'46"	122.28	S47° 20' 32"E
C124	57.71	223.87	014°46'10"	57.55	S40° 22' 44"E
C125	20.71	70.06	016•56'02"	20.63	S56° 13' 50"E
C126	63.17	70.06	051 ° 39'43"	61.05	N89°28'17"E
C127	196.40	1663.78	006°45'49"	196.29	S32°05'51"E
C128	19.31	480.00	002°18'19"	19.31	S82°05'43"E
C129	14.89	480.00	001•46'39"	14.89	S80° 03' 15"E
C130	28.85	105.00	015 ° 44'35"	28.76	S52° 39' 37"W
C131	164.29	1280.00	007 ° 21'14"	164.17	S27° 47' 25"E
C132	88.69	5866.43	000 ° 51'59"	88.69	N45°06'38"E

PRELIMINARY PLAT SOUTHSIDE HILLS

LOTS 1-126, BLOCK A; LOTS 1-18, BLOCK B; LOTS 1-8, BLOCK C; LOTS 1-14, BLOCK D; LOTS 1-23, BLOCK E; LOTS 1-23, BLOCK F; LOTS 1-19, BLOCK G; LOTS 1-12, BLOCK H; LOTS 1-26, BLOCK I; LOTS 1-21, BLOCK J; LOTS 1-2, BLOCK K; LOTS 1-11, BLOCK L; LOTS 1-17, BLOCK M; LOTS 1-4, BLOCK N; LOTS 1-36, BLOCK O; LOTS 1-23, BLOCK P; LOTS 1-14, BLOCK Q; 262.94 ACRES OR 11,453,704.24 SF 384 SINGLE FAMILY LOTS ,2 COMMERCIAL LOTS, 10 OPEN SPACES & 1 AMENITY CENTER

SITUATED WITHIN W.W. FORD SURVEY, ABSTRACT NO. 80

CITY OF ROCKWALL,

ROCKWALL COUNTY, TEXAS P2024-XXX

> December 11, 2024 SHEET 3 OF 4

JOHNSON VOLK CONSULTING TBPELS: Engineering Firm No. 11962 / Land Surveying Firm No. 10194033 704 Central Parkway East | Suite 1200 | Plano, TX 75074 | 972.201.3100

Applicant: Corson Cramer Development 4925 Greenville Ave, Ste. 604 Dallas, Texas 75206 Phone: 214-734-5924

Engineer/Surveyor: Johnson Volk Consulting, Inc. 704 Central Parkway East, Suite. 1200 Plano, Texas 75074 Phone: 972-201-3100 Contact: Tom Dayton, PE

LEGAL DESCRIPTION: 262.94 ACRES

BEING a tract of land situated in the W.W. FORD SURVEY, ABSTRACT NO. 80, Town of Rockwall, Rockwall County, Texas and being all of those tracts of land described as Tract 1 and Tract 2 in Deed to Rockwall Highgate, Ltd., as recorded in Volume 5015, Page 251, Deed Records, Rockwall County, Texas and being all of that tract of land described in Deed to Rockwall Highgate, Ltd., as recorded in Volume 5572, Page 219, Deed Records, Rockwall County, Texas and being more particularly described as follows:

BEGINNING at a 1/2 inch iron rod with a yellow plastic cap stamped "JVC" set in the southwest line of State Highway No. 205, a variable width right of way, in the common northwest line of said Tract 2 and southeast line of that tract of land described in Deed to Dr. Mohiudin Zeb, Nasreen Zeb, as recorded in Volume 1059, Page 14, Deed Records, Rockwall, County, Texas;

THENCE Southeasterly, with said southwest line, the following nine (9) courses and distances:

South 40 degrees 17 minutes 02 seconds East, a distance of 248.25 feet to a 5/8 inch iron rod with a pink plastic cap stamped "TXDOT SURVEY MARKER RIGHT OF WAY" found for corner;

South 45 degrees 53 minutes 03 seconds East, a distance of 143.27 feet to a 1/2 inch iron rod with a yellow plastic cap stamped "JVC" set for corner:

North 44 degrees 06 minutes 57 seconds East, a distance of 34.82 feet to a 1/2 inch iron rod with a yellow plastic cap stamped "JVC" set for corner:

South 45 dearees 48 minutes 12 seconds East, a distance of 355.93 feet to a 1/2 inch iron rod with a yellow plastic cap stamped "JVC" set for corner;

South 41 degrees 25 minutes 46 seconds East, a distance of 50.90 feet to a 5/8 inch iron rod with a pink plastic cap stamped "TXDOT SURVEY MARKER RIGHT OF WAY" found for corner:

South 38 degrees 34 minutes 47 seconds East, a distance of 307.39 feet to a 5/8 inch iron rod with a pink plastic cap stamped "TXDOT SURVEY MARKER RIGHT OF WAY" found for corner:

South 44 degrees 34 minutes 51 seconds East, a distance of 50.00 feet to a 5/8 inch iron rod with a pink plastic cap stamped "TXDOT SURVEY MARKER RIGHT OF WAY" found for corner:

South 51 degrees 01 minutes 14 seconds East, a distance of 178.01 feet to a 5/8 inch iron rod with a pink plastic cap stamped "TXDOT SURVEY MARKER RIGHT OF WAY" found for corner:

South 46 degrees 03 minutes 36 seconds East, a distance of 1,363.83 feet to a mag nail with washer stamped 'DOUCET & ASSOCIATES" found for corner in the common northwest line of that tract of land described in Deed to Joseph Edward Baumann, as recorded in Document No. 2010-436143, Deed Records, Rockwall County, Texas and southeast line of said Tract 2:

THENCE South 44 degrees 19 minutes 10 seconds West, leaving said southwest line of State Highway No. 205 and with the southeast line of said Tract 2, a distance of 2,578.96 feet to a 1/2 inch iron rod found in the northwest line of that tract of land described in Deed to Paul Davis Jr., as recorded in Document No. 1983-41393, Deed Records, Rockwall County, Texas;

THENCE South 45 degrees 05 minutes 45 seconds West, a distance of 1,146.10 feet to a 1/2 inch iron rod with a yellow plastic cap stamped "JVC" set for the most southerly southeast corner of the above mentioned Tract 1;

THENCE North 45 degrees 20 minutes 38 seconds West, with the southwest line of said Tract 1, a distance of 315.37 feet to a 1/2 inch iron rod with a yellow plastic cap found for the east corner of said Rockwall Highgate, Ltd. tract recorded in Volume 5572, Page 219;

THENCE South 44 degrees 05 minutes 31 seconds West, leaving said southwest line, a distance of 690.67 feet to a 1/2 inch iron rod with a yellow plastic cap stamped "JVC" set for the south corner of said Rockwall Highagte. Ltd. tract recorded in Volume 5572, Page 219;

THENCE North 32 degrees 39 minutes 25 seconds West, a distance of 6680.55 feet to a 1/2 inch iron rod with a yellow plastic cap stamped "JVC" set for the west corner of said Rockwall Highgate, Ltd. tract recorded in Volume 5572, Page 219;

THENCE North 62 degrees 15 minutes 39 seconds East, a distance of 110.73 feet to a 1/2 inch iron rod with a yellow plastic cap stamped "JVC" set for an interior ell corner of said Rockwall Highgate, Ltd. tract recorded in Volume 5572, Page 219;

THENCE North 61 degrees 56 minutes 23 seconds East, a distance of 43.88 feet to a 1/2 inch iron rod with a yellow plastic cap stamped "JVC" set for an interior ell corner of said Rockwall Highgate, Ltd. tract recorded in Volume 5572, Page 219;

THENCE North 45 degrees 09 minutes 15 seconds East, a distance of 393.74 feet to a 1/2 inch iron rod with a yellow plastic cap found in the southwest line of the above mentioned Tract 1:

THENCE North 45 degrees 15 minutes 38 seconds West, a distance of 598.88 feet to a 1/2 inch iron rod with a vellow plastic cap stamped 'RSCI RPLS 5034" found for corner at the beginning of a Boundary Line Agreement, as recorded in Volume 4715, Page 230 (Document No. 2006-00361312), Deed Records, Rockwall County, Texas;

THENCE Northwesterly, with said Boundary Line Agreement, the following six (6) courses and distances:

North 44 degrees 04 minutes 30 seconds West, a distance of 436.95 feet to a 1/2 inch iron rod with a yellow plastic cap found for corner:

North 48 degrees 39 minutes 02 seconds West, a distance of 237.14 feet to a 1/2 inch iron rod with a yellow plastic cap found for corner;

North 39 degrees 59 minutes 19 seconds West, a distance of 184.23 feet to a 1/2 inch iron rod with a yellow plastic cap stamped "RSCI RPLS 5034" found for corner;

North 44 degrees 51 minutes 58 seconds West, a distance of 244.71 feet to a 1/2 inch iron rod with a yellow plastic cap stamped "JVC" set for corner;

South 44 degrees 53 minutes 18 seconds West, a distance of 13.39 feet to a 1/2 inch iron rod with a yellow plastic cap stamped "JVC" set for corner in the west line of said Tract 1;

THENCE Northwesterly, with said west line, the following three (3) courses and distances:

North 45 degrees 16 minutes 15 seconds West, a distance of 259.63 feet to a 1/2 inch iron rod with a yellow plastic cap stamped "JVC" set for corner the common south corner of that tract of land described in Deed to Bret A. Wilson and Leslie Wilson, as recorded in Volume 1327, Page 212, Deed Records, Rockwall, County, Texas and an exterior ell corner of said Tract 1:

North 44 degrees 44 minutes 29 seconds East, a distance of 467.61 feet to a 1/2 inch iron rod with a yellow plastic cap stamped "JVC" set for the common east corner of said Bret A. Wilson and Leslie Wilson tract and an interior ell corner of said Tract 1:

North 31 degrees 29 minutes 46 seconds West, passing at a distance of 486.24 feet a 1/2 inch iron rod found for the common north corner of said Bret A. Wilson and Leslie Wilson tract and east corner of that tract of land described in Deed to Bobby Dale Price and wife, Bretta Jean Price, as recorded in Volume 1028, Page 142, Deed Records, Rockwall County, Texas, and continuing in all for a total distance of 857.83 feet to a point in the southeast line of Farm to Market Road No. 548, a variable width right-of-way, from which point a 1/2 inch iron rod found bears South 31 degrees 29 minutes 46 seconds East, 0.80 feet, said point being at the beginning of a non-tangent curve to the left having a central angle of 01 degrees 12 minutes 54 seconds, a radius of 5,796.43 feet and a chord bearing and distance of North 45 degrees 17 minutes 02 seconds East, 122.92 feet;

THENCE Northeasterly, with said southeast line, the following three (3) courses and distances:

corner

North 44 degrees 52 minutes 16 seconds East, a distance of 304.20 feet to an "X" found in concrete for the common north corner of said Tract 1 and most westerly northwest corner of said Tract 2;

North 44 degrees 50 minutes 38 seconds East, passing at a distance of 375.47 feet a concrete pedestal monument found, and continuing in all for a total distance of 398.43 feet to a 1/2 inch iron rod found for the common west corner of that tract of land described in Deed to Cody A. Barrick and Carrie L. Barrick, as recorded in Volume 6167, Page 67, Deed Records, Rockwall County, Texas and most northerly northwest corner of said Trat 2;

THENCE South 45 degrees 15 minutes 03 seconds East, leaving said southeast line, a distance of 995.00 feet to a 1/2 inch iron rod with a yellow plastic cap stamped "JVC" set for a common south corner of said Cody A. Barrick and Carrie L. Barrick tract and an interior ell corner of said Tract 2:

THENCE North 89 degrees 17 minutes 48 seconds East, a distance of 20.25 feet to a 1/2 inch iron rod with a yellow plastic cap stamped "JVC" set for a common south corner of said Cody A. Barrick and Carrie L. Barrick tract and an interior ell corner of said Tract 2:

THENCE North 44 dearees 48 minutes 03 seconds East, a distance of 524.11 feet to a 1/2 inch iron rod found for the common east corner of said Cody A. Barrick and Carrie L. Barrick tract and south corner of that tract of land described in Deed to James Kessler and Angela Kessler, as recorded in Document No. 20180000020020, Deed Records, Rockwall County, Texas:

THENCE North 44 degrees 50 minutes 31 seconds East, a distance of 538.74 feet to a 1/2 inch iron rod found for the east corner of said James Kessler and Angela Kessler tract;

THENCE North 44 degrees 31 minutes 54 seconds East, a distance of 541.29 feet to a 1/2 inch iron rod found for the south corner of the above mentioned Dr. Mohiudin Zeb, Nasreen Zeb tract;

THENCE North 44 degrees 43 minutes 30 seconds East, a distance of 595.13 feet to the POINT OF BEGINNING and containing 262.941 acres of land, more or less.

> Owner: Rockwall Highgate, Ltd. 13155 Noel Rd., Ste 900 Dallas, Texas 75240 Phone: 214-566-8699

Northeasterly, with said curve to the left, an arc distance of 122.93 feet to a concrete pedestal monument found for

PRELIMINARY PLAT SOUTHSIDE HILLS

LOTS 1-126, BLOCK A; LOTS 1-18, BLOCK B; LOTS 1-8, BLOCK C; LOTS 1-14, BLOCK D; LOTS 1-23, BLOCK E; LOTS 1-23, BLOCK F; LOTS 1-19, BLOCK G; LOTS 1-12, BLOCK H; LOTS 1-26, BLOCK I; LOTS 1-21, BLOCK J; LOTS 1-2. BLOCK K: LOTS 1-11. BLOCK L: LOTS 1-17, BLOCK M; LOTS 1-4, BLOCK N; LOTS 1-36, BLOCK O; LOTS 1-23, BLOCK P; LOTS 1-14, BLOCK Q; 262.94 ACRES OR 11,453,704.24 SF

384 SINGLE FAMILY LOTS, 2 COMMERCIAL LOTS, **10 OPEN SPACES & 1 AMENITY CENTER** SITUATED WITHIN W.W. FORD SURVEY, ABSTRACT NO. 80

CITY OF ROCKWALL,

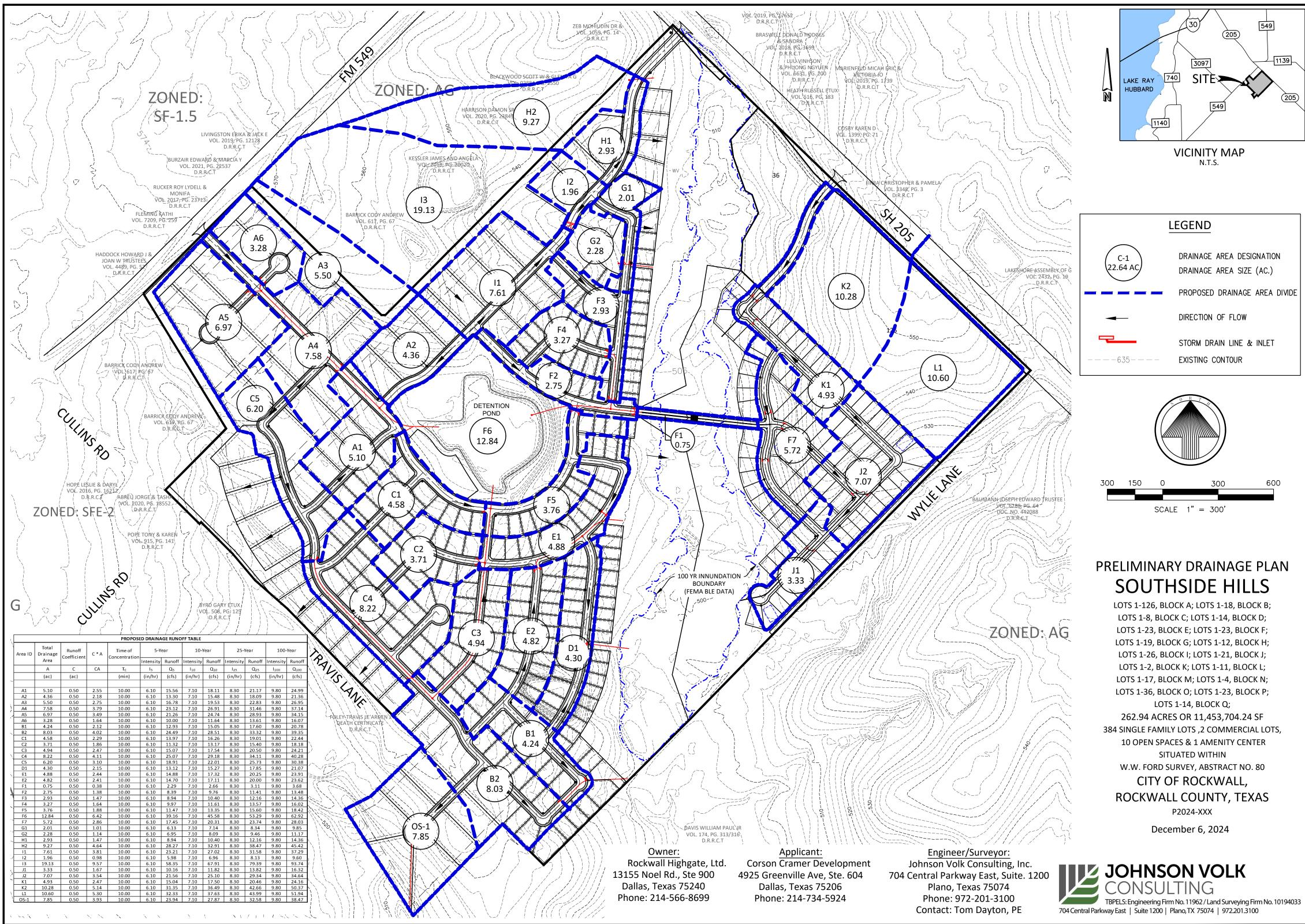
ROCKWALL COUNTY, TEXAS P2024-XXX December 11, 2024

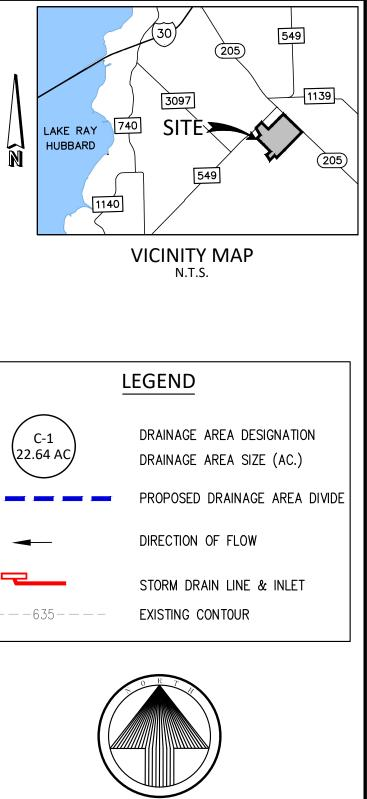
SHEET 4 OF 4

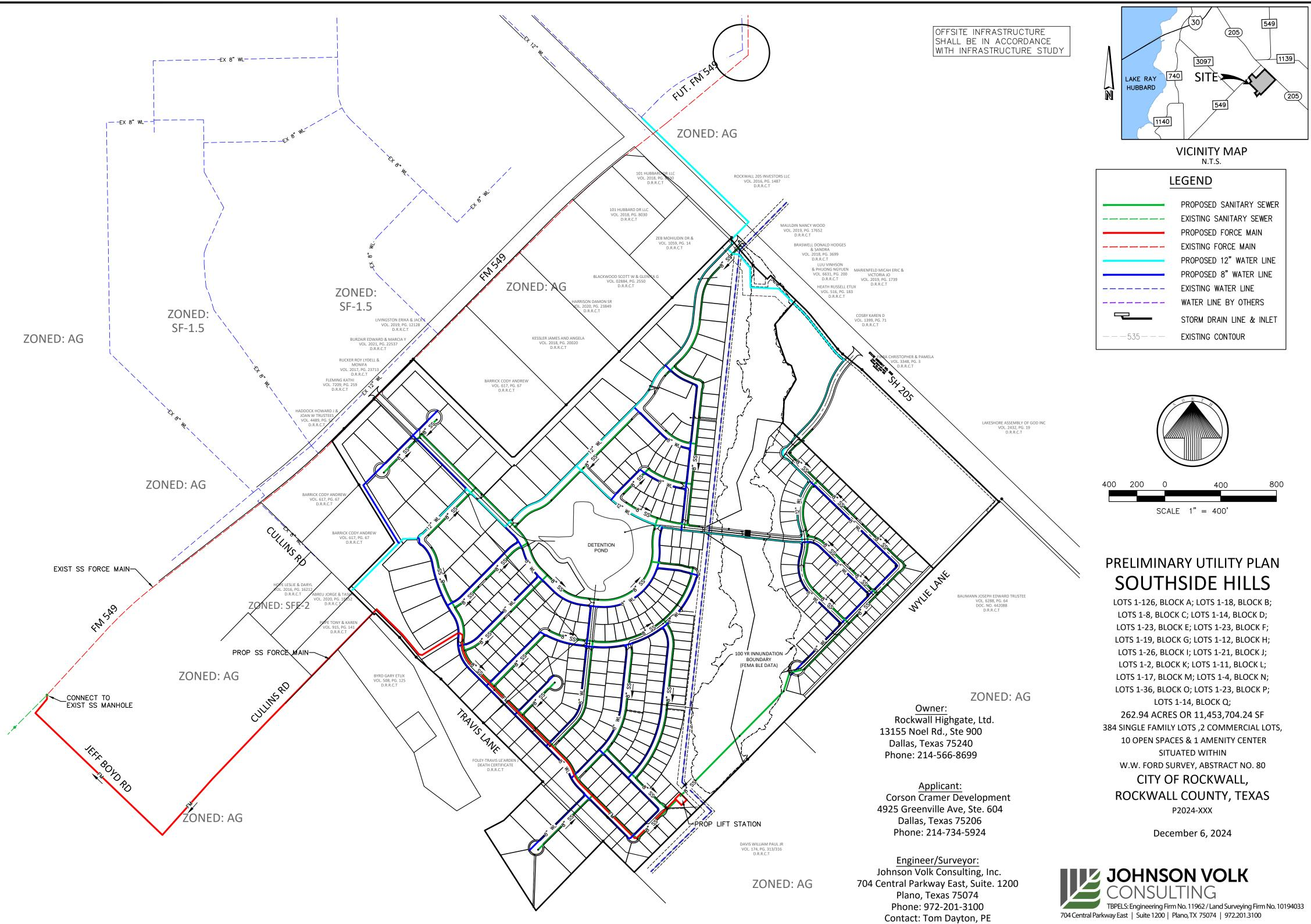
💆 JOHNSON VOLK TBPELS: Engineering Firm No. 11962 / Land Surveying Firm No. 10194033 704 Central Parkway East | Suite 1200 | Plano, TX 75074 | 972.201.3100

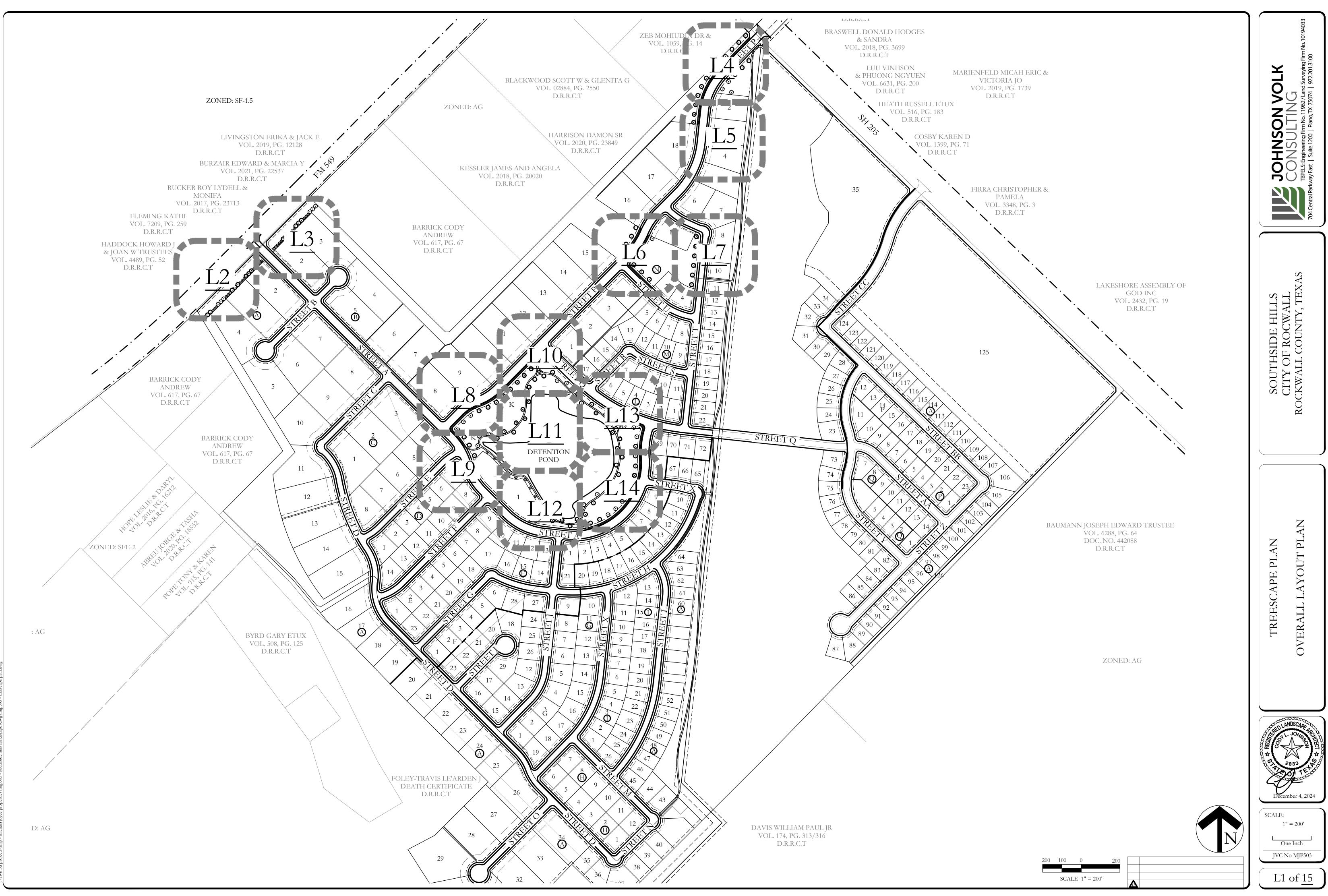
Applicant: Corson Cramer Development 4925 Greenville Ave, Ste. 604 Dallas, Texas 75206 Phone: 214-734-5924

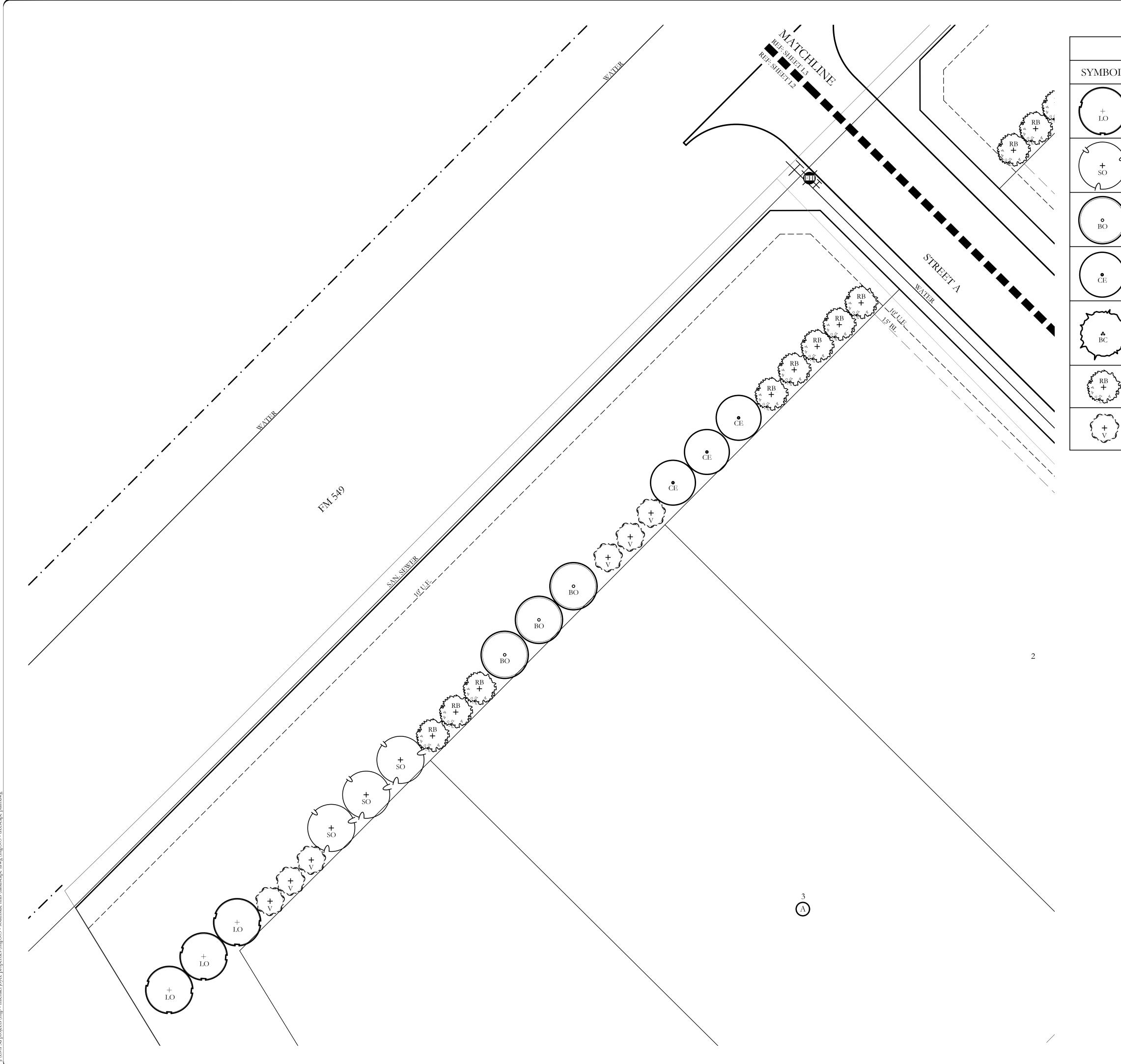
Engineer/Surveyor: Johnson Volk Consulting, Inc. 704 Central Parkway East, Suite. 1200 Plano, Texas 75074 Phone: 972-201-3100 Contact: Tom Dayton, PE








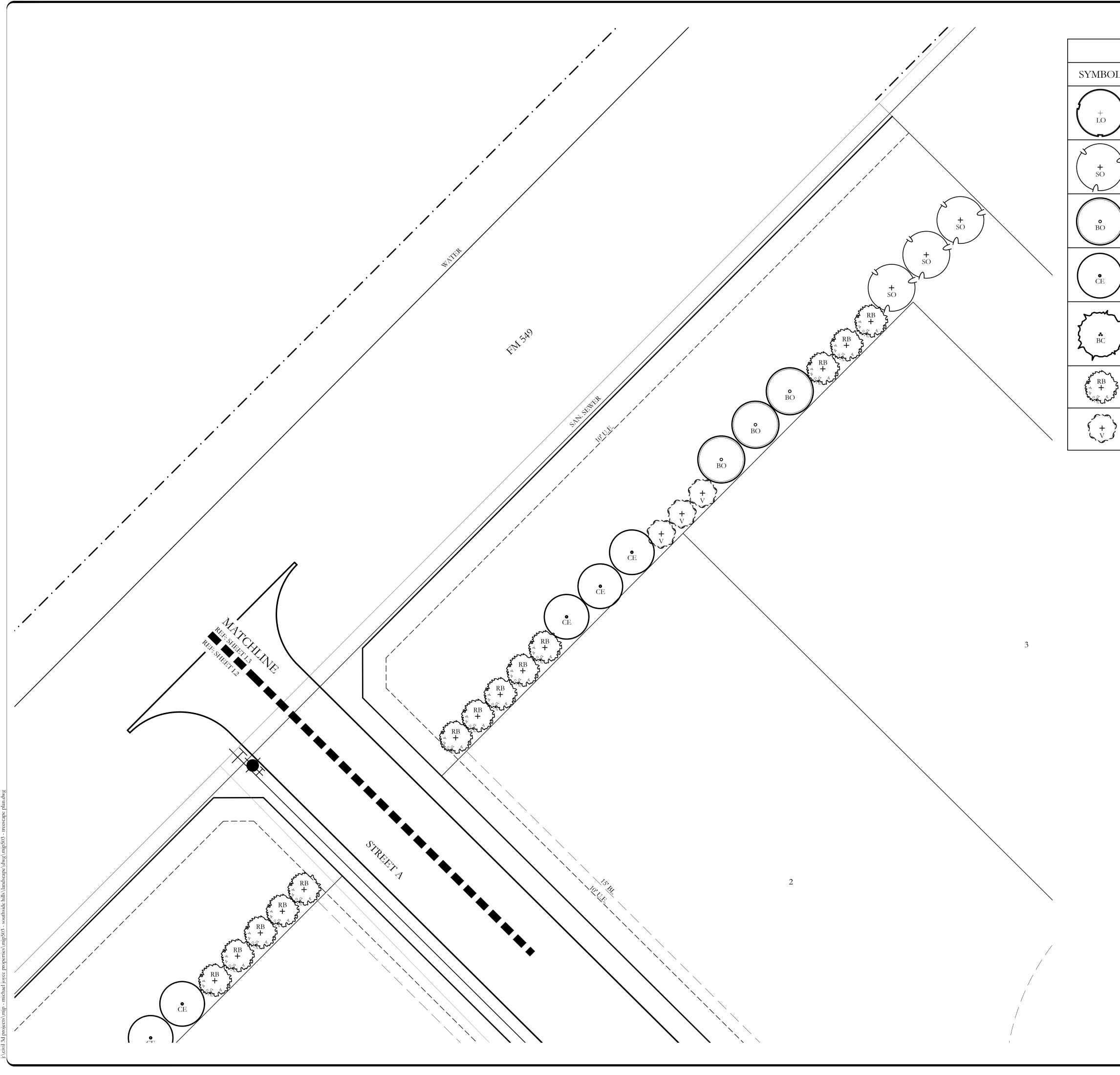





	PLANT LEGEND								
)L	KEY	COMMON NAME	SCIENTIFIC NAME	SIZE	SPACING				
)	LO	LIVE OAK	QUERCUS VIRGINIANA	4" CALIPER	AS SHOWN				
Z	SO	SHUMARD OAK	QUERCUS SHUMARDII	4" CALIPER	AS SHOWN				
	ВО	BUR OAK	QUERCUS MACROCARPA	4" CALIPER	AS SHOWN				
)	CE	CEDAR ELM	ULMUS CRASSIFOLIA	4" CALIPER	AS SHOWN				
	BC	BALD CYPRESS	TAXODIUM DISTICHUM	4" CALIPER	AS SHOWN				
	RB	TEXAS REDBUD	CERCIS CANADENSIS VAR. TEXENSIS	2" CALIPER	AS SHOWN				
	V	CHASTE TREE	VITEX ANGUS-CASTUS	2" CALIPER	AS SHOWN				



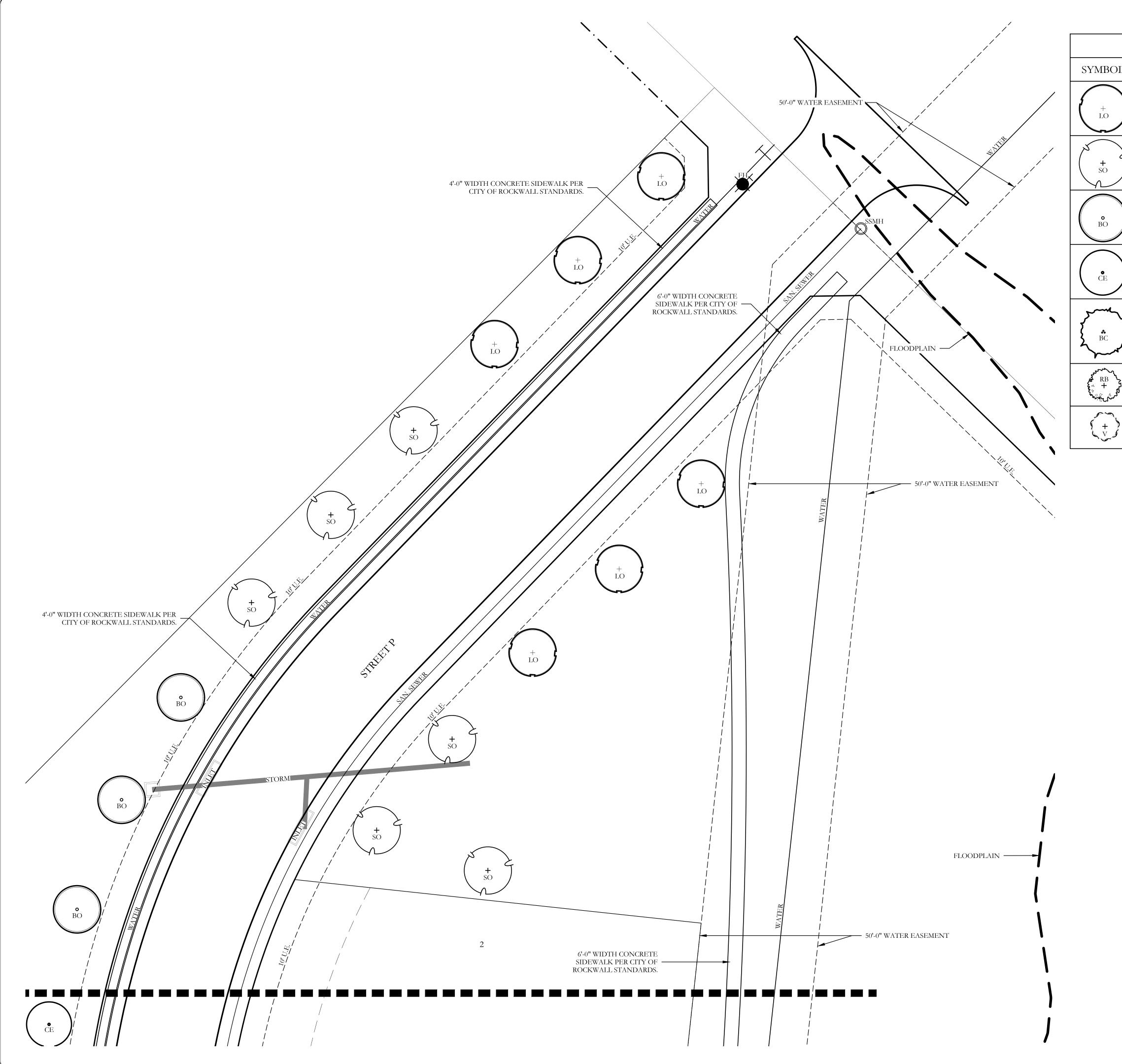
20	10	0	2
	SCAL	E 1" = 20'	



		PLAN	T LEGEND		
)L	KEY	COMMON NAME	SCIENTIFIC NAME	SIZE	SPACING
)	LO	LIVE OAK	QUERCUS VIRGINIANA	4" CALIPER	AS SHOWN
Z	SO	SHUMARD OAK	QUERCUS SHUMARDII	4" CALIPER	AS SHOWN
	ВО	BUR OAK	QUERCUS MACROCARPA	4" CALIPER	AS SHOWN
)	CE	CEDAR ELM	ULMUS CRASSIFOLIA	4" CALIPER	AS SHOWN
	BC	BALD CYPRESS	TAXODIUM DISTICHUM	4" CALIPER	AS SHOWN
	RB	TEXAS REDBUD	CERCIS CANADENSIS VAR. TEXENSIS	2" CALIPER	AS SHOWN
	V	CHASTE TREE	VITEX ANGUS-CASTUS	2" CALIPER	AS SHOWN




20	10	0	2
	SCAL	E 1" = 20'	

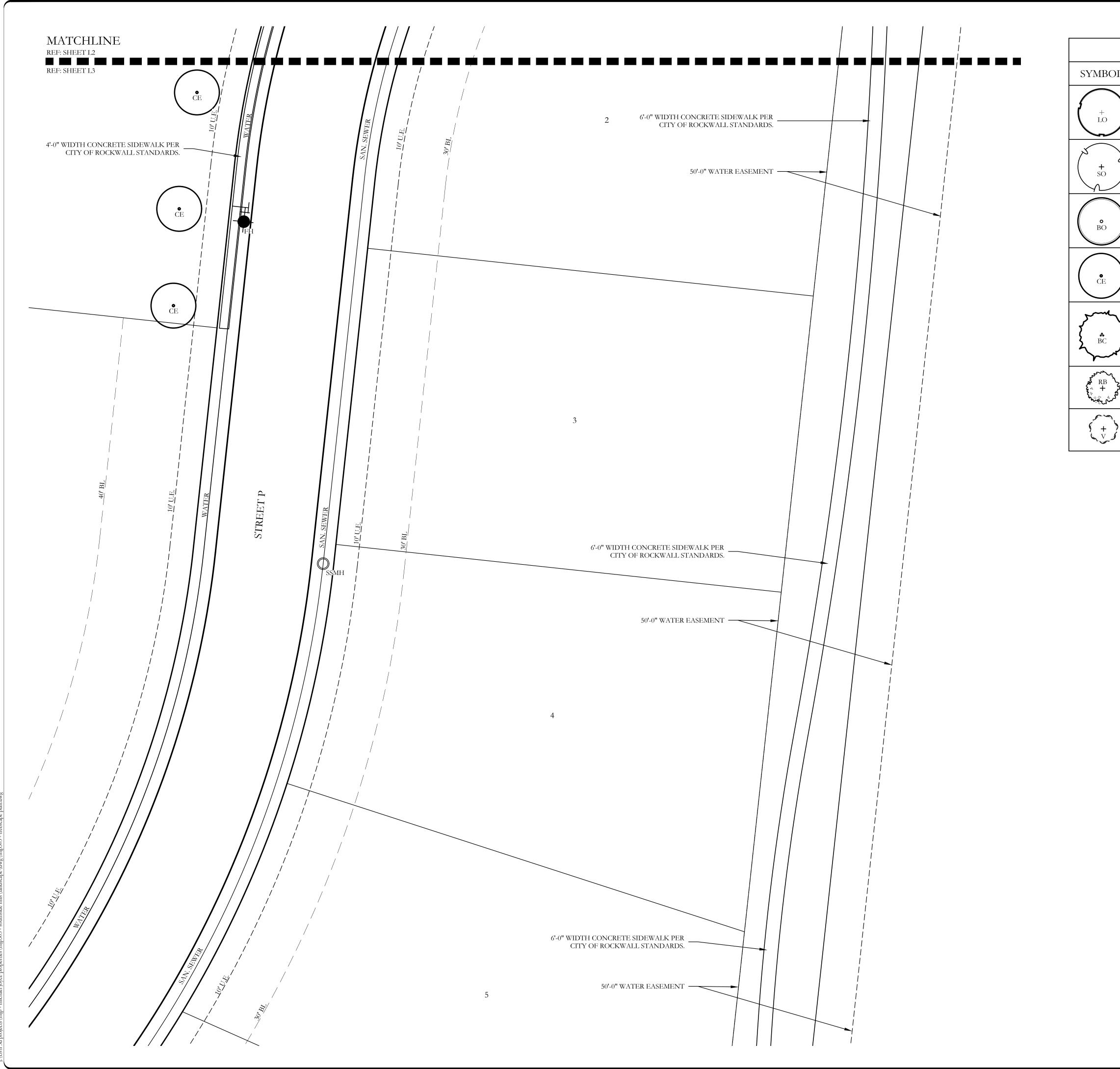


il 3d projects\mjp - michael joyce properties\mjp503 - southside hills\landscape\dwg\mjp503 - treescape plan.dwg


		PLAN	T LEGEND		
)L	KEY	COMMON NAME	SCIENTIFIC NAME	SIZE	SPACING
)	LO	LIVE OAK	QUERCUS VIRGINIANA	4" CALIPER	AS SHOWN
Z	SO	SHUMARD OAK	QUERCUS SHUMARDII	4" CALIPER	AS SHOWN
	ВО	BUR OAK	QUERCUS MACROCARPA	4" CALIPER	AS SHOWN
)	CE	CEDAR ELM	ULMUS CRASSIFOLIA	4" CALIPER	AS SHOWN
	BC	BALD CYPRESS	TAXODIUM DISTICHUM	4" CALIPER	AS SHOWN
	RB	TEXAS REDBUD	CERCIS CANADENSIS VAR. TEXENSIS	2" CALIPER	AS SHOWN
	V	CHASTE TREE	VITEX ANGUS-CASTUS	2" CALIPER	AS SHOWN



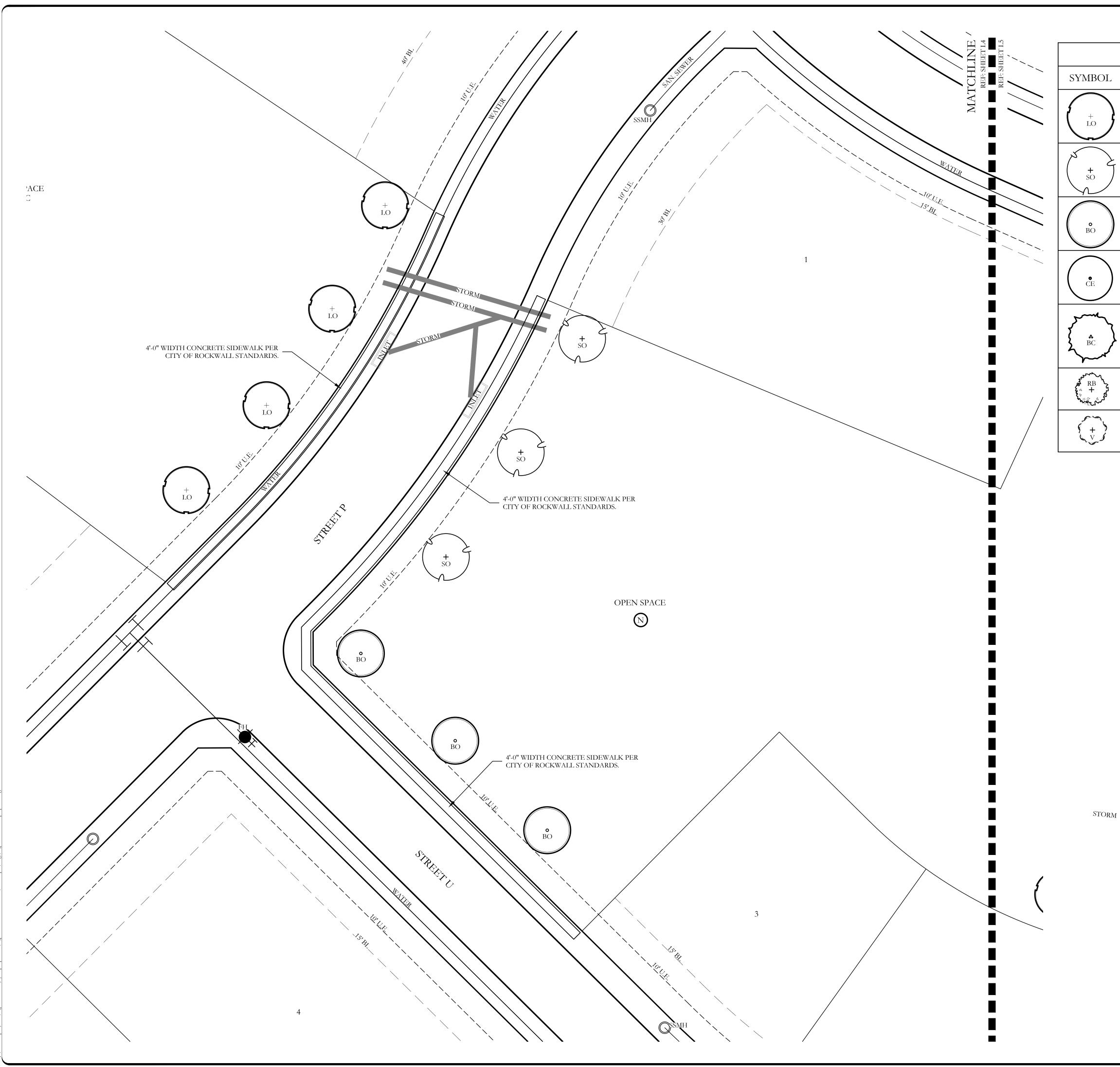
20	10	0	20
	SCA	LE $1'' = 20$,




		PLAN	T LEGEND		
)L	KEY	COMMON NAME	SCIENTIFIC NAME	SIZE	SPACING
)	LO	LIVE OAK	QUERCUS VIRGINIANA	4" CALIPER	AS SHOWN
Z	SO	SHUMARD OAK	QUERCUS SHUMARDII	4" CALIPER	AS SHOWN
	ВО	BUR OAK	QUERCUS MACROCARPA	4" CALIPER	AS SHOWN
)	CE	CEDAR ELM	ULMUS CRASSIFOLIA	4" CALIPER	AS SHOWN
	BC	BALD CYPRESS	TAXODIUM DISTICHUM	4" CALIPER	AS SHOWN
	RB	TEXAS REDBUD	CERCIS CANADENSIS VAR. TEXENSIS	2" CALIPER	AS SHOWN
	V	CHASTE TREE	VITEX ANGUS-CASTUS	2" CALIPER	AS SHOWN



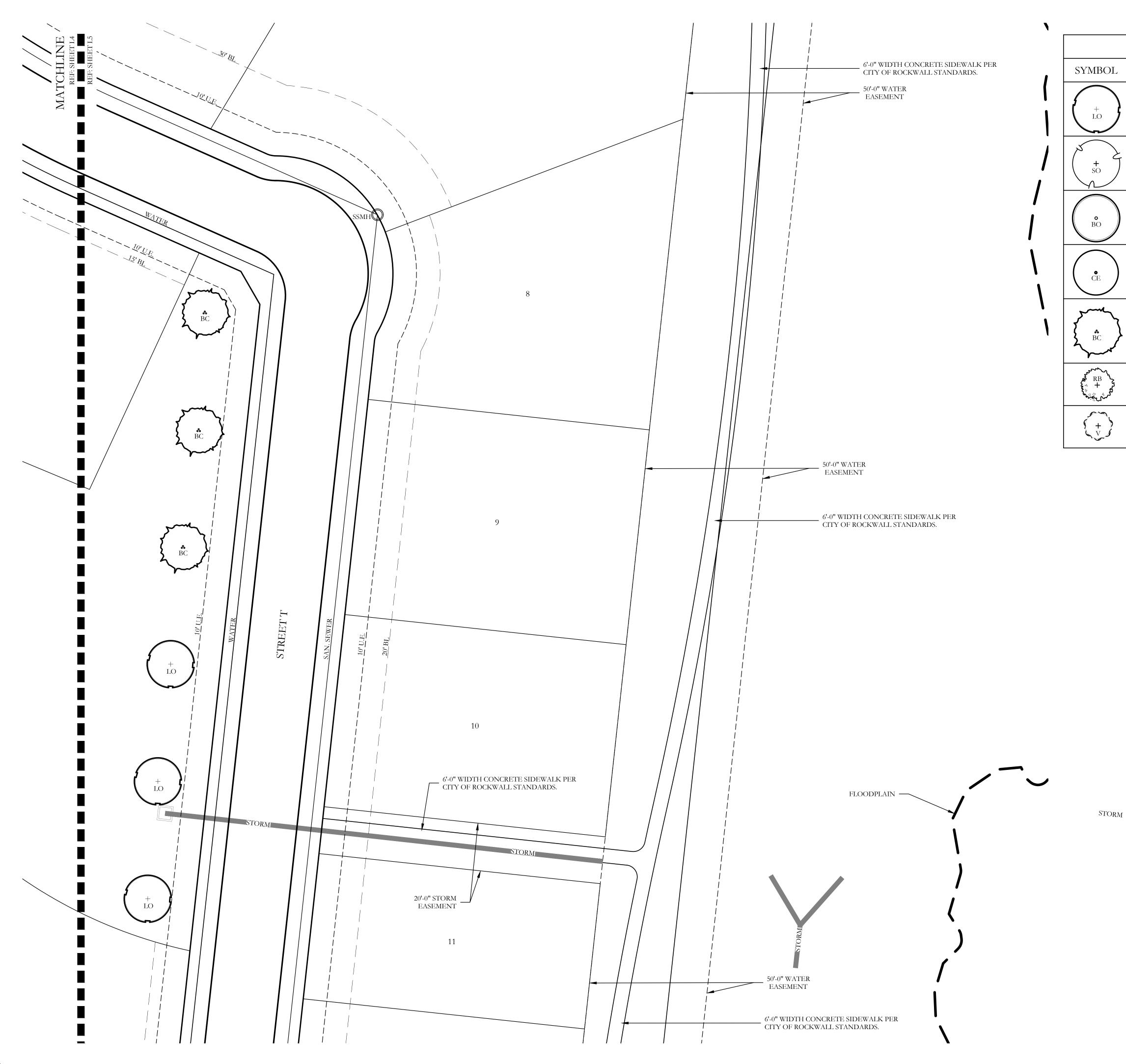
20	10	0	2
	SCA	LE $1'' = 20$,



PLANT LEGEND					
L	KEY	COMMON NAME	SCIENTIFIC NAME	SIZE	SPACING
)	LO	LIVE OAK	QUERCUS VIRGINIANA	4" CALIPER	AS SHOWN
Z	SO	SHUMARD OAK	QUERCUS SHUMARDII	4" CALIPER	AS SHOWN
	ВО	BUR OAK	QUERCUS MACROCARPA	4" CALIPER	AS SHOWN
)	CE	CEDAR ELM	ULMUS CRASSIFOLIA	4" CALIPER	AS SHOWN
}	BC	BALD CYPRESS	TAXODIUM DISTICHUM	4" CALIPER	AS SHOWN
N ₂	RB	TEXAS REDBUD	CERCIS CANADENSIS VAR. TEXENSIS	2" CALIPER	AS SHOWN
	V	CHASTE TREE	VITEX ANGUS-CASTUS	2" CALIPER	AS SHOWN




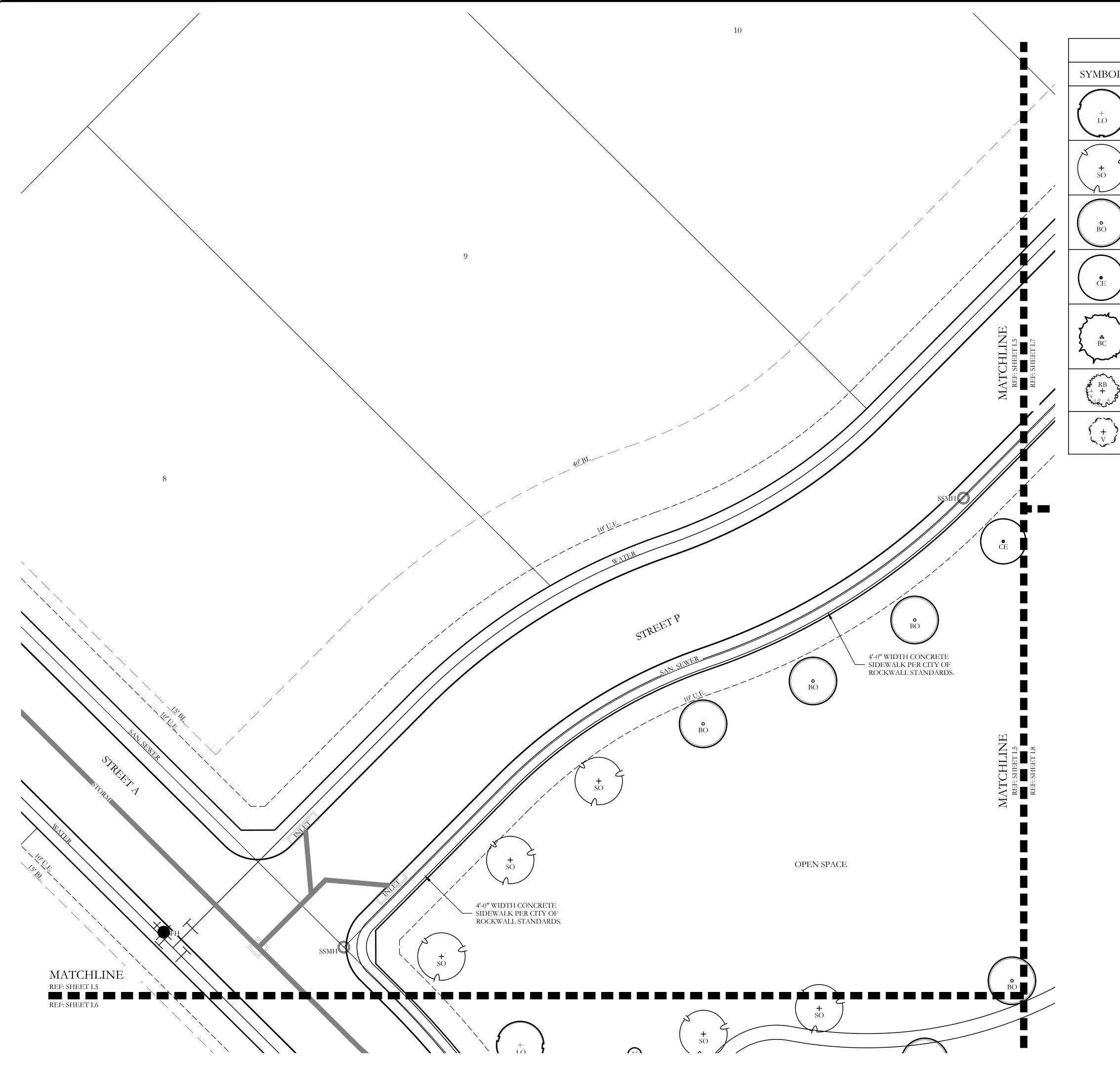
SCALE 1" = 20'



PLANT LEGEND					
L	KEY	COMMON NAME	SCIENTIFIC NAME	SIZE	SPACING
}	LO	LIVE OAK	QUERCUS VIRGINIANA	4" CALIPER	AS SHOWN
Z	SO	SHUMARD OAK	QUERCUS SHUMARDII	4" CALIPER	AS SHOWN
	ВО	BUR OAK	QUERCUS MACROCARPA	4" CALIPER	AS SHOWN
)	CE	CEDAR ELM	ULMUS CRASSIFOLIA	4" CALIPER	AS SHOWN
}	BC	BALD CYPRESS	TAXODIUM DISTICHUM	4" CALIPER	AS SHOWN
N ₁ p	RB	TEXAS REDBUD	CERCIS CANADENSIS VAR. TEXENSIS	2" CALIPER	AS SHOWN
?	V	CHASTE TREE	VITEX ANGUS-CASTUS	2" CALIPER	AS SHOWN


SCALE 1" = 20'



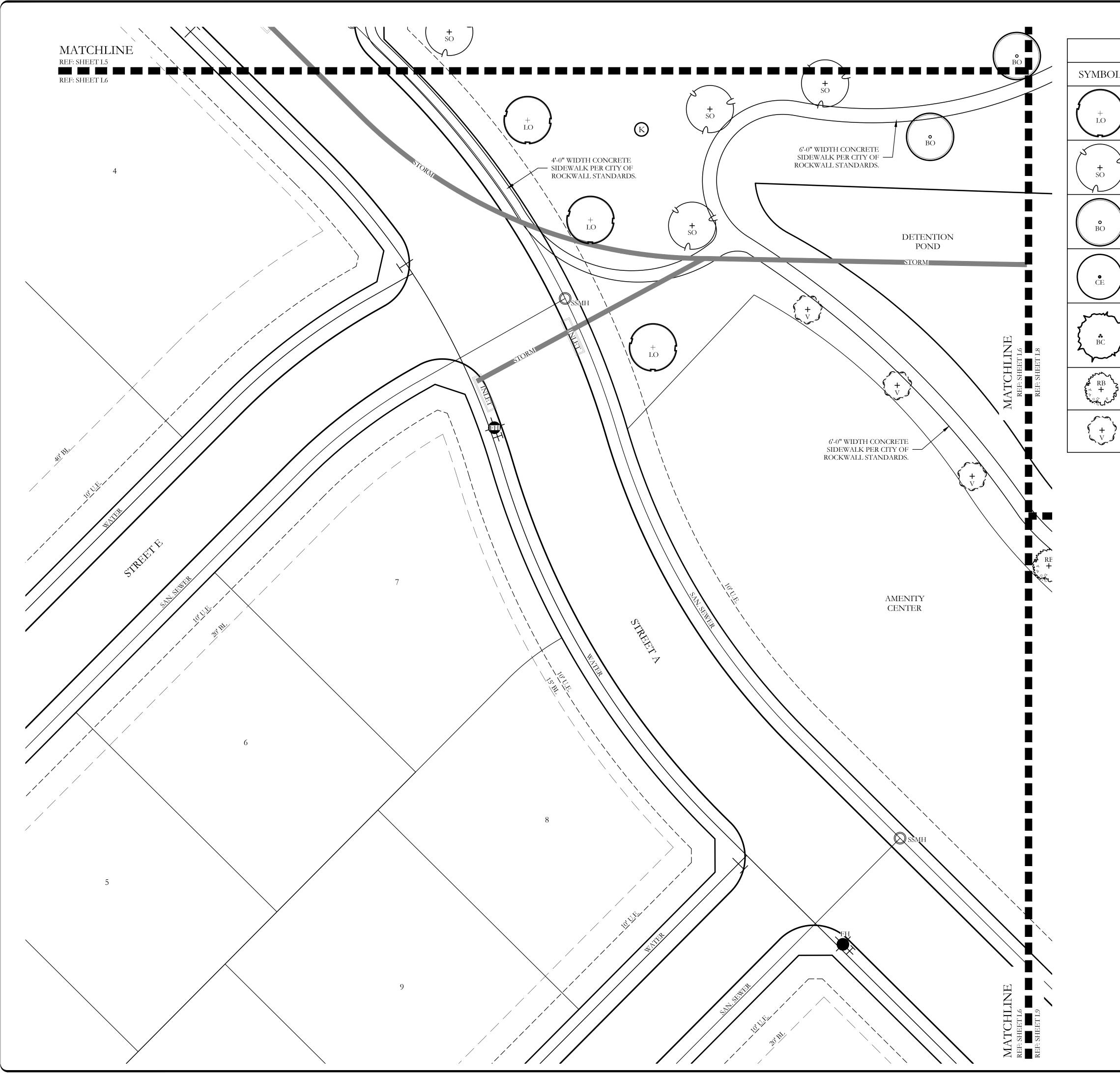


civil 3d projects\mip - michael joyce properties\mip503 - southside hills\landscape\dwg\mip503 - treescape plan.dwg

PLANT LEGEND					
)L	KEY	COMMON NAME	SCIENTIFIC NAME	SIZE	SPACING
)	LO	LIVE OAK	QUERCUS VIRGINIANA	4" CALIPER	AS SHOWN
\sum	SO	SHUMARD OAK	QUERCUS SHUMARDII	4" CALIPER	AS SHOWN
	ВО	BUR OAK	QUERCUS MACROCARPA	4" CALIPER	AS SHOWN
)	CE	CEDAR ELM	ULMUS CRASSIFOLIA	4" CALIPER	AS SHOWN
	BC	BALD CYPRESS	TAXODIUM DISTICHUM	4" CALIPER	AS SHOWN
L.V.	RB	TEXAS REDBUD	CERCIS CANADENSIS VAR. TEXENSIS	2" CALIPER	AS SHOWN
\$	V	CHASTE TREE	VITEX ANGUS-CASTUS	2" CALIPER	AS SHOWN




20	10	0	20
	SCA	LE $1'' = 20'$	

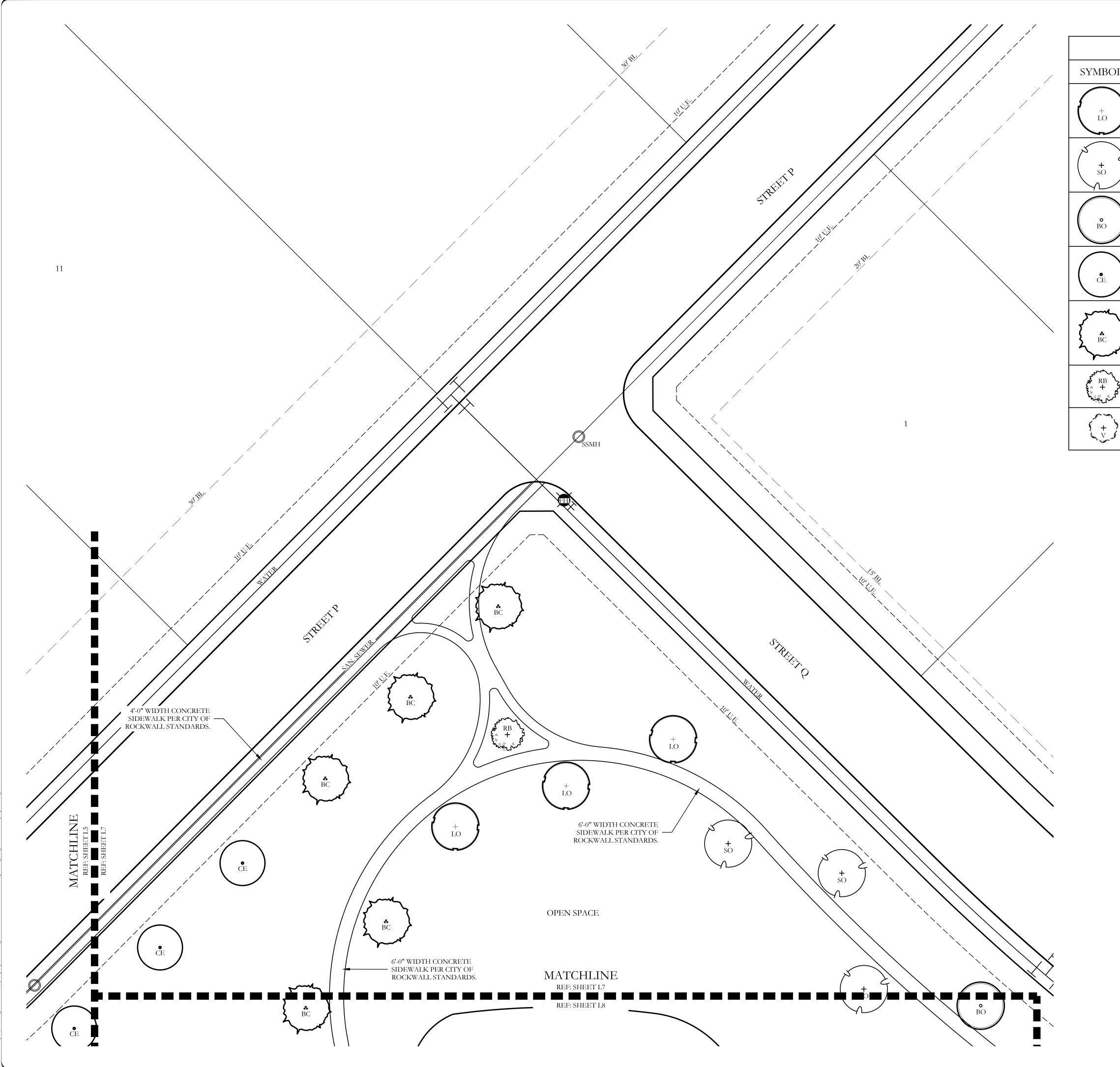


\civil 3d projects\mip - michael joyce properties\mip503 - southside hills\landscape\dwg\mip503 - treescape plan.dwg

PLANT LEGEND					
)L	KEY	COMMON NAME	SCIENTIFIC NAME	SIZE	SPACING
)	LO	LIVE OAK	QUERCUS VIRGINIANA	4" CALIPER	AS SHOWN
\sum	SO	SHUMARD OAK	QUERCUS SHUMARDII	4" CALIPER	AS SHOWN
	ВО	BUR OAK	QUERCUS MACROCARPA	4" CALIPER	AS SHOWN
)	CE	CEDAR ELM	ULMUS CRASSIFOLIA	4" CALIPER	AS SHOWN
	BC	BALD CYPRESS	TAXODIUM DISTICHUM	4" CALIPER	AS SHOWN
L.V.	RB	TEXAS REDBUD	CERCIS CANADENSIS VAR. TEXENSIS	2" CALIPER	AS SHOWN
\$	V	CHASTE TREE	VITEX ANGUS-CASTUS	2" CALIPER	AS SHOWN




20	10	0	20
	SCA	ALE $1'' = 20'$	

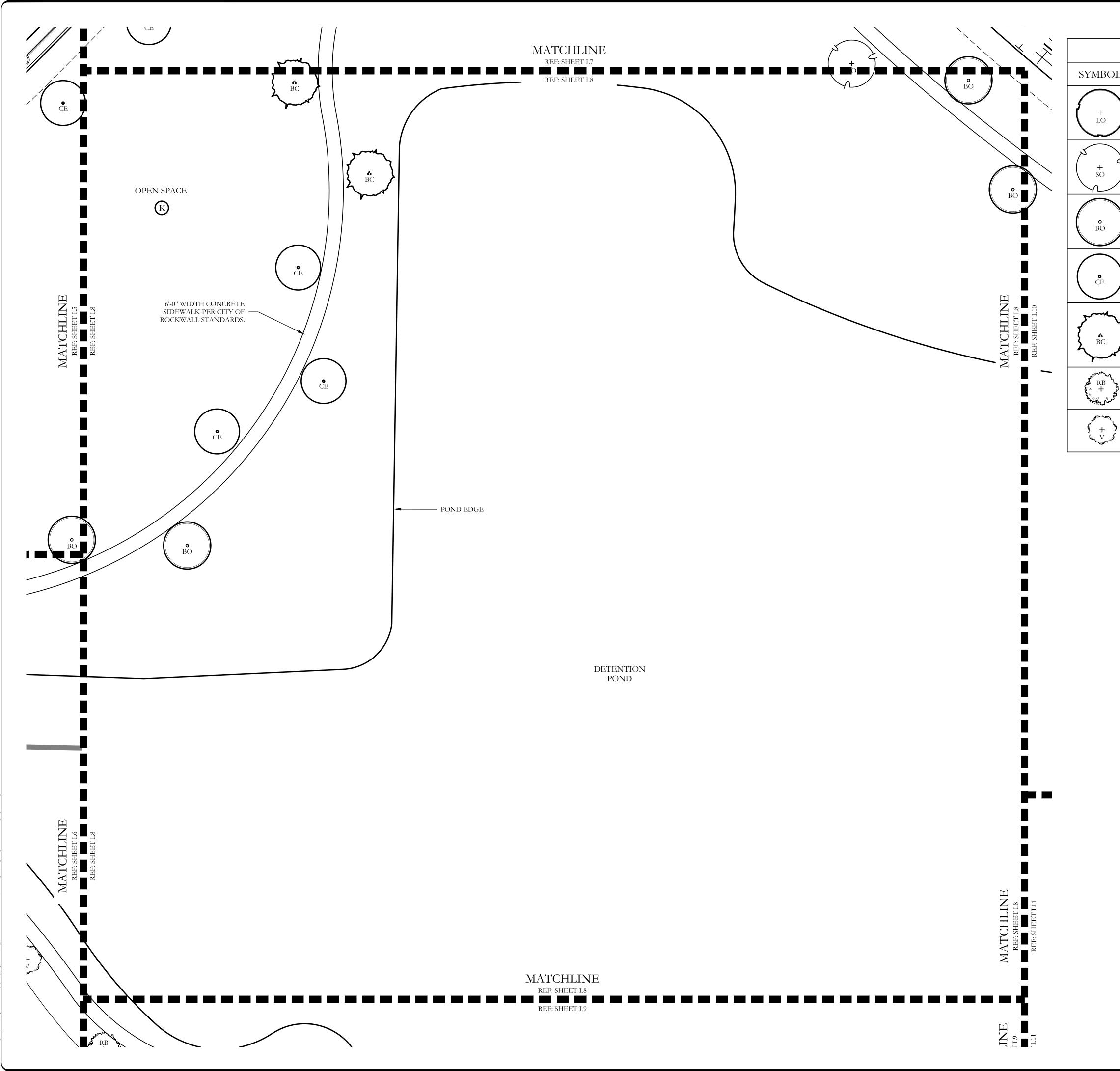


ivil 3d projects\mip - michael joyce properties\mip503 - southside hills\landscape\dwg\mip503 - treescape plan.dwg

	PLANT LEGEND					
)L	KEY	COMMON NAME	SCIENTIFIC NAME	SIZE	SPACING	
)	LO	LIVE OAK	QUERCUS VIRGINIANA	4" CALIPER	AS SHOWN	
Z	SO	SHUMARD OAK	QUERCUS SHUMARDII	4" CALIPER	AS SHOWN	
	во	BUR OAK	QUERCUS MACROCARPA	4" CALIPER	AS SHOWN	
)	CE	CEDAR ELM	ULMUS CRASSIFOLIA	4" CALIPER	AS SHOWN	
}	BC	BALD CYPRESS	TAXODIUM DISTICHUM	4" CALIPER	AS SHOWN	
كريانك	RB	TEXAS REDBUD	CERCIS CANADENSIS VAR. TEXENSIS	2" CALIPER	AS SHOWN	
5	V	CHASTE TREE	VITEX ANGUS-CASTUS	2" CALIPER	AS SHOWN	




20	10	0	20
	SCA	LE $1'' = 20$)'

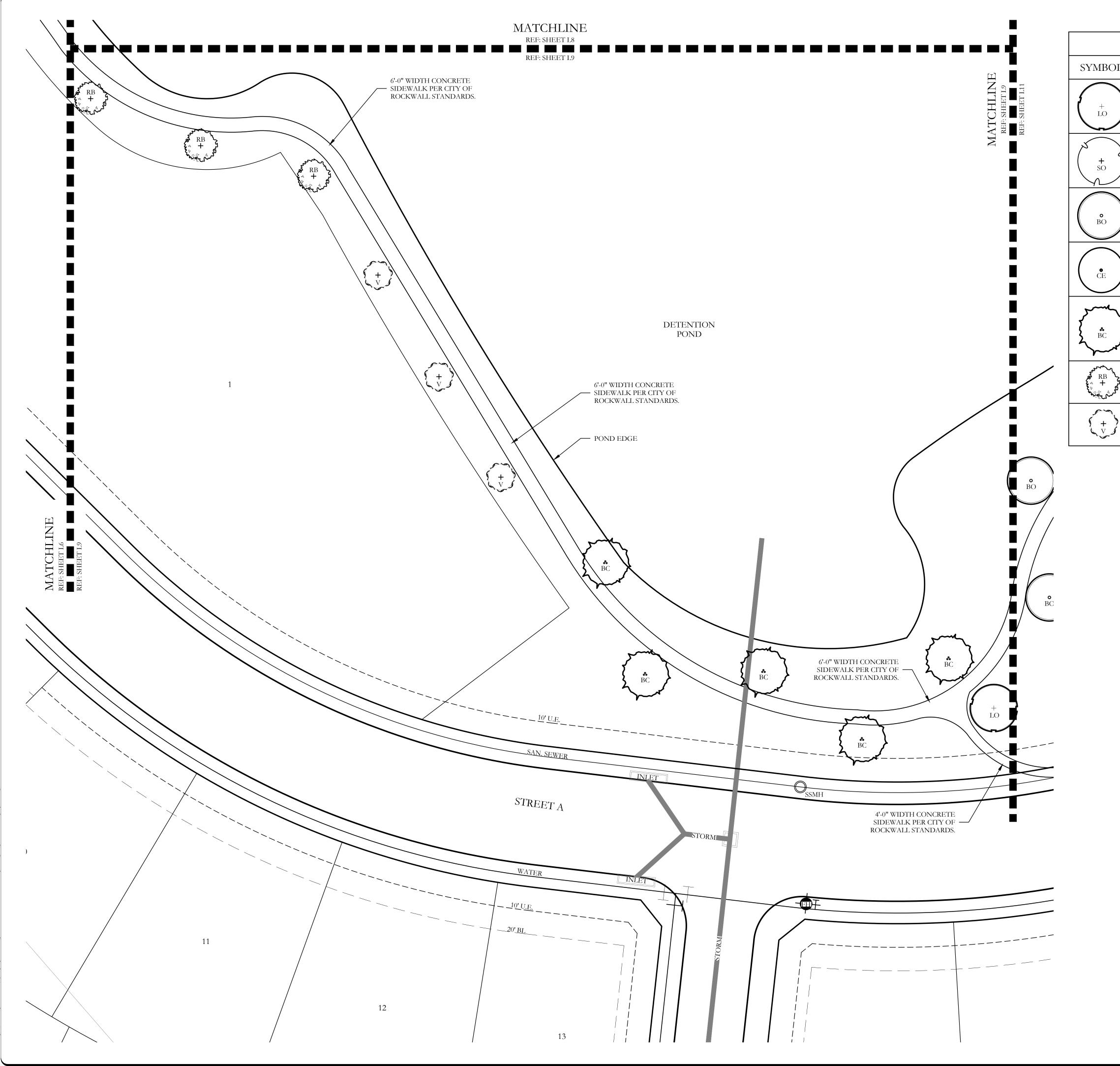


vil 3d projects\mjp - michael joyce properties\mjp503 - southside hills\landscape\dwg\mjp503 - treescape plan.dwg

	PLANT LEGEND					
)L	KEY	COMMON NAME	SCIENTIFIC NAME	SIZE	SPACING	
)	LO	LIVE OAK	QUERCUS VIRGINIANA	4" CALIPER	AS SHOWN	
Z	SO	SHUMARD OAK	QUERCUS SHUMARDII	4" CALIPER	AS SHOWN	
	ВО	BUR OAK	QUERCUS MACROCARPA	4" CALIPER	AS SHOWN	
)	CE	CEDAR ELM	ULMUS CRASSIFOLIA	4" CALIPER	AS SHOWN	
}	ВС	BALD CYPRESS	TAXODIUM DISTICHUM	4" CALIPER	AS SHOWN	
L.V.	RB	TEXAS REDBUD	CERCIS CANADENSIS VAR. TEXENSIS	2" CALIPER	AS SHOWN	
5	V	CHASTE TREE	VITEX ANGUS-CASTUS	2" CALIPER	AS SHOWN	




20	10	0	20
	SCA	LE $1'' = 20$,

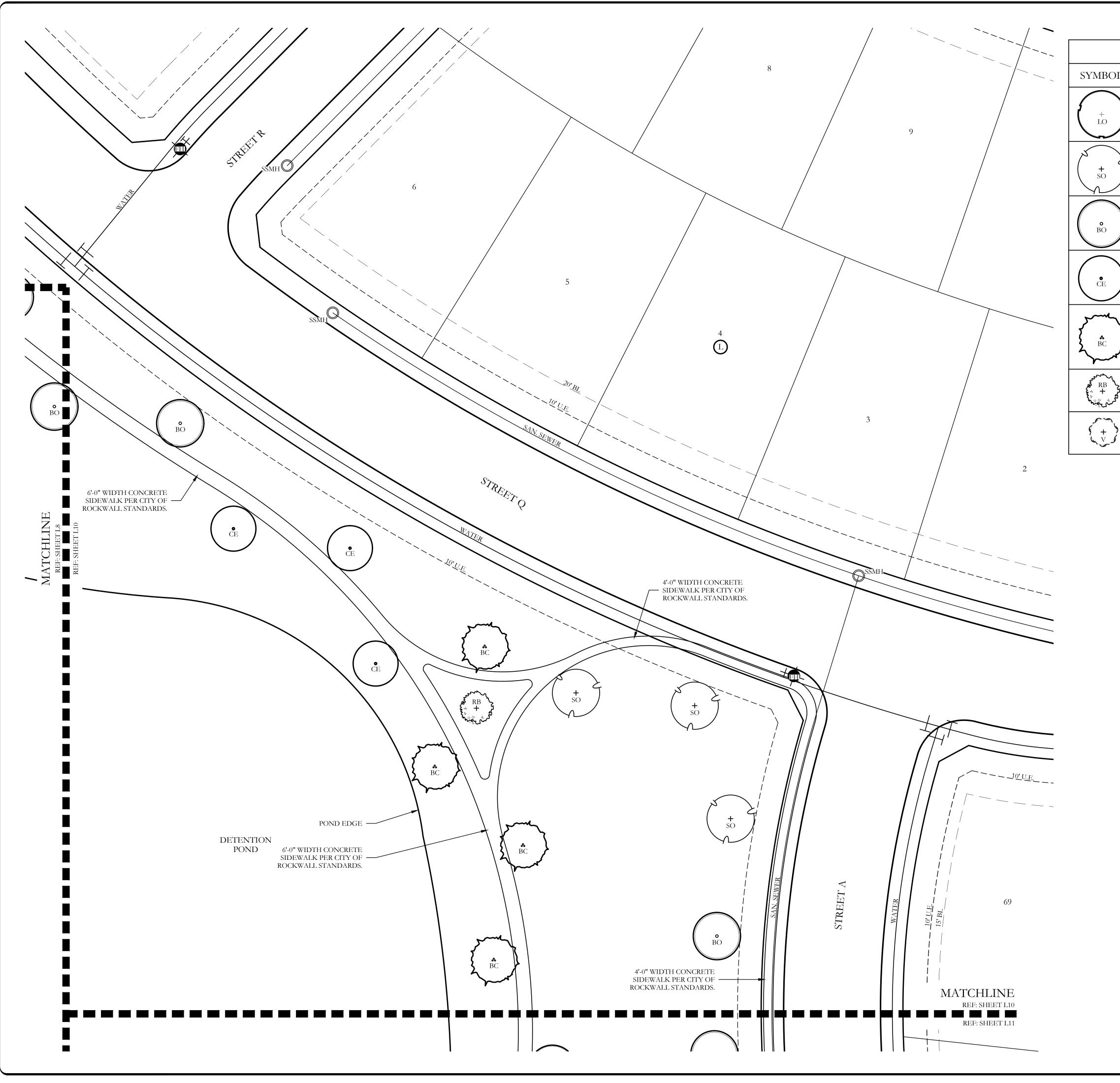


ivil 3d projects\mip - michael joyce properties\mip503 - southside hills\landscape\dwg\mip503 - treescape plan.dwg

		τι αντ	TIECEND		
			Γ LEGEND	I	
)L	KEY	COMMON NAME	SCIENTIFIC NAME	SIZE	SPACING
)	LO	LIVE OAK	QUERCUS VIRGINIANA	4" CALIPER	AS SHOWN
Z	SO	SHUMARD OAK	QUERCUS SHUMARDII	4" CALIPER	AS SHOWN
	ВО	BUR OAK	QUERCUS MACROCARPA	4" CALIPER	AS SHOWN
)	CE	CEDAR ELM	ULMUS CRASSIFOLIA	4" CALIPER	AS SHOWN
	ВС	BALD CYPRESS	TAXODIUM DISTICHUM	4" CALIPER	AS SHOWN
كريريلانك	RB	TEXAS REDBUD	CERCIS CANADENSIS VAR. TEXENSIS	2" CALIPER	AS SHOWN
5	V	CHASTE TREE	VITEX ANGUS-CASTUS	2" CALIPER	AS SHOWN




20	10	0	20
	SCA	LE $1'' = 20$,

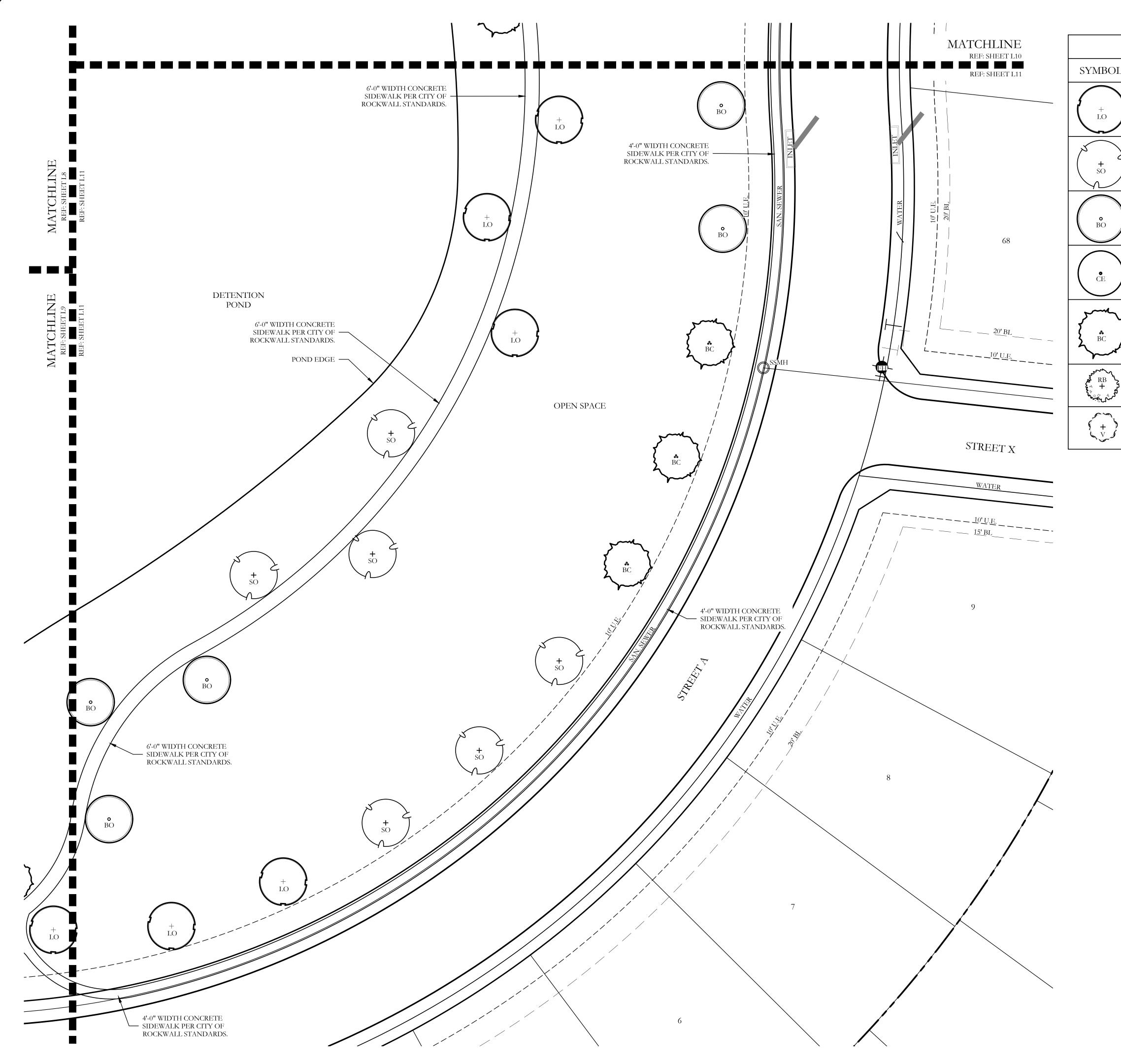


ivil 3d projects\mjp - michael joyce properties\mjp503 - southside hills\landscape\dwg\mjp503 - treescape plan.dwg

	PLANT LEGEND					
)L	KEY	COMMON NAME	SCIENTIFIC NAME	SIZE	SPACING	
)	LO	LIVE OAK	QUERCUS VIRGINIANA	4" CALIPER	AS SHOWN	
Z	SO	SHUMARD OAK	QUERCUS SHUMARDII	4" CALIPER	AS SHOWN	
	ВО	BUR OAK	QUERCUS MACROCARPA	4" CALIPER	AS SHOWN	
	CE	CEDAR ELM	ULMUS CRASSIFOLIA	4" CALIPER	AS SHOWN	
}	BC	BALD CYPRESS	TAXODIUM DISTICHUM	4" CALIPER	AS SHOWN	
كميطع	RB	TEXAS REDBUD	CERCIS CANADENSIS VAR. TEXENSIS	2" CALIPER	AS SHOWN	
5	V	CHASTE TREE	VITEX ANGUS-CASTUS	2" CALIPER	AS SHOWN	




20	10	0	20
	SCA	LE 1" = 20'	

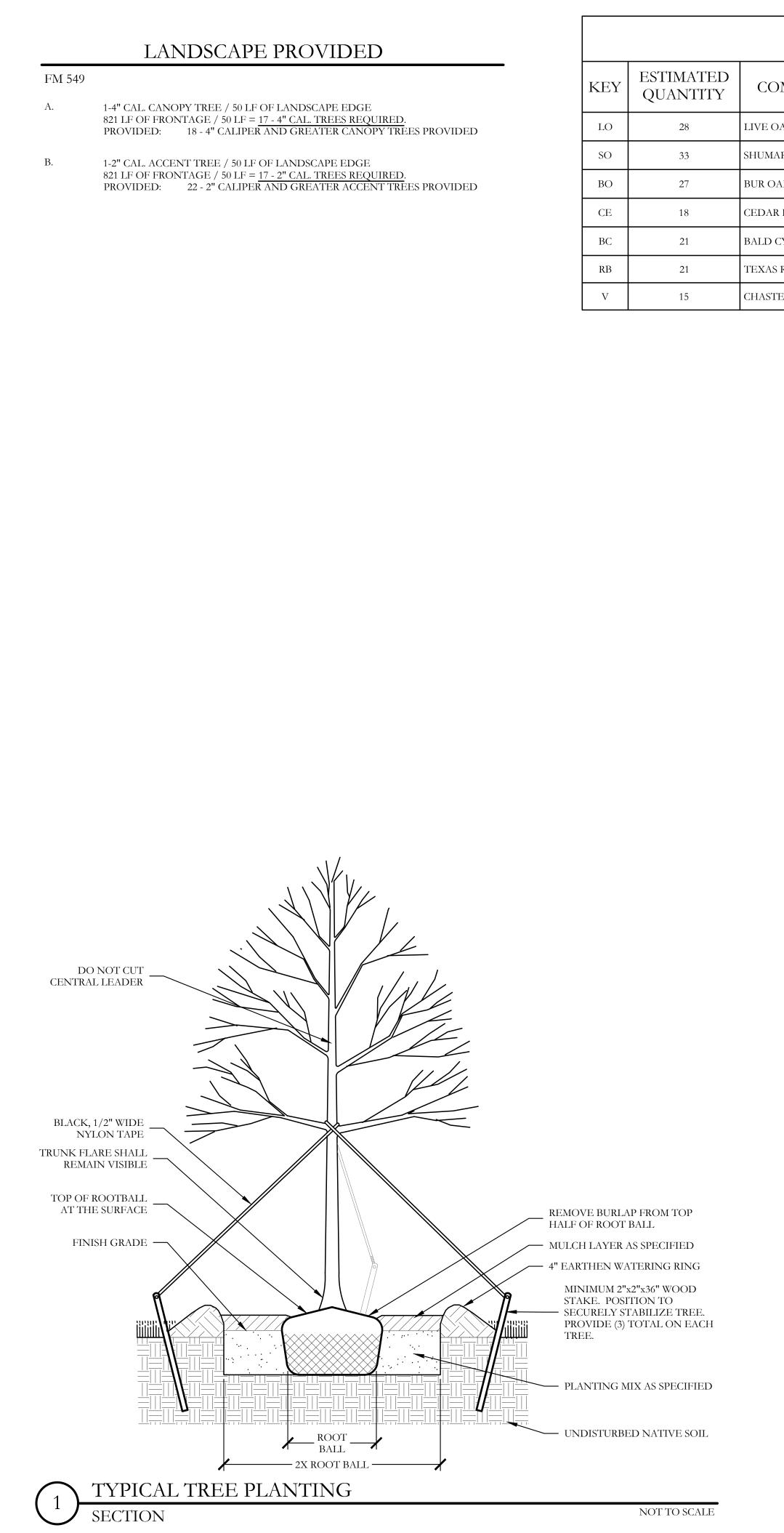


civil 3d projects\mjp - michael joyce properties\mjp503 - southside hills\landscape\dwg\mjp503 - treescape plan.dwg

	PLANT LEGEND					
)L	KEY	COMMON NAME	SCIENTIFIC NAME	SIZE	SPACING	
)	LO	LIVE OAK	QUERCUS VIRGINIANA	4" CALIPER	AS SHOWN	
Z	SO	SHUMARD OAK	QUERCUS SHUMARDII	4" CALIPER	AS SHOWN	
	ВО	BUR OAK	QUERCUS MACROCARPA	4" CALIPER	AS SHOWN	
)	CE	CEDAR ELM	ULMUS CRASSIFOLIA	4" CALIPER	AS SHOWN	
}	ВС	BALD CYPRESS	TAXODIUM DISTICHUM	4" CALIPER	AS SHOWN	
J. J. R.	RB	TEXAS REDBUD	CERCIS CANADENSIS VAR. TEXENSIS	2" CALIPER	AS SHOWN	
1	V	CHASTE TREE	VITEX ANGUS-CASTUS	2" CALIPER	AS SHOWN	



20	10	0	20
	SCA	LE $1'' = 20$,



	PLANT	LIST		
OMMON NAME	SCIENTIFIC NAME	SIZE	SPACING	REMARKS
OAK	QUERCUS VIRGINIANA	4" CALIPER	AS SHOWN	NURSERY GROWN; FULL HEAD; MINIMUM BRANCHING HEIGHT AT 6'-0"; MINIMUM 10'-0" OVERALL HEIGHT.
MARD OAK	QUERCUS SHUMARDII	4" CALIPER	AS SHOWN	NURSERY GROWN; FULL HEAD; MINIMUM BRANCHING HEIGHT AT 6'-0"; MINIMUM 10'-0" OVERALL HEIGHT.
OAK	QUERCUS MACROCARPA	4" CALIPER	AS SHOWN	NURSERY GROWN; FULL HEAD; MINIMUM BRANCHING HEIGHT AT 6'-0"; MINIMUM 10'-0" OVERALL HEIGHT.
AR ELM	ULMUS CRASSIFOLIA	4" CALIPER	AS SHOWN	NURSERY GROWN; FULL HEAD; MINIMUM BRANCHING HEIGHT AT 6'-0"; MINIMUM 10'-0" OVERALL HEIGHT.
O CYPRESS	TAXODIUM DISTICHUM	4" CALIPER	AS SHOWN	NURSERY GROWN; FULL HEAD; MINIMUM BRANCHING HEIGHT AT 6'-0"; MINIMUM 10'-0" OVERALL HEIGHT.
AS REDBUD	CERCIS CANADENSIS VAR. TEXENSIS	2" CALIPER	AS SHOWN	NURSERY GROWN; FULL HEAD; MINIMUM 8'-0" OVERALL HEIGHT.
STE TREE	VITEX AGNUS-CASTUS	2" CALIPER	AS SHOWN	NURSERY GROWN; FULL HEAD; MINIMUM 8'-0" OVERALL HEIGHT.

7.	ARB A 2-3
8.	SHAI TRE
o. 9.	WITI ALL
	TILL
10.	ALL
11.	NAT
	SHA
	LAB
IRF	RIGA
$\frac{IRF}{1.}$	RIGA ANY
<u>IRF</u> 1. 2.	AIGA ANY CON
	CON
2.	CON IRRI
2. 3.	CON IRRI IRRI
2. 3. 4.	CON IRRI IRRI MAII
2. 3.	CON IRRI IRRI MAII ET II
2. 3. 4. 5.	CON IRRI IRRI MAII ET II LAN
2. 3. 4.	CON IRRI IRRI MAII ET II

- CITY.

GENERAL LANDSCAPE NOTES

INSPECTIONS:

1. NO EXCAVATION SHALL OCCUR IN CITY R.O.W. WITHOUT A R.O.W. PERMIT--CONTACT THE PUBLIC WORKS DEPARTMENT. 2. THE CONTRACTOR SHALL MARK ALL WATER LINES, SEWER LINES, AND TREE LOCATIONS PRIOR TO

CALLING FOR ROW INSPECTION AND PERMIT. 3. THE LANDSCAPE INSTALLATION SHALL COMPLY WITH APPROVED LANDSCAPE DRAWINGS PRIOR TO FINAL ACCEPTANCE BY THE CITY AND ISSUANCE OF A CERTIFICATE OF OCCUPANCY. 4. WATER METERS, CLEANOUTS AND OTHER APPURTENANCES, SHALL BE ACCESSIBLE, ADJUSTED TO GRADE. CLEARLY MARKED WITH FLAGGING AND COMPLIANT WITH PUBLIC WORKS DEPARTMENT

STANDARDS PRIOR TO CALLING FOR FINAL LANDSCAPE AND ROW INSPECTIONS.

LANDSCAPE STANDARDS:

. PLANTINGS AND LANDSCAPE ELEMENTS SHALL COMPLY WITH THE CITY'S ENGINEERING DESIGN STANDARDS, PUBLIC R.O.W. VISIBILITY REQUIREMENTS. 2. UNLESS OTHERWISE SPECIFIED, TREES SHALL BE PLANTED NO LESS THAN 4' FROM CURBS, SIDEWALKS,

UTILITY LINES, SCREENING WALLS AND OTHER STRUCTURES. THE CITY HAS FINAL APPROVAL FOR ALL TREE PLACEMENTS. 3. A MINIMUM THREE FEET (3') RADIUS AROUND A FIRE HYDRANT MUST REMAIN CLEAR OF LANDSCAPE

PURSUANT TO THE FIRE CODE. 4. STREET TREES, WHERE REQUIRED, SHALL BE (10') MINIMUM FROM THE EDGE OF A STORM SEWER CURB INLET BOX AND THE EDGE OF THE ROOT BALL SHALL BE (4') MINIMUM FROM THE WATER METER. THE AMERICAN STANDARD FOR NURSERY STOCK (ANSI Z60.1-2004) SPECIFICATIONS SHALL GOVERN PLANT QUALIFICATIONS, GRADES, AND STANDARDS.

6. TREE PLANTING SHALL COMPLY WITH DETAILS HEREIN AND THE INTERNATIONAL SOCIETY OF BORICULTURE (ISA) STANDARDS.

-3" LAYER OF MULCH SHALL BE PROVIDED AROUND THE BASE OF THE PLANTED TREE. THE MULCH ALL BE PULLED BACK 4" FROM THE TRUNK OF THE TREE. EE PITS SHALL BE TESTED FOR WATER PERCOLATION. IF WATER DOES NOT DRAIN OUT OF TREE PIT THIN 24-HOURS, THE TREE SHALL BE MOVED OR DRAINAGE SHALL BE PROVIDED. BEDS TO HAVE 3" OF COMPOSTED SOIL, LIVING EARTH TECHNOLOGY, OR APPROVED EQUAL

LED AND TURNED TO A DEPTH OF 8" MINIMUM. . PLANT BEDS SHALL BE TOP-DRESSED WITH A MINIMUM OF 3 INCHES OF HARDWOOD MULCH.

IIVE SITE TOPSOIL IS TO BE PROTECTED FROM EROSION OR STOCKPILED. NATIVE SITE TOPSOIL LL BE LABORATORY TESTED BY AND ACCREDITED LABORATORY AND AMENDED PER SAID BORATORY'S RECOMMENDATIONS.

TION STANDARDS:

CHANGES TO THESE APPROVED IRRIGATION DRAWINGS SHALL BE AUTHORIZED BY THE CITY. JTACT DEVELOPMENT SERVICES FOR AN IRRIGATION PERMIT PRIOR TO INSTALLING THE IGATION SYSTEM.

IGATION OVER-SPRAY ON STREETS AND WALKS IS PROHIBITED.

INLINES, VALVES, OR CONTROL WIRES SHALL NOT BE LOCATED IN THE CITY'S ROW. IRRIGATION CONTROLLERS SHALL BE PROGRAMMED AND ADJUSTED TO NOT EXCEED THE

NDSCAPE WATER ALLOWANCE (LWA) PRIOR TO APPROVAL OF LANDSCAPE INSTALLATION. LVES SHALL BE LOCATED A MINIMUM OF (3') AWAY FROM STORM SEWERS, AND SANITARY SEWER ES AND 5 FEET FROM CITY FIRE HYDRANTS AND WATER VALVES. 7. THE BORE DEPTH UNDER STREETS, DRIVE AISLES, AND FIRE LANES SHALL PROVIDE (2') OF CLEARANCE

(MINIMUM). IRRIGATION HEADS THAT RUN PARALLEL AND NEAR PUBLIC WATER AND SANITARY SEWER LINES;

SHALL BE FED FROM STUBBED LATERALS OR BULL-BEADS. A MINIMUM FIVE FOOT (5') SEPARATION IS REQUIRED BETWEEN IRRIGATION MAIN LINES AND LATERALS THAT RUN PARALLEL TO PUBLIC WATER AND SANITARY SEWER LINES. 9. NO VALVES, BACKFLOW PREVENTION ASSEMBLIES, QUICK COUPLERS ETC. SHALL BE LOCATED CLOSER

THAN 10' FROM THE CURB AT STREET OR DRIVE INTERSECTION.

MAINTENANCE STANDARDS:

. THE OWNER SHALL BE RESPONSIBLE FOR THE ESTABLISHMENT, MAINTENANCE, AND VIGOR OF PLANT MATERIAL IN ACCORDANCE WITH THE DESIGN INTENT AND AS APPROPRIATE FOR THE SEASON OF THE YEAR.

2. LANDSCAPE AND OPEN AREAS SHALL BE FREE OF TRASH, LITTER AND WEEDS. 3. NO PLANT MATERIAL SHALL BE ALLOWED TO ENCROACH ON R.O.W., SIDEWALKS OR EASEMENTS TO THE EXTENT THAT VISION OR ROUTE OF TRAVEL FOR VEHICULAR, PEDESTRIAN, OR BICYCLE TRAFFIC IS IMPEDED.

4. TREE MAINTENANCE SHALL BE IN ACCORDANCE WITH THE STANDARDS OF THE INTERNATIONAL SOCIETY OF ARBORICULTURE. 5. TREE STAKING MATERIALS, IF USED, SHALL BE REMOVED AFTER (1) GROWING SEASON, NO MORE

THAN (1) YEAR AFTER INSTALLATION (STEEL TREE STAKES, WIRES, AND HOSES ARE PROHIBITED).

TREE PROTECTION NOTES:

1. CONTACT DEVELOPMENT SERVICES FOR A TREE REMOVAL PERMIT PRIOR TO REMOVAL OR TRANSPLANTING OF ANY TREES. 2. ALL TREES WHICH ARE TO REMAIN ON SITE SHALL BE PROTECTED WITH A (4') TALL BRIGHTLY

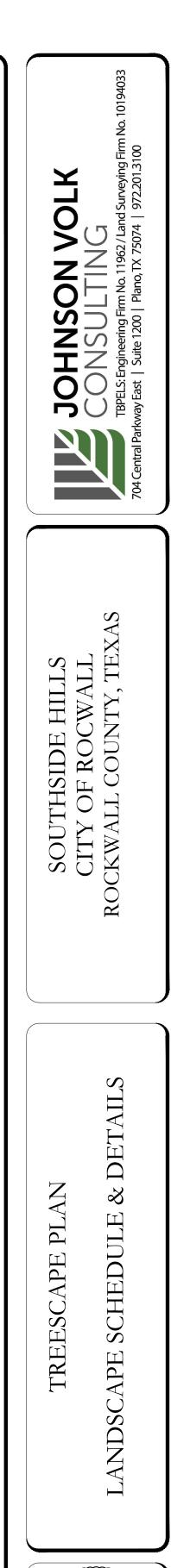
COLORED PLASTIC FENCE, OR SILT FENCE, PLACED AT THE DRIP LINE OF THE TREES. 3. PRIOR TO THE PRE-CONSTRUCTION MEETING OR OBTAINING A GRADING PERMIT, ALL TREE MARKINGS AND PROTECTIVE FENCING SHALL BE INSTALLED BY THE OWNER AND BE INSPECTED BY


DEVELOPMENT SERVICES. 4. NO EQUIPMENT SHALL BE CLEANED, OR HARMFUL LIQUIDS DEPOSITED WITHIN THE LIMITS OF THE ROOT ZONE OF TREES WHICH REMAIN ON SITE. 5. NO SIGNS, WIRES, OR OTHER ATTACHMENTS SHALL BE ATTACHED TO ANY TREE TO REMAIN ON SITE.

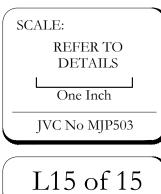
6. VEHICULAR AND CONSTRUCTION EQUIPMENT SHALL NOT PARK OR DRIVE WITHIN THE LIMITS OF THE DRIP LINE. 7. GRADE CHANGES IN EXCESS OF 3 INCHES (CUT OR FILL) SHALL NOT BE ALLOWED WITHIN A ROOT

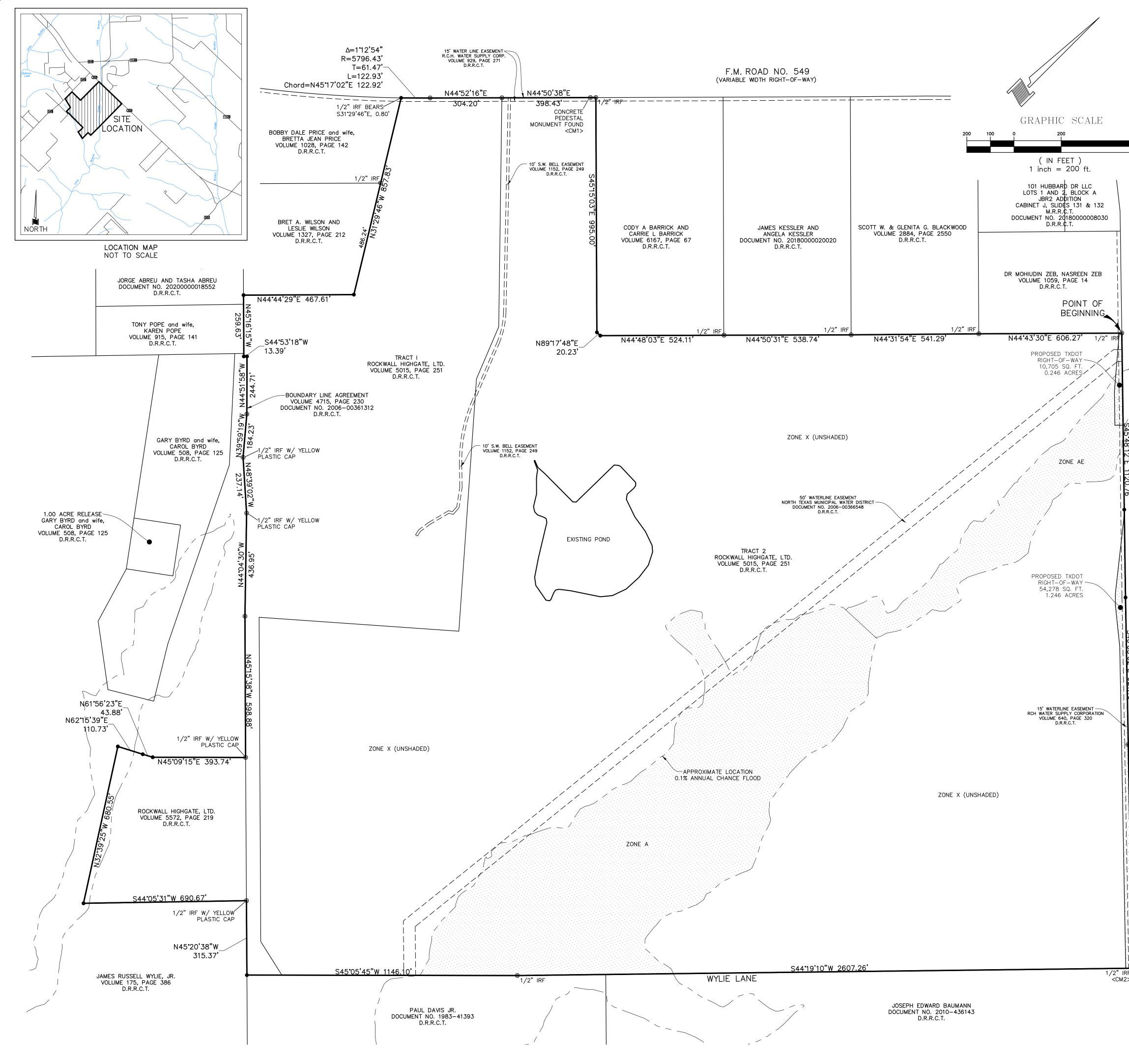
ZONE, UNLESS ADEQUATE TREE PRESERVATION METHODS ARE APPROVED BY THE CITY. 8. NO TRENCHING SHALL BE ALLOWED WITHIN THE DRIP-LINE OF A TREE, UNLESS APPROVED BY THE

9. ALL REMOVED TREES SHALL BE CHIPPED AND USED FOR MULCH ON SITE OR HAULED OFF-SITE. 10. ALL TREE MAINTENANCE TECHNIQUES SHALL BE IN CONFORMANCE WITH INDUSTRY IDENTIFIED STANDARDS. IMPROPER OR MALICIOUS PRUNING TECHNIQUES ARE STRICTLY PROHIBITED.









LEGAL DESCRIPTION:

BEING a tract of land situated in the W.W. FORD SURVEY, ABSTRACT NO. 80, Town of Rockwall, Rockwall County, Texas and being all of those tracts of land described as Tract 1 and Tract 2 in Deed to Rockwall Highgate, Ltd., as recorded in Volume 5015, Page 251, Deed Records, Rockwall County, Texas and being all of that tract of land described in Deed to Rockwall Highgate, Ltd., as recorded in Volume 5572, Page 219, Deed Records, Rockwall County, Texas and being more particularly described as follows:

BEGINNING at a 1/2 inch iron rod found in the southwest line of State Highway No. 205, a 120 foot right—of—way, for the common north corner of said Tract 2 and east corner of that tract of land described in Deed to Dr. Mohiudin Zeb, Nasreen Zeb, as recorded in Volume 1059, Page 14, Deed Records, Rockwall, County, Texas;

THENCE Southeasterly, with said southwest line, the following three (3) courses and distances:

South 45 degrees 48 minutes 12 seconds East, a distance of 1,120.76 feet to a 1/2 inch iron rod with a yellow plastic cap stamped "JVC" set for corner;

South 46 degrees 03 minutes 02 seconds East, a distance of 621.15 feet to a 1/2 inch iron rod found for corner; South 46 degrees 03 minutes 47 seconds East, a distance of 951.11 feet to a 1/2 inch iron rod

found for the east corner of said Tract 2: THENCE South 44 degrees 19 minutes 10 seconds West, leaving said southwest line and with the

southeast line of said Tract 2, a distance of 2,607.26 feet to a 1/2 inch iron rod found for corner; THENCE South 45 degrees 05 minutes 45 seconds West, continuing with said southeast line, a distance of 1,146.10 feet to a 1/2 inch iron rod with a yellow plastic cap stamped "JVC" set for the most southerly southeast corner of the above mentioned Tract 1;

THENCE North 45 degrees 20 minutes 38 seconds West, with the southwest line of said Tract 1, a distance of 315.37 feet to a 1/2 inch iron rod with a vellow plastic cap found for the east corner of said Rockwall Highgate, Ltd. tract recorded in Volume 5572, Page 219;

THENCE South 44 degrees 05 minutes 31 seconds West, leaving said southwest line, a distance of 690.67 feet to a 1/2 inch iron rod with a yellow plastic cap stamped "JVC" set for the south corner of said Rockwall Highgate, Ltd. tract recorded in Volume 5572, Page 219;

THENCE North 32 degrees 39 minutes 25 seconds West, a distance of 6680.55 feet to a 1/2 inch iron rod with a yellow plastic cap stamped "JVC" set for the west corner of said Rockwall Highgate, Ltd. tract recorded in Volume 5572, Page 219;

THENCE North 62 degrees 15 minutes 39 seconds East, a distance of 110.73 feet to a 1/2 inch iron rod with a yellow plastic cap stamped "JVC" set for an interior ell corner of said Rockwall Hiahaate. Ltd. tract recorded in Volume 5572, Page 219;

THENCE North 61 degrees 56 minutes 23 seconds East, a distance of 43.88 feet to a 1/2 inch iron rod with a yellow plastic cap stamped "JVC" set for an interior ell corner of said Rockwall Highaate. Ltd. tract recorded in Volume 5572, Page 219;

THENCE North 45 degrees 09 minutes 15 seconds East, a distance of 393.74 feet to a 1/2 inch iron rod with a yellow plastic cap found in the southwest line of the above mentioned Tract 1;

THENCE North 45 degrees 15 minutes 38 seconds West, a distance of 598.88 feet to a 1/2 inch iron rod with a yellow plastic cap stamped 'RSCI RPLS 5034'' found for corner at the beginning of a Boundary Line Agreement, as recorded in Volume 4715, Page 230 (Document No. 2006-00361312), Deed Records, Rockwall County, Texas;

THENCE Northwesterly, with said Boundary Line Agreement, the following six (6) courses and distances:

North 44 degrees 04 minutes 30 seconds West, a distance of 436.95 feet to a 1/2 inch iron rod with a yellow plastic cap found for corner;

North 48 degrees 39 minutes 02 seconds West, a distance of 237.14 feet to a 1/2 inch iron rod with a yellow plastic cap found for corner;

North 39 degrees 59 minutes 19 seconds West, a distance of 184.23 feet to a 1/2 inch iron rod with a yellow plastic cap stamped 'RSCI RPLS 5034" found for corner;

North 44 degrees 51 minutes 58 seconds West, a distance of 244.71 feet to a 1/2 inch iron rod with a yellow plastic cap stamped "JVC" set for corner:

South 44 degrees 53 minutes 18 seconds West, a distance of 13.39 feet to a 1/2 inch iron rod with a yellow plastic cap stamped "JVC" set for corner in the west line of said Tract 1;

THENCE Northwesterly, with said west line, the following three (3) courses and distances:

North 45 degrees 16 minutes 15 seconds West, a distance of 259.63 feet to a 1/2 inch iron rod with a yellow plastic cap stamped "JVC" set for corner the common south corner of that tract of land described in Deed to Bret A. Wilson and Leslie Wilson, as recorded in Volume 1327, Page 212, Deed Records, Rockwall, County, Texas and an exterior ell corner of said Tract 1;

North 44 degrees 44 minutes 29 seconds East, a distance of 467.61 feet to a 1/2 inch iron rod with a vellow plastic cap stamped "JVC" set for the common east corner of said Bret A. Wilson and Leslie Wilson tract and an interior ell corner of said Tract 1;

North 31 degrees 29 minutes 46 seconds West, passing at a distance of 486.24 feet a 1/2 inch iron rod found for the common north corner of said Bret A. Wilson and Leslie Wilson tract and east corner of that tract of land described in Deed to Bobby Dale Price and wife, Bretta Jean Price, as recorded in Volume 1028, Page 142, Deed Records, Rockwall County, Texas, and continuing in all for a total distance of 857.83 feet to a point in the southeast line of Farm to Market Road No. 549, a variable width right—of—way, from which point a 1/2 inch iron rod found bears South 31 degrees 29 minutes 46 seconds East, 0.80 feet, said point being at the beginning of a non-tangent curve to the left having a central angle of 01 degrees 12 minutes 54 seconds, a radius of 5,796.43 feet and a chord bearing and distance of North 45 degrees 17 minutes 02 seconds East, 122.92 feet;

THENCE Northeasterly, with said southeast line, the following three (3) courses and distances:

Northeasterly, with said curve to the left, an arc distance of 122.92 feet to a concrete pedestal monument found for corner;

North 44 degrees 52 minutes 16 seconds East, a distance of 304.20 feet to an "X" found in concrete for the common north corner of said Tract 1 and most westerly northwest corner of said Tract 2;

North 44 degrees 50 minutes 38 seconds East, passing at a distance of 375.47 feet a concrete pedestal monument found, and continuing in all for a total distance of 398.43 feet to a 1/2 inch iron rod found for the common west corner of that tract of land described in Deed to Cody A. Barrick and Carrie L. Barrick, as recorded in Volume 6167, Page 67, Deed Records, Rockwall County, Texas and most northerly northwest corner of said Trat 2;

THENCE South 45 degrees 15 minutes 03 seconds East, leaving said southeast line, a distance of 995.00 feet to a 1/2 inch iron rod with a yellow plastic cap stamped "JVC" set for a common south corner of said Cody A. Barrick and Carrie L. Barrick tract and an interior ell corner of said Tract 2;

THENCE North 89 degrees 17 minutes 48 seconds East, a distance of 20.25 feet to a 1/2 inch iron rod with a yellow plastic cap stamped "JVC" set for a common south corner of said Cody A. Barrick and Carrie L. Barrick tract and an interior ell corner of said Tract 2;

THENCE North 44 degrees 48 minutes 03 seconds East, a distance of 524.11 feet to a 1/2 inch iron rod found for the common east corner of said Cody A. Barrick and Carrie L. Barrick tract and south corner of that tract of land described in Deed to James Kessler and Angela Kessler, as recorded in Document No. 20180000020020, Deed Records, Rockwall County, Texas;

THENCE North 44 degrees 50 minutes 31 seconds East, a distance of 538.74 feet to a 1/2 inch iron rod found for the east corner of said James Kessler and Angela Kessler tract;

THENCE North 44 degrees 31 minutes 54 seconds East, a distance of 541.29 feet to a 1/2 inch iron rod found for the south corner of the above mentioned Dr. Mohiudin Zeb, Nasreen Zeb tract;

THENCE North 44 degrees 43 minutes 30 seconds East, a distance of 606.27 feet to the POINT OF BEGINNING and containing 264.433 acres of land, more or less.

GROSS ACRES	264.433 ACRES	
PROPOSED TXDOT		
RIGHT-OF-WAY	1.492 ACRES	
NET ACRES	262.941 ACRES	

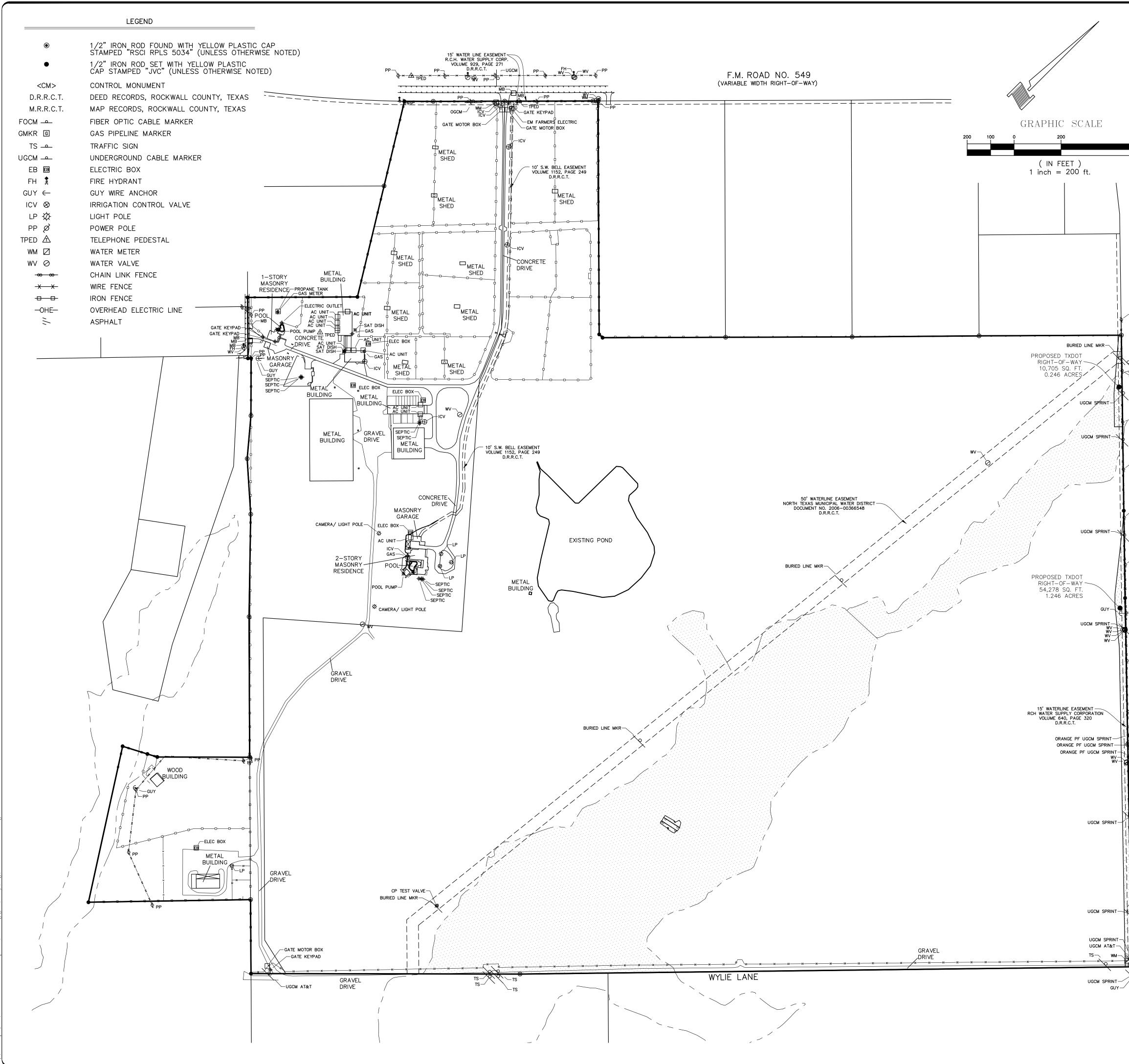
1/2" IRF

			TBPELS: Engineering Firm No. 11962	704 Central Parkway East Suite 1200 Plano, TX 75
				XAS J (
1 (LAND TITLE SURVEY	264.433 ACRES	W.W. FORD SURVEY, ABSTRACT NO. 80	TOWN OF ROCKWALL, ROCKWALL COUNTY, TEXAS
	YAN 09	S. F \$ \$ \$ \$ \$ \$ \$ \$ \$ \$ \$ \$ \$	F 7 F 7 F 7 F 7 F 7 F 7 F 7 F 7 F 7 F 7	

Y

 \cap

SCALE:	
1"=200' One Inch	
JVC No <u>2147</u>	
SHEET 1 OF 2	



civil 3d projects\ccd - corson cramer development\2147 - highgate\survev\dwg\2147-title-264.433ac.dwg

NOTES:

1. BASIS OF BEARINGS DERIVED FROM THE TEXAS STATE PLANE COORDINATE SYSTEM, NAD83, NORTH CENTRAL ZONE. DIRECTION FOR CONTROL ESTABLISHED THROUGH <CM1> AND <CM2> HAVING A BEARING AND DISTANCE OF S76'53'37"E, 4,347.44'.

2. THE SUBJECT TRACT LIES WITHIN ZONE X (UNSHADED), DEFINED AS "AREAS DETERMINED TO BE OUTSIDE THE 0.2% ANNUAL CHANCE FLOODPLAIN", ZONE A, DEFINED AS "SPECIAL FLOOD HAZARD AREAS (SFHAs) SUBJECT TO INUNDATION BY THE 1% ANNUAL CHANCE FLOOD – NO BASE FLOOD ELEVATIONS DETERMINED" AND ZONE AE, DEFINED AS "SPECIAL FLOOD HAZARD AREAS (SFHAs) SUBJECT TO INUNDATION BY THE 1% ANNUAL CHANCE FLOOD – BASE FLOOD ELEVATIONS DETERMINED" AS IDENTIFIED BY THE FEDERAL EMERGENCY MANAGEMENT AGENCY (FEMA), FLOOD INSURANCE RATE MAP (FIRM) AS SHOWN ON COMMUNITY PANEL NO. 48397C0110L, DATED SEPTEMBER 26, 2008 FOR ROCKWALL COUNTY, TEXAS AND INCORPORATED AREAS.

3. SURVEYOR ADDRESSED ONLY THOSE ITEMS LISTED IN OLD REPUBLIC NATIONAL TITLE INSURANCE COMPANY'S COMMITMENT FOR TITLE INSURANCE, G.F. NO. 782103508, EFFECTIVE DATE APRIL 13, 2022. NO FURTHER RESEARCH WAS PERFORMED BY SURVEYOR.

4. VISIBLE IMPROVEMENTS/UTILITIES WERE LOCATED WITH THIS SURVEY, NO SUBSURFACE PROBING, EXCAVATION OR EXPLORATION WAS PERFORMED FOR THIS SURVEY.

5. FENCES SHOWN HEREON ARE GRAPHIC ONLY AND MAY MEANDER BETWEEN MEASURED LOCATIONS.

6. THE ACREAGE TOTALS AS SHOWN HEREON ARE BASED ON THE MATHEMATICAL CLOSURE OF THE COURSES AND DISTANCES REFLECTED ON THIS SURVEY. THEY DO NOT INCLUDE THE TOLERANCES THAT MAY BE PRESENT DUE TO THE POSITIONAL ACCURACY OF THE BOUNDARY MONUMENTATION.

7. THIS SURVEY WAS PERFORMED EXCLUSIVELY FOR THE PARTIES CERTIFIED TO HEREON AND REMAINS THE PROPERTY OF THE SURVEYOR. THE UNAUTHORIZED USE OR REUSE OF THIS SURVEY WITHOUT THE EXPRESSED WRITTEN PERMISSION OF THE SURVEYOR IS NOT PERMITTED. THE USE OF THIS SURVEY BY ANYONE OTHER THAN THE CERTIFIED PARTIES OR FOR ANY UNINTENDED USE WILL REMOVE SURVEYOR FROM BURDEN OF ANY DAMAGES INCURRED.

8. THE TERM "CERTIFY" OR "CERTIFICATE" AS SHOWN AND USED HEREON INDICATES AN EXPRESSION OF PROFESSIONAL OPINION REGARDING THE FACTS OF THE SURVEY AND DOES NOT CONSTITUTE A WARRANTY OR GUARANTEE, EITHER EXPRESSED OR IMPLIED; AND IS EXCLUSIVELY TO THE PARTIES INVOLVED IN AND LIMITED TO THE TRANSACTION CLOSING AT THE TITLE COMPANY INDICATED HEREON.

SCHEDULE B NOTES:

10a. EASEMENT TO THE STATE OF TEXAS, RECORDED IN VOLUME 330, PAGE 558, DEED RECORDS, ROCKWALL COUNTY, TEXAS. (DESCRIPTION TOO VAGUE TO LOCATE)

10b. EASEMENT TO RCH WATER SUPPLY CORPORATION, RECORDED IN VOLUME 640, PAGE 320, DEED RECORDS, ROCKWALL COUNTY, TEXAS. (SUBJECT TO AND AFFECTS AS SHOWN ON SURVEY)

10c. EASEMENT TO RCH WATER SUPPLY CORPORATION, RECORDED IN VOLUME 640, PAGE 323, DEED RECORDS, ROCKWALL COUNTY, TEXAS. (DOES NOT AFFECT SUBJECT TRACT)10d. EASEMENT TO RCH WATER SUPPLY CORPORATION, RECORDED IN VOLUME 929, PAGE 271, DEED

RECORDS, ROCKWALL COUNTY, TEXAS. (SUBJECT TO AND AFFECTS AS SHOWN ON SURVEY) 10e. EASEMENT TO SOUTHWESTERN BELL TELEPHONE COMPANY, RECORDED IN VOLUME 1152, PAGE 249, DEED RECORDS, ROCKWALL COUNTY, TEXAS. (SUBJECT TO AND AFFECTS AS SHOWN ON SURVEY) 10f. EASEMENT TO FARMERS ELECTRIC COOPERATIVE, INC., RECORDED IN VOLUME 1742, PAGE 154, DEED RECORDS, ROCKWALL COUNTY, TEXAS. (SUBJECT TO – 20' EASEMENT – NO DEFINED LOCATION IN DOCUMENT)

10g. EASEMENT TO FARMERS ELECTRIC COOPERATIVE, INC., RECORDED IN VOLUME 1742, PAGE 221, DEED RECORDS, ROCKWALL COUNTY, TEXAS. (SUBJECT TO - 20' EASEMENT - NO DEFINED LOCATION IN DOCUMENT)

10h. EASEMENT TO FARMERS ELECTRIC COOPERATIVE, INC., RECORDED IN VOLUME 1742, PAGE 242, DEED RECORDS, ROCKWALL COUNTY, TEXAS. (SUBJECT TO - 20' EASEMENT - NO DEFINED LOCATION IN DOCUMENT)

10i. EASEMENT TO FARMERS ELECTRIC COOPERATIVE, INC., RECORDED IN VOLUME 2753, PAGE 210, DEED RECORDS, ROCKWALL COUNTY, TEXAS. (DESCRIPTION TOO VAGUE TO LOCATE)
10j. EASEMENT AND RIGHT-OF-WAY TO NORTH TEXAS MUNICIPAL WATER DISTRICT, RECORDED IN DOCUMENT NO. 2006-00366548, DEED RECORDS, ROCKWALL COUNTY, TEXAS. (SUBJECT TO AND AFFECTS AS SHOWN ON SURVEY)

10k. THE EXISTENCE OF AN ON-SITE SEWAGE FACILITY (OSSF), AS EVIDENCED BY THE AFFIDAVIT TO THE PUBLIC RECORDED IN VOLUME 1053, PAGE 187, DEED RECORDS, ROCKWALL COUNTY, TEXAS. (SUBJECT TO)

10I. THE EXISTENCE OF AN ON-SITE SEWAGE FACILITY (OSSF), AS EVIDENCED BY THE AFFIDAVIT TO THE PUBLIC RECORDED IN VOLUME 1086, PAGE 53, DEED RECORDS, ROCKWALL COUNTY, TEXAS. (SUBJECT TO)

10m. THE EXISTENCE OF AN ON-SITE SEWAGE FACILITY (OSSF), AS EVIDENCED BY THE AFFIDAVIT TO THE PUBLIC RECORDED IN VOLUME 2108, PAGE 212, DEED RECORDS, ROCKWALL COUNTY, TEXAS. (SUBJECT TO)

SURVEYOR'S CERTIFICATE:

-LCONC P

GRAVEL

DRIVE

To C AND C LAND, LLC; ROCKWALL HIGHGATE, LTD.; NATIONAL TITLE GROUP, LLC; and OLD REPUBLIC NATIONAL TITLE INSURANCE COMPANY:

I, Ryan S. Reynolds, a Registered Professional Land Surveyor in the State Of Texas, do hereby certify that this plat is based on an actual on the ground survey made under my direct supervision and all corners are monumented as shown hereon. Except as shown, there are no visible encroachments, conflicts or protrusions apparent on the ground.

PRELIMINARY, THIS DOCUMENT SHALL NOT BE RECORDED FOR ANY PURPOSE AND SHALL NOT BE USED OR VIEWED OR RELIED UPON AS A FINAL SURVEY DOCUMENT.

RYAN S. REYNOLDS REGISTERED PROFESSIONAL LAND SURVEYOR NO. 6385

SURVEYED ON THE GROUND: SEPTEMBER 13, 2022

GROSS ACRES	264.433 ACRES	
PROPOSED TXDOT		
RIGHT-OF-WAY	1.492 ACRES	
NET ACRES	262.941 ACRES	

> Ζ ____ 0 S \Box N Т \Box TEXAS ¥. AND TITLE SURVEY 264.433 ACRES D SURVEY, ABSTRACT NO. 8 VALL, ROCKWALL COUNTY LAND FORD OCKW. W.W. F Of RO

09/22/2022

1"=200' One Inch

JVC No <u>2147</u>

SHEET <u>2</u> OF <u>2</u>

SCALE:

0



CITY OF ROCKWALL

PLANNING AND ZONING COMMISION CASE MEMO

PLANNING AND ZONING DEPARTMENT 385 S. GOLIAD STREET • ROCKWALL, TX 75087 PHONE: (972) 771-7745 • EMAIL: PLANNING@ROCKWALL.COM

TO:	Planning and Zoning Commission
DATE:	January 14, 2025
APPLICANT:	Brian Cramer; CCD – Rockwall, LLC
CASE NUMBER:	P2024-043; Master Plat for the Southside Hills Subdivision

SUMMARY

Consider a request by Brian Cramer of CCD – Rockwall, LLC for the approval of a <u>Master Plat</u> for the Southside Hills Subdivision consisting of 384 single-family residential lots on a 262.94-acre tract of land identified as Tracts 17-13, 17-14, 17-15, 17-16, & 40-8 of the W. W. Ford Survey, Abstract No. 80, City of Rockwall, Rockwall County, Texas, zoned Planned Development District 99 (PD-99) for Single-Family 10 (SF-10) and limited General Retail (GR) District land uses, located on the east side of SH-205 [S. Goliad Street] south of the intersection of SH-205 and FM-549, and take any action necessary.

PLAT INFORMATION

- Purpose. The applicant is requesting approval of a <u>Master Plat</u> for the Southside Hills Subdivision. The Southside Subdivision will be constructed in three (3) phases (*i.e. two* [2] residential phases and one [1] commercial phase) that will consist of 384 single-family residential lots, two (2) commercial lots, ten (10) open space lots, and one (1) amenity center. Based on the proposed <u>Master Plat</u>, Phase 1 will consist of 284 single-family lots, the amenity center, and a 11.60-acre public park. Phase 2 will contain the remaining 100 single-family lots, and Phase 3 will consist of the commercial lots. In addition, the <u>Master Plat</u> indicates the trail locations and the open space lots for the proposed subdivision. Staff should note that in conjunction with the submittal of this <u>Master Plat</u>, the applicant has also submitted a Preliminary Plat [Case No. P2024-042] for the Southside Hills Subdivision.
- Background. The subject property is a 264.51-acre tract of land that was annexed into the City on November 4, 2010 by Ordinance No. 10-27 [Case No. A2010-001]. At the time of annexation, the subject property was zoned as an Agricultural (AG) District. According to the Rockwall Central Appraisal District (RCAD), there is an existing 8,567 SF single-family home, a 1,568 SF mobile home, a 61,200 SF metal building, and various other commercial buildings currently situated on the property. On December 18, 2021, the applicant -- Brian Cramer of Corson Cramer Development -- submitted an application requesting to change the zoning [Case No. Z2021-057] of the subject property from an Agricultural (AG) District to a Planned Development District for Single-Family 10 (SF-10) and limited Commercial (C) District land uses, which was ultimately withdrawn. Following this submittal, the applicant submitted a subsequent application on May 20, 2022. This application was requesting to change the zoning [Case No. Z2022-028] of the subject property from an Agricultural (AG) District to a Planned Development District for Single-Family 10 (SF-10) and limited Commercial (C) District land uses. The applicant also withdrew this request on June 20, 2022. The applicant submitted a third and final zoning request [Case No. Z2022-039] to change the zoning on the subject property from Agricultural (AG) District for Single-Family 10 (SF-10) and limited Commercial (C) District to a Planned Development District for Single-Family 10 (SF-10) and limited a third and final zoning request [Case No. Z2022-039] to change the zoning on the subject property from Agricultural (AG) District to a Planned Development District for Single-Family 10 (SF-10) and limited Commercial (C) District to a Planned Development District for Single-Family 10 (SF-10) and limited Commercial (AG) District to a Planned Development District for Single-Family 10 (SF-10) and limited Commercial (C) District to a Planned Development District for Single-Family 10 (SF-10) and limit
- Parks Board. Per the zoning ordinance for Planned Development District 99 (PD-99) [Ordinance No. 22-51], the Southside Hills Subdivision is not required to pay pro-rata equipment fees or cash-in-lieu of land fees; however, a fully amenitized 11.60-acre park must be developed and dedicated to the City of Rockwall. In addition, all improvements will need to be approved and accepted by the Parks and Recreation Board after being reviewed and recommended by the Director of Parks and Recreation. Normally the park improvements would be approved at the time of Master Plat; however, at the January 7, 2025 Parks Board meeting, the Board agreed to delay the approval of the park improvements until the PD Site Plan.

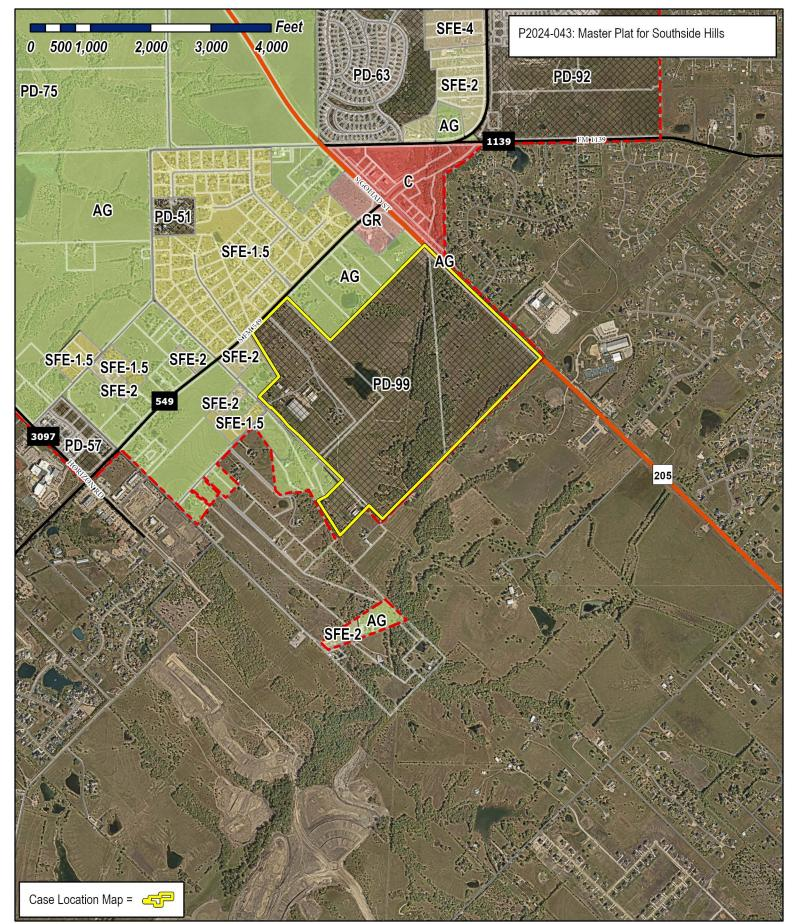
- Conformance to the Subdivision Ordinance. The surveyor has completed the majority of the technical revisions requested by staff, and this plat -- conforming to the requirements for plats as stipulated by the Chapter 38, Subdivisions, of the Municipal Code of Ordinances -- is recommended for conditional approval pending the completion of final technical modifications and submittal requirements.
- Conditional Approval. Conditional approval of this <u>Master Plat</u> by the City Council shall constitute approval subject to the conditions stipulated in the Conditions of Approval section below.

CONDITIONS OF APPROVAL

If the Planning and Zoning Commission chooses to recommend approval of the <u>Master Plat</u> for the Southside Hills Subdivision staff would propose the following conditions of approval:

- (1) All technical comments from the Engineering, Planning and Fire Departments shall be addressed prior to the filing of this <u>Master Plat</u>; and,
- (2) The Parks and Open Space Master Plan for the Southside Hills Subdivision shall be provided at the time of PD Site Plan; and,
- (3) Any construction resulting from the approval of this <u>Master Plat</u> shall conform to the requirements set forth by the Unified Development Code (UDC), the International Building Code (IBC), the Rockwall Municipal Code of Ordinances, city adopted engineering and fire codes and with all other applicable regulatory requirements administered and/or enforced by the state and federal government.

	DEVELOPMENT APP City of Rockwall Planning and Zoning Departr 385 S. Goliad Street Rockwall, Texas 75087			PLAN <u>NOTE</u> CITY SIGNI DIREC	FF USE ONLY INING & ZONING CASE NO. E: THE APPLICATION IS NOT CONSI UNTIL THE PLANNING DIRECTOR A IED BELOW. CTOR OF PLANNING: ENGINEER:	
PLEASE CHECK THE AP	PROPRIATE BOX BELOW TO INDICATE THE	TYPE OF D	EVELOPMENT	T REG	QUEST [SELECT ONLY ONE BO)	<i>K]</i> :
PRELIMINARY PLA FINAL PLAT (\$300. REPLAT (\$300.00 - AMENDING OR MI	00.00 + \$15.00 ACRE) ¹ \T (\$200.00 + \$15.00 ACRE) ¹ 00 + \$20.00 ACRE) ¹ + \$20.00 ACRE) ¹		ZONING SPECIFI PD DEV OTHER AP TREE R	CHA IC US ELOF PLIC	CATION FEES: ANGE (\$200.00 + \$15.00 ACRE) ¹ SE PERMIT (\$200.00 + \$15.00 AC PMENT PLANS (\$200.00 + \$15.00 CATION FEES: VAL (\$75.00) REQUEST/SPECIAL EXCEPTIONS) AČRE) ¹
SITE PLAN APPLICA SITE PLAN (\$250.0 AMENDED SITE PL		10.00)	PER ACRE AMO 2: A \$1,000.00	DUNT. FEE V	HE FEE, PLEASE USE THE EXACT ACREA(FOR REQUESTS ON LESS THAN ONE ACR WILL BE ADDED TO THE APPLICATION F ICTION WITHOUT OR NOT IN COMPLIANC	E, ROUND UP TO ONE (1) ACRE.
PROPERTY INFOR	MATION [PLEASE PRINT]					
ADDRESS	5565 Hwy FM 549, Rockwall, T	X				
SUBDIVISION					LOT	BLOCK
GENERAL LOCATION	West of SH 205 & South of FM 5	49				
ZONING, SITE PLA	N AND PLATTING INFORMATION	PLEASE PR	RINT]			
CURRENT ZONING	PD-99		CURRENT	USE	Ag	
PROPOSED ZONING			PROPOSED	USE	Single Family & Co	ommercial
ACREAGE	262.94 Ac.	JRRENT]	0		LOTS [PROPOSED]	384 SF, 10 OS, 1 AC
	LATS: BY CHECKING THIS BOX YOU ACKNOW PROVAL PROCESS, AND FAILURE TO ADDRESS IAL OF YOUR CASE.					
OWNER/APPLICAN	IT/AGENT INFORMATION [PLEASE F	PRINT/CHECK	THE PRIMARY	CON	ITACT/ORIGINAL SIGNATURES ARE	REQUIRED]
OWNER				NT	CCD-Rockwall,	LLC
CONTACT PERSON		со	NTACT PERS	ON	Brian Grama	
ADDRESS			ADDRE	SS ,	4925 Greenville,	Ave #604
CITY, STATE & ZIP		Cl	TY, STATE & 2	ZIP	Dallas, TX 750 214.734.5924	87 75206
PHONE						
E-MAIL			E-M	AIL	Blramer OCG	DEVTX.COM
	TION [REQUIRED] SNED AUTHORITY, ON THIS DAY PERSONALLY A ON THIS APPLICATION TO BE TRUE AND CERTI			14	inter [owner]	FTHE UNDERSIGNED, WHO
S 4,044 . 10	A THE OWNERFOR THE PURPOSE OF THIS APPLIC TO COVER THE COST OF THIS APPLIC 2022 BY SIGNING THIS APPLICATIO VITHIN THIS APPLICATION TO THE PUBLIC. THI I WITH THIS APPLICATION, IF SUCH REPRODUCTIO	ATION, HAS BE DN, I AGREE TH E CITY IS ALS	EN PAID TO THE HAT THE CITY O SO AUTHORIZED	e City of Ro o And	Y OF ROCKWALL ON THIS THE CKWALL (I.E. "CITY") IS AUTHORIZED D PERMITTED TO REPRODUCE ANY	DAY OF AND PERMITTED TO PROVIDE COPYRIGHTED INFORMATION
	D SEAL OF OFFICE ON THIS THE 13 DAY OF	Becam	<u>5</u> , 2	20	- My	JASON WIGHT Notary ID # 132617453 cpires August 11, 2028
NOTARY PUBLIC IN AND FO	R THE STATE OF TEXAS	1A			MY COMMISSION EXPIRE	5
DEVE	LOPMENT APPLICATION - CIT OF ROCKUM	• 385 SOUTH	I GOLIAD STRE	ET +)	ROCKWALL, TX 75087 * [P] (972) ;	771-7745

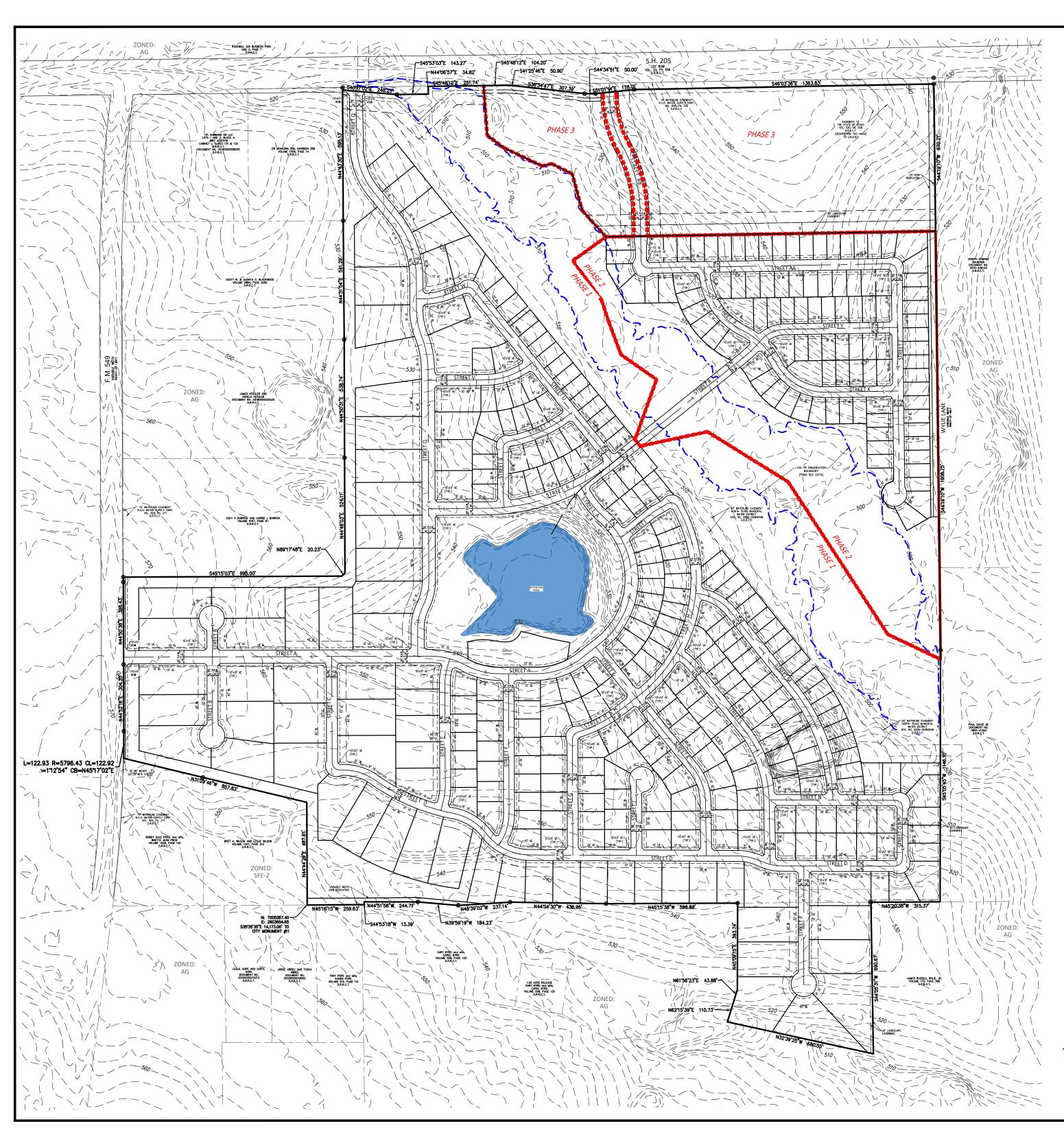




City of Rockwall Planning & Zoning Department 385 S. Goliad Street Rockwall, Texas 75087 (P): (972) 771-7745 (W): www.rockwall.com

The City of Rockwall GIS maps are continually under development and therefore subject to change without notice. While we endeavor to provide timely and accurate information, we make no guarantees. The City of Rockwall makes no warranty, express or implied, including warranties of merchantability and fitness for a particular purpose. Use of the information is the sole responsibility of the user.



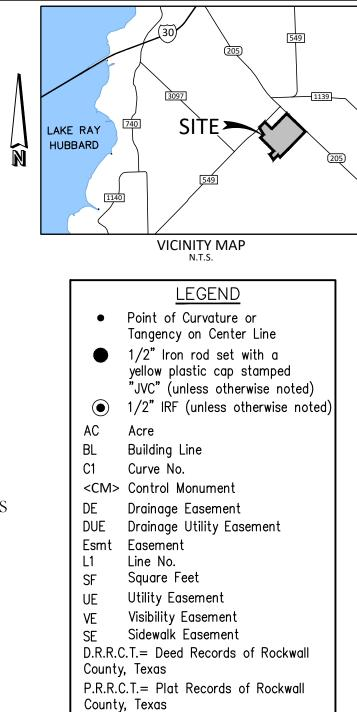


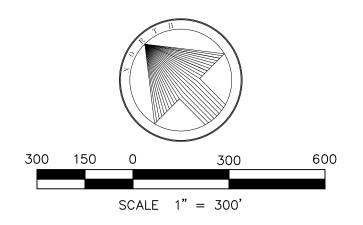
ACRES **OPEN SPACE** FLOOD PLAIN 29.4 OTHER 44.4 TOTAL 73.8 **OPEN SPACE RATIO*** [(29.4/2) + 44.4] / 262.94 =22.4% *ASSUMING HALF OF FLOODPLAIN

GROSS LOT DENSITY = 1.46 UNITS/ACRES

GENERAL NOTES:

- 1. OPEN SPACE LOTS SHALL BE MAINTAINED BY THE HOA.
- 2. THE PROPOSED SUBDIVISION WILL BE SERVED BY WATER, WASTEWATER, ROADWAY & DRAINAGE AS FOLLOWS:
- 2.1. WATER CONNECTIONS TO EXISTING WATER LINES
- ON FM 549 & SH 205 2.2. WASTEWATER - CONSTRUCTION OF ONSITE LIFT STATION AND FORCE MAIN TO EXISTING GRAVITY WASTEWATER LINE ON FM 549
- 2.3. ROADWAY CONNECTIONS TO EXISTING ROADWAYS
- FM 549 & SH 205 2.4. DRAINAGE - DRAINAGE TO LONG BRANCH CREEK





MASTER PLAT SOUTHSIDE HILLS

BEING

384 SINGLE FAMILY LOTS, 2 COMMERCIAL LOTS, 10 OPEN SPACES & 1 AMENITY CENTER 262.94 ACRES OR 11,453,704.24 SQ. FT. SITUATED WITHIN W.W. FORD SURVEY, ABSTRACT NO. 80 CITY OF ROCKWALL, ROCKWALL COUNTY, TEXAS P2024-XXX

December 6, 2024

EXIST. ZONING: PD-99 LAND USE: SF



Owner: Rockwall Highgate, Ltd. 13155 Noel Rd., Ste 900 Dallas, Texas 75240 Phone: 214-566-8699

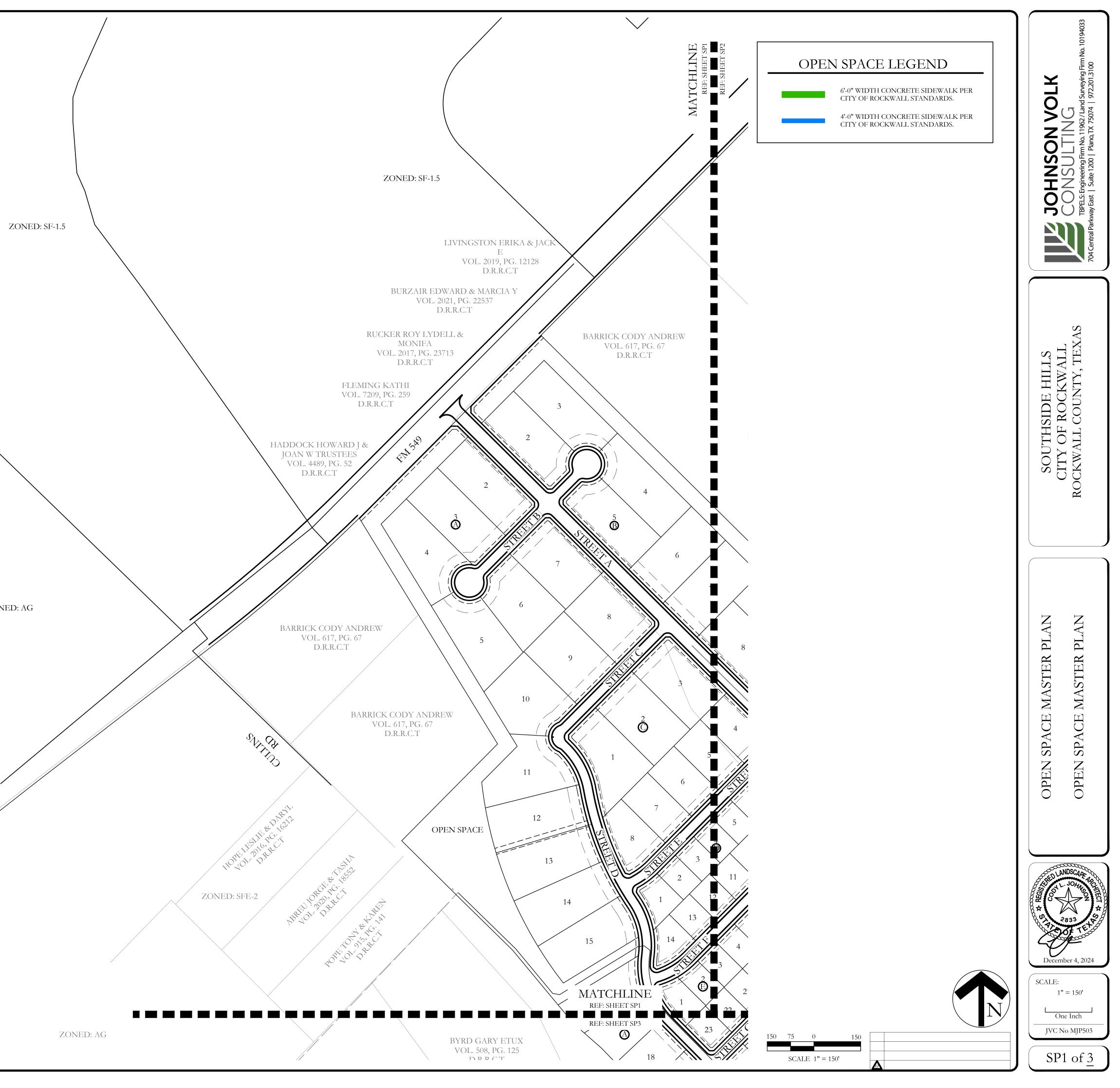
Applicant: Corson Cramer Development 4925 Greenville Ave, Ste. 604 Dallas, Texas 75206 Phone: 214-734-5924

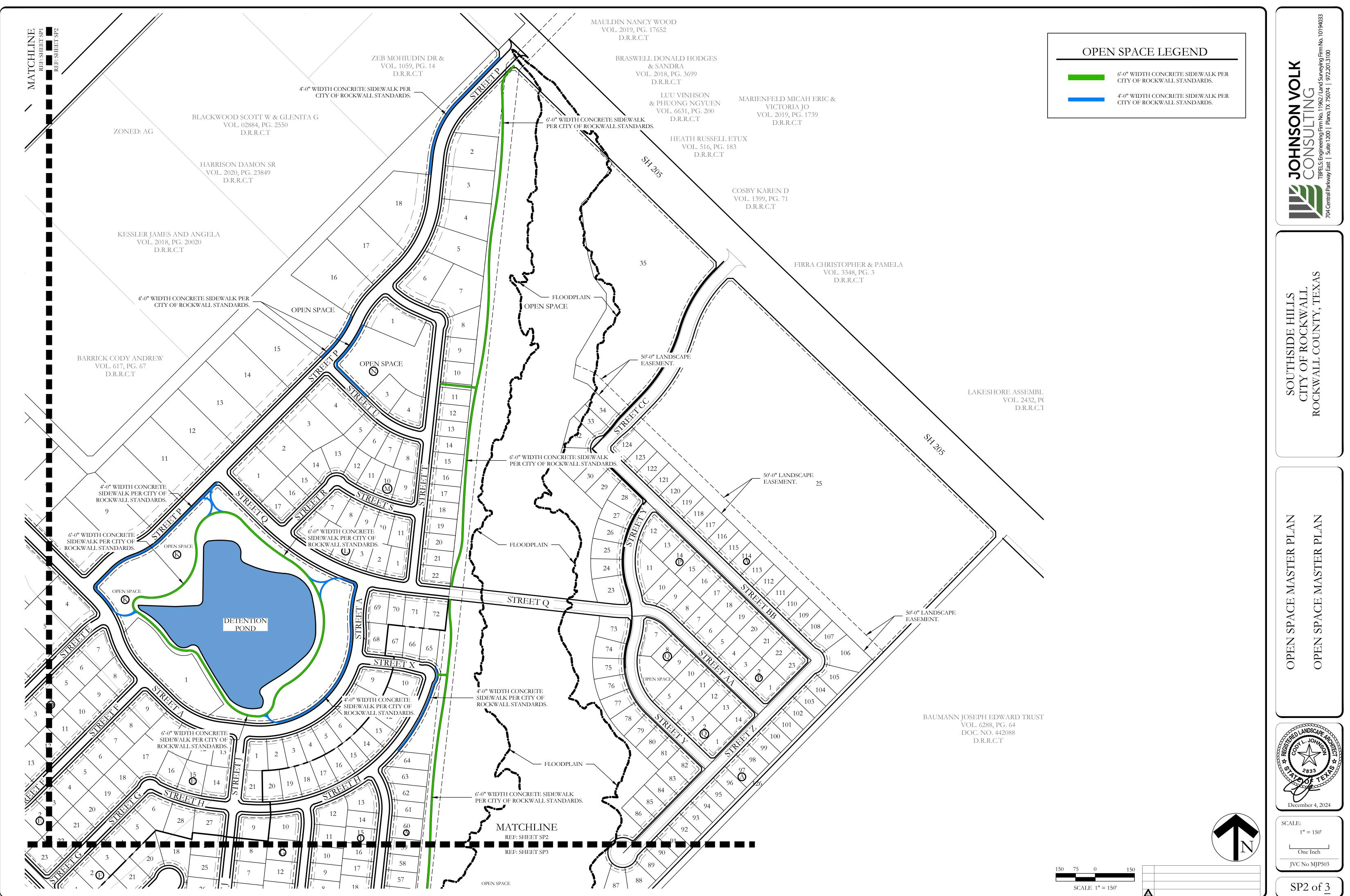
Engineer/Surveyor: Johnson Volk Consulting, Inc. 704 Central Parkway East, Suite. 1200 Plano, Texas 75074 Phone: 972-201-3100 Contact: Tom Dayton, PE



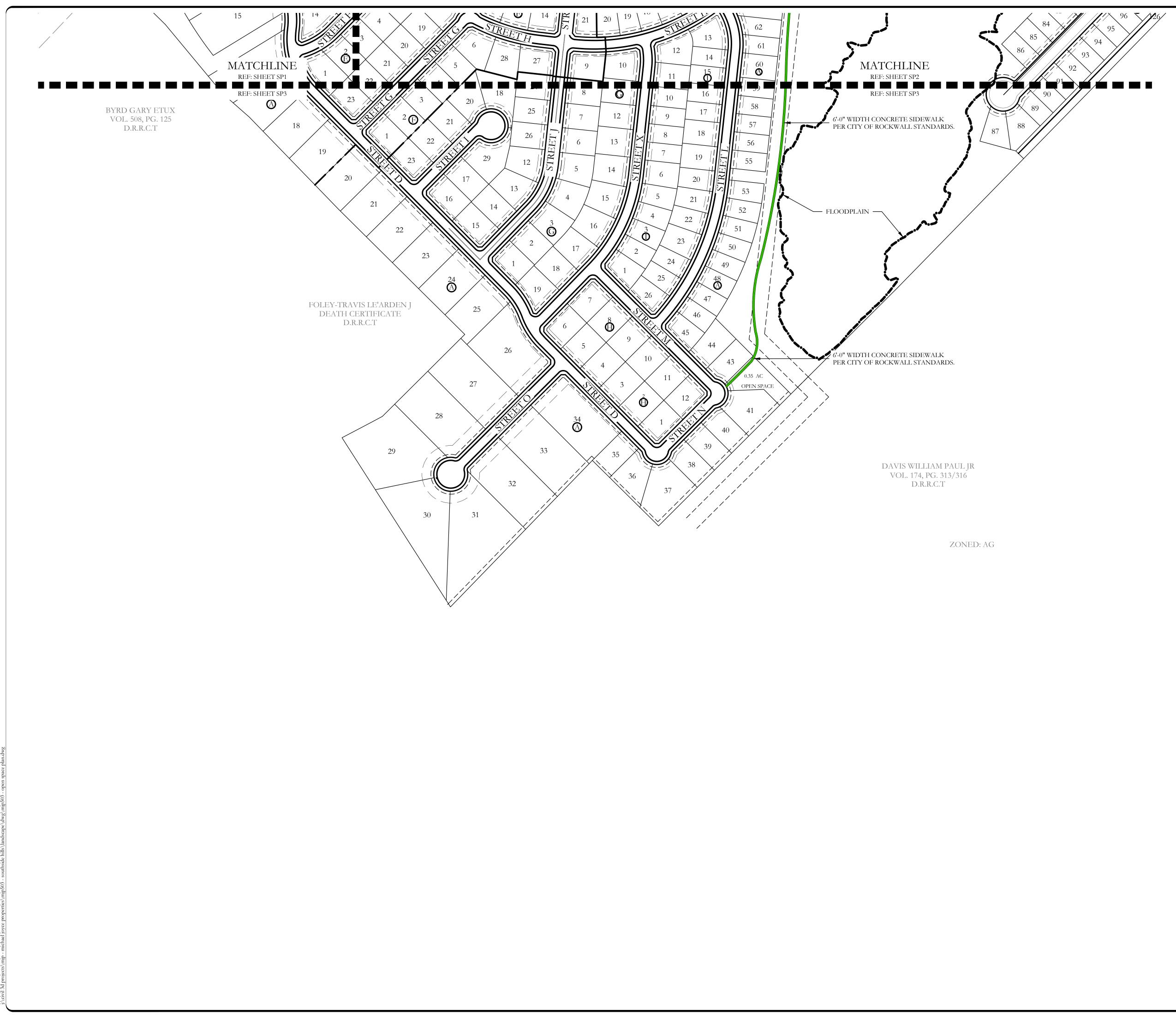
ZONED: AG


ZONED: AG

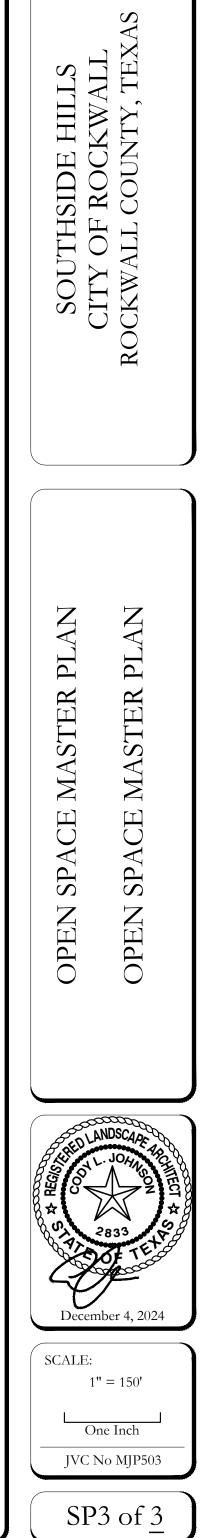




ivil 3d projects\mip - michael joyce properties\mjp503 - southside hills\landscape\dwg\mjp503 - open space plan.dwg







8

N

N	

150	75	0	150
	SCA	LE $1'' = 150$) '



CITY OF ROCKWALL

PLANNING AND ZONING COMMISSION CASE MEMO

PLANNING AND ZONING DEPARTMENT 385 S. GOLIAD STREET • ROCKWALL, TX 75087 PHONE: (972) 771-7745 • EMAIL: PLANNING@ROCKWALL.COM

TO:	Planning and Zoning Commission
DATE:	January 14, 2025
APPLICANT:	Adam Buczek; Skorburg Company
CASE NUMBER:	Z2024-061; Zoning Change (AG to PD) for Erwin Farms

SUMMARY

Hold a public hearing to discuss and consider a request by Adam Buczek of the Skorburg Company on behalf of Dr. Karl Erwin of the Estate of Karl W. Erwin for the approval of a <u>Zoning Change</u> from an Agricultural (AG) District to a Planned Development District for Single-Family 10 (SF-10) District land uses on a 101.43-acre tract of land identified as Tract 4 of the J. M. Gass Survey, Abstract No. 88, City of Rockwall, Rockwall County, Texas zoned Agricultural (AG) District, generally located on the southside of North Country Lane east of the intersection of North Country Lane and FM-1141, and take any action necessary.

BACKGROUND

The subject property was annexed on August 30, 1999 by *Ordinance No.* 99-33 [*Case No.* A1999-001]. At the time of annexation, the subject property was zoned Agricultural (AG) District. According to the Rockwall Central Appraisal District (RCAD), currently situated on the subject property is: [1] a 3,200 SF single-family home, [2] a 720 SF attached carport, [3] a 2,025 SF barn, and [4] a 1,320 SF barn. The two (2) barns were constructed in 1960. The single-family home and attached carport were constructed in 1985. Beyond these structures, the subject property has remained largely undeveloped and the zoning designation has not changed since annexation.

<u>PURPOSE</u>

On December 13, 2024, the applicant -- Adam Buczek of the Skorburg Company -- submitted an application requesting to change the zoning of the subject property from an Agricultural (AG) District to a Planned Development District for Single-Family 10 (SF-10) District land uses. Specifically, the applicant is proposing to entitle the subject property for a 210-lot single-family, residential subdivision that will consist of five (5) lot sizes (*i.e.* [A] 97, 72' x 120' lots; [B] 75, 82' x 120' lots; [C] 3, 100' x 120' lots, [D] 27, 100' x 150' lots; and [E] 1, 2-acre lot).

ADJACENT LAND USES AND ACCESS

The subject property is generally located on the southside of North Country Lane, east of the intersection of North Country Lane and FM-1141. The land uses adjacent to the subject property are as follows:

- <u>North</u>: Directly north of the subject property is North Country Lane, which is identified as an M4U (*i.e. major collector, four* [4] lane, undivided roadway) on the Master Thoroughfare Plan contained in the OURHometown Vision 2040 Comprehensive Plan. Beyond that is Nelson Lakes Subdivision, which consists of 262 single-family residential lots on 120.90-acres. This subdivision was filed with Rockwall Country on February 28, 2023, and is zoned Planned Development District 90 (PD-90) for Single-Family 10 (SF-10) District land uses. Beyond this is FM-552, which is identified as an A4D (*i.e. arterial, four* [4] lane, divided roadway) on the Master Thoroughfare Plan contained in the OURHometown Vision 2040 Comprehensive Plan.
- <u>South</u>: Directly south of the subject property is Clem Road, which is identified as a *Minor Collector* on the on the Master Thoroughfare Plan contained in the OURHometown Vision 2040 Comprehensive Plan. Beyond that is Winding Creek Subdivision, which consists of 138 single-family residential lots on 78.83-acres. This subdivision was filed with Rockwall County on January 10, 2024, and is zoned Planned Development District 91 (PD-91) for Single-Family 16

(SF-16) District land uses. Beyond this is Maytona Ranch Estates, which consists of 19 single-family residential lots on 15.50-acres. This subdivision was filed with Rockwall County on September 26, 1983 before annexation into the city, and is currently zoned Agriculture (AG) District.

- *East*: Directly east of the subject property are: [1] 12 residential lots, zoned Single-Family 16 (SF-16) District, that are in the Northcrest Estates, Phase 2 Addition; [2] three (3) residential lots, zoned Planned Development District 72 (PD-72) for Single-Family Estate 1.5 (SFE-1.5) District land uses, that are in the Watson Estates Addition; [3] six (6) residential lots, zoned Single-Family 1 (SF-1), Single-Family Estate 1.5 (SFE-1.5) and Single-Family Estates 4.0 (SFE-4.0) Districts, that are in the Mustang Acres Addition; [4] one (1) residential lots, zoned Single-Family 1 (SF-1) District, that is in the Blueberry Hill Estates Addition; and [5] nine (9) residential lots, zoned Agricultural (AG), Single-Family Estate 1.5 (SFE-1.5), Single-Family Estate 2.0 (SFE-2.0), Single-Family Estate 4.0 (SFE-4.0) Districts, that are unplatted. Beyond this is Stodghill Road [*FM-3549*], which is identified as an A4D (*i.e. arterial, four [4] lane, divided roadway*) on the Master Thoroughfare Plan contained in the OURHometown Vision 2040 Comprehensive Plan.
- <u>West</u>: Directly west of the subject property is a two (2) acre tract of land (*i.e. Tract 14-10, Abstract No. 88, of the J.M Gass Survey*) owned by the City of Rockwall and developed with the North Country Water Tower. Beyond this is a 46.267-acre tract of land (*i.e. Tract 14, Abstract No. 88, of the J.M. Gass Survey*) owned by the City of Rockwall and dedicated as Alma Williams Park.

MAP 1: LOCATION MAP YELLOW: SUBJECT PROPERTY



CHARACTERISTICS OF THE REQUEST

The applicant has submitted a concept plan and development standards for the proposed residential subdivision. The concept plan shows that the 101.43-acre subject property will consist of 203 residential lots. These lots will consist of five (5) lot sizes (*i.e.* [A] 97, 72' x 120' lots; [B] 75, 82' x 120' lots; [C] 3, 100' x 120' lots, [D] 27, 100' x 150' lots; and [E] 1, 2-acre lot). This translates to a gross density of 2.00 dwelling units per gross acre (*i.e.* 203 lots/101.43-acres = 2.00 dwelling units per gross acre). The minimum dwelling unit size (*i.e. air-condition space*) will be 2,800 SF for all homes within the development. With

regard to the proposed housing product, staff has incorporated anti-monotony and masonry standards into the proposed Planned Development District ordinance. Specifically, the ordinance will require a minimum of 100% masonry, and the homes will be subject to the City's upgraded anti-monotony standards; however, the Planned Development District ordinance will also incorporate provisions that allow up to 50.00% cementitious fiberboard utilized in a horizontal lap-siding, *board-and-batten* siding, or decorative pattern to allow a variation of materials throughout the subdivision.

The following are some of the examples provided by the applicant of cementitious fiberboard that are contained within the Planned Development District ordinance:





Looking at the garage orientation proposed for the development, the applicant is requesting to allow a total of 20.00% of the *Type 'A' Lots (i.e. 19 lots or 9.36% of all the garages)* to be orientated toward the street in a *Flat Front Entry* garage configuration; however, the applicant is proposing to require a 25-foot front yard building setback for all garages oriented in a *Flat Front Entry* garage configuration or *Recessed Entry* configuration (*i.e. where the garage door is situated a minimum of 20-feet behind the front façade*). In addition, the applicant is proposing to incorporate upgraded finishes on all garage doors that include: [1] coach lighting, [2] decorative wood doors or wood overlays on insulated metal doors, and [3] driveways that are constructed with ornamental stamped concrete brick paver, stained finish, or salt finished. The following are some of the examples of the upgrades required in the Planned Development District ordinance:



FIGURE 2. EXAMPLE OF COACH LIGHTING

FIGURE 3: EXAMPLES OF UPGRADED OR ENHANCED FINISHES









DIVIDED BAYS

FIGURE 4: EXAMPLES OF UPGRADED GARAGES



The proposed subdivision will be subject to the land uses and density and dimensional requirements stipulated for properties within a Single-Family 10 (SF-10) District unless otherwise specified in the Planned Development District ordinance. The following is a summary of the lot composition and density and dimensional standards contained in the proposed Planned Development District ordinance:

TABLE 1: LOT COMPOSITION

Lot Type	Minimum Lot Size (FT)	Minimum Lot Size (SF)	Dwelling Units (#)	Dwelling Units (%)
А	72' x 120'	8,640 SF	97	47.78%
В	82' x 125'	9,840 SF	75	36.95%
С	100' x 120'	12,000 SF	3	01.48%
D	100' x 150'	15,000 SF	27	13.30%
Е	250' x 250'	87,120 SF	1	00.49%

Maximum Permitte	ed Units:	203		100.00	%
TABLE 2: LOT DIMENSIONAL REQUIREMENTS					
Lot Type (see Concept Plan) ►	А	В	С	D	E
MINIMUM LOT WIDTH ⁽¹⁾	72'	82'	100'	100'	250'
MINIMUM LOT DEPTH	120'	120'	120'	150'	250'
MINIMUM LOT AREA	8,640 SF	9,840 SF	12,000 SF	15,000 SF	87,120 SF
MINIMUM FRONT YARD SETBACK ^{(2), (5)} & (6)	20'	20'	20'	20'	20'
MINIMUM SIDE YARD SETBACK	6'	6'	6'	6'	6'
MINIMUM SIDE YARD SETBACK ADJACENT TO A STREET ^{(2), (5), & (7)}	20'	20'	20'	20'	20'
MINIMUM LENGTH OF DRIVEWAY PAVEMENT	25'	25'	25'	25'	25'
MAXIMUM HEIGHT ⁽³⁾	36'	36'	36'	36'	36'
MINIMUM REAR YARD SETBACK (4)	10'	10'	10'	10'	10'
MINIMUM AREA/DWELLING UNIT (SF) ⁽⁸⁾	2,800 SF	2,800 SF	2,800 SF	2,800 SF	2,800 SF
MAXIMUM LOT COVERAGE	65%	65%	65%	65%	65%

GENERAL NOTES:

1: Lots fronting onto curvilinear streets, cul-de-sacs and eyebrows may have the front lot width reduced by 20% as measured at the Front Yard Building Setback. Additionally, the lot depth on lots fronting onto curvilinear streets, cul-de-sacs and eyebrows may be reduced by up to ten (10) percent, but shall meet the minimum lot size for each lot type referenced in Table 1.

²: The location of the *Front Yard Building Setback* as measured from the front property line.

³: The Maximum Height shall be measured to the eave or top plate (whichever is greater) of the single-family home.

4: The location of the Rear Yard Building Setback as measured from the rear property line.

5: Sunrooms, porches, stoops, bay windows, balconies, masonry clad chimneys, eaves and similar architectural features may encroach beyond the Front Yard Building Setback by up to ten (10) feet for any property; however, the encroachment shall not exceed five (5) feet on Side Yard Setbacks. A sunroom is an enclosed room no more than 15-feet in width that has glass on at least 50% of each of the encroaching faces.

6: Type 'A' Lots that incorporate a flat-front entry garage configuration shall be required to have a minimum setback of 25-feet. In addition, no more than 20.00% (i.e. 21 lots) of the Type 'A' Lots may have a flat-front entry garage configuration.

7: All Corner Lots that back to a lot that fronts onto the same street that the Corner Lot sides to (i.e. a Keystone Lot), shall have a side setback that is equal to the front setback of the fronting lot. In addition, no solid fence shall be situated within this setback.

8: Air-Conditioned Space.

The proposed concept plan shows that the development will consist of a total of 29.15-acres open space that includes 14.92acres of private open space, and 15.97-acres of floodplain. This translates to an open space percentage of 22.40% (*i.e.* 15.66acres of floodplain/2 + 14.92 = 22.40%). In addition, the applicant has incorporated an eight (8) foot trail along N. County Lane, Clem Road, and adjacent to Alma Williams Park and the floodplain. The applicant has also incorporated an eight (8) foot walking trail throughout the subdivision.

INFRASTRUCTURE

Based on the applicant's concept plan and the proposed density, the following infrastructure is required to be constructed to provide adequate public services for the proposed development:

- (1) <u>Roadways</u>. All residential streets are required to be constructed to an R2 (*i.e. residential, two* [2] lane, undivided roadway) standard, which is a 29-foot back-to-back concrete street centered within a 50-foot right-of-way with a minimum five (5) foot concrete sidewalk on either side of the street. Each parallel parking space shall be a minimum of 22-feet in length and nine (9) feet in width and shall be the responsibility of the Homeowner's Association (HOA) to repair and/or replace. With regard to the Master Thoroughfare Plan contained in the OURHometown Vision 2040 Comprehensive Plan, the applicant will be required to construct the following:
 - (a) <u>North Country Lane</u>. North Country Lane is identified as an M4U (*i.e. major collector, four [4] lane, undivided roadway*), which requires a minimum of a 65-foot right-of-way with a 45-foot *back-to-back* concrete street centered within the right-of-way. This means the applicant will be required to dedicate the remaining right-of-way to ensure that the full right-of-way width of 65-feet is provided, and construct a minimum of 24-feet of paving.
 - (b) <u>Clem Road.</u> Clem Road is identified as a *Minor Collector*, which requires a 60-foot right-of-way with 41-foot *back-to-back* concrete street centered in the right-of-way. This means the applicant will be required to dedicate the remaining

right-of-way to ensure that the full right-of-way width of 60-feet is provided, and construct a minimum of 24-feet of paving.

All of these streets are required to be curb and gutter, and any medians are required to be curbed with the streets draining away from the medians. In addition to these roadways, the applicant will be required to perform a Traffic Impact Analysis (TIA) that is prepared in accordance with the requirements of the Engineering Department's *Design and Construction Manual*.

- (2) <u>Water</u>. The applicant shall submit an Infrastructure Study to the City's water/wastewater consultant. At a minimum, the applicant will be required to loop an eight (8) inch water line through the property, and install a minimum 12-inch water main in accordance and dedicate any necessary easements in accordance with the with the City's Master Water Distribution Plan and the approved Infrastructure Study.
- (3) <u>Wastewater</u>. The applicant shall submit for an *Infrastructure Study* to the City's water/wastewater consultant. At a minimum, the applicant will need to install an eight (8) inch and 12-inch sewer mains in accordance with the City's Wastewater Collection Plan and the approved *Infrastructure Study*. In addition, a minimum eight (8) inch sewer line will need to extend through the site to the property lines. Any sewer pro-rata agreements will be assessed per acre, and shall be paid prior to construction.
- (4) <u>Drainage</u>. The applicant shall be required to perform a flood study to delineate the fully developed 100-year localized floodplain for all ponds, creeks or streams, and draws on the subject property. Detention will be required and sized per the required detention study, and be situated <u>outside</u> the floodplain and erosion hazard setback. The applicant will also be required to perform a Wetlands and Waters of the United States (WOTUS) study for any existing ponds on the subject property. Any changes to the existing floodplain will require approval from the Natural Resource Conservation Service (NRCS), the City of Rockwall, and the Federal Emergency Management Agency (FEMA). All residential lots shall be exclusive of the erosion hazard setback and the floodplain.

CONFORMANCE TO THE CITY'S CODES

The proposed Planned Development District conforms to the majority of the City's code requirements; however, it should be noted that the development standards contained within the Planned Development District ordinance deviate from the requirements of the Unified Development Code (UDC), the Municipal Code of Ordinances, and the Engineering Department's *Standards of Design and Construction Manual* in the following ways:

- (1) <u>Alleyways</u>. The Engineering Department's Standards of Design and Construction Manual stipulates that "(a)lleys shall be provided in all residential areas and shall be paved with steel reinforced concrete…" The code does grant the City Council the ability to "… waive the residential alley requirement, if it is in the best interest of the City." [Page 14; Section 2.11 of the Standards of Design and Construction Manual]
- (2) <u>Garage Configuration</u>. Section 04, Residential Parking, of Article 06, Parking and Loading, of the Unified Development Code (UDC) requires that, "(i)n single-family or duplex districts, parking garages must be located at least 20-feet behind the front building façade for front entry garages unless it is a *J-Swing* [or traditional swing] garage where the garage door is perpendicular to the street."

<u>Applicant's Response to (1) & (2)</u>: In lieu of providing the required alleyways, the applicant is proposing to provide 90.64% *J-Swing (or Traditional Swing)* or Recessed Front Entry (*i.e. where the garage is setback a minimum of 20-feet behind the front façade of the home*) garages and 9.36% *Flat Front Entry* garages with a minimum of a 25-foot building setback. As a compensatory measure the applicant is proposing to provide additional architectural elements into all garage configurations: [A] coach lighting, [B] decorative wood doors or wood overlays on insulated metal doors, [C] driveways constructed with ornamental stamped concrete brick pavers, stained finished. Examples of some of the upgraded finishes depicted in the Planned Development District ordinance are also depicted in *Figures 2, 3, & 4* of this case memo.

(3) <u>Streets Adjacent to a School or a Park</u>. Section 38.09, Subdivision Requirements, of the Municipal Code of Ordinances stipulates that "(i)n cases where a perimeter or internal street is adjacent to a public or private school or public park or open

space, the city engineer or director of the planning and zoning department may require a minimum of a 41-foot street (as measured from back-of-curb to back-of-curb) to facilitate proper traffic circulation."

<u>Applicant's Response to (3)</u>: Staff has requested that the applicant provide a 41-foot street adjacent to Alma Williams Park and the private open space lot that runs east/west on the concept plan. In lieu of providing the requested 41-foot streets, the applicant is proposing to provide 29-foot *back-to-back* concrete streets throughout the development. As a compensatory measure the applicant is proposing additional parallel parking spaces adjacent to the amenity area and an eight (8) foot walking trail that loops around the amenity area.

CONFORMANCE WITH OURHOMETOWN VISION 2040 COMPREHENSIVE PLAN

According to the Land Use Plan contained in the OURHometown Vision 2040 Comprehensive Plan, the subject property is located within the <u>Northeast Residential District</u> and is designated for <u>Low Density Residential</u> land uses. The plan defines <u>Low</u> <u>Density Residential</u> land uses as "... residential subdivisions that are two (2) units per gross acre or less; however, a density of up to two and one-half (2¹/₂) units per gross acre may be permitted for developments that incorporate increased amenity and a mix of land uses ..." In this case the applicant is proposing a total density of <u>2.00</u> dwelling units per acre. Based on this the applicant's request is in conformance with the <u>Low-Density Residential</u> designation indicated for the subject property.

In addition, the applicant is proposing to incorporate walking trails and 22.4% open space, as well as amenities that will feature at least ten (10) outdoor exercise equipment stations with at least one (1) piece of exercise equipment per station, one (1) multiuse sport court (*e.g. pickle ball and basketball court*), one (1) retention pond with fountain, two (2) picnic tables, and four (4) benches.



FIGURE 5: EXAMPLES OF EXERCISE EQUIPMENT

According to the *District Strategies* for *Suburban Residential* in the <u>Northeast Residential District</u>, "...(a)ny new Suburban Residential developments should include a mix of larger to mid-sized lots. Lots in these developments should not be smaller than existing Suburban Residential in this district". In this case, the subject property is directly adjacent to Nelson Lake Estates and Winding Creek Subdivisions. Contained within the Winding Creek subdivision are lots that are 90' x 100' (or a minimum of

16,000 SF) and within the Nelson Lakes Estates Subdivision lots range from 60' x 120' (or a minimum of 7,000 SF) to 72' x 120' (or a minimum of 8,600 SF). This means that the applicant is proposing lots that are equal to or larger than the lots in the adjacent subdivisions with the larger lots at the north and south property lines; however, the applicant's lot mix does not appear to be in conformance with the statement that "...Suburban Residential developments should include a mix of larger to mid-sized lots..." as the applicant is only proposing 15.27% larger lots (*i.e. lots with a minimum width of 100*'), 36.95% mid-sized lots (*i.e. lots with a minimum width of 80*'). Based on this, this aspect of the applicant's remains a discretionary decision for the City Council pending a recommendation from the Planning and Zoning Commission.

With regard to the policies and goals for residential development contained in the Comprehensive Plan, the applicant's request incorporates the majority of these policies and goals (*e.g. minimum of six [6] foot side yard setbacks on all lot types, 25-foot setback for front entry garages, etc.*); however, staff has identified the following non-conformities on the original concept plan and provided the following recommendations to the applicant:

<u>RED</u>: NOT INCORPORATED INTO THE PLANNED DEVELOPMENT DISTRICT ORDINANCE. <u>BLUE</u>: INCORPORATED INTO THE PLANNED DEVELOPMENT DISTRICT ORDINANCE.

(1) <u>CH. 01 | Section 02.01 | Goal 01; Policy 8</u>: Ensure there is ample recreation and parkland amenities for residents.

<u>Staff's Response</u>: Develop an amenity center that features both indoor and outdoor community gathering spaces (*e.g. indoor gathering space, swimming pool, and/or sports courts*), prioritizing high-quality amenities over basic features like benches and grills. This will also help better justify the proposed density. <u>The applicant has added exercise equipment along the open spaces to increase the amenity provided in the subdivision, and has decreased the gross density to 2.00 units per acre.</u>

(2) <u>CH. 01 | Section 02.01 | Goal 02; Policy 4</u>: At a minimum, new residential development should be equal to or of a higher quality than the existing surrounding residential development.

<u>Staff Response</u>: The development should use similar architectural styles (*i.e. Traditional Neighborhood Design principles, modern tutor, craftsman or farmhouse architectural styles/material mixes, etc.*) and lot sizes as the adjacent Nelson Lakes, Northgate, and Winding Creek Subdivisions to create a consistent development theme throughout the area. <u>The applicant did not incorporate larger lot sizes on the southside of the development but did reduce the overall gross density to 2.00 units per acre by removing eight (8), 72' x 120' lots.</u>

(3) <u>CH. 08 | Section 02.03 | Goal 01; Policy 6</u>: Only allow increased densities (*i.e. up to 2½ units per gross acre for properties identified as Low Density Residential [LDR]*) for Planned Development Districts that are in conformance with all applicable residential requirements, incorporate a mixture of land uses, and provide increased amenities. Increased amenities in this case refers to developments that provide some of the following: (1) open space beyond the required 20%, (2) a golf course and/or other comparable recreational facilities, (3) amenity/recreation center, (4) school site integration, (5) dedication or development of park land beyond the required park land dedication, (6) additional development of trails, (7) other amenities deemed appropriate by the City Council.

<u>Staff Response</u>: Develop an amenity center that features both indoor and outdoor community gathering spaces (*e.g. indoor gathering space, swimming pool, and/or sports courts*), prioritizing high-quality amenities over basic features like benches and grills. This will also help better justify the proposed density. <u>The applicant did not develop an amenity center, but did decrease the gross density to the required 2.00 units per acre for a subdivision without increased amenity.</u>

Considering the applicant's request, the plan does not fully conform to the Comprehensive Plan, and -- *since this is a request for a zoning change* -- the request is a discretionary decision for the City Council pending a recommendation from the Planning and Zoning Commission.

NOTIFICATIONS

On December 18, 2024, staff mailed 125 notices to property owners and occupants within 500-feet of the subject property. Staff also notified the Dalton Ranch Homeowner's Association (HOA), which is the only HOA's within 1,500-feet of the subject property

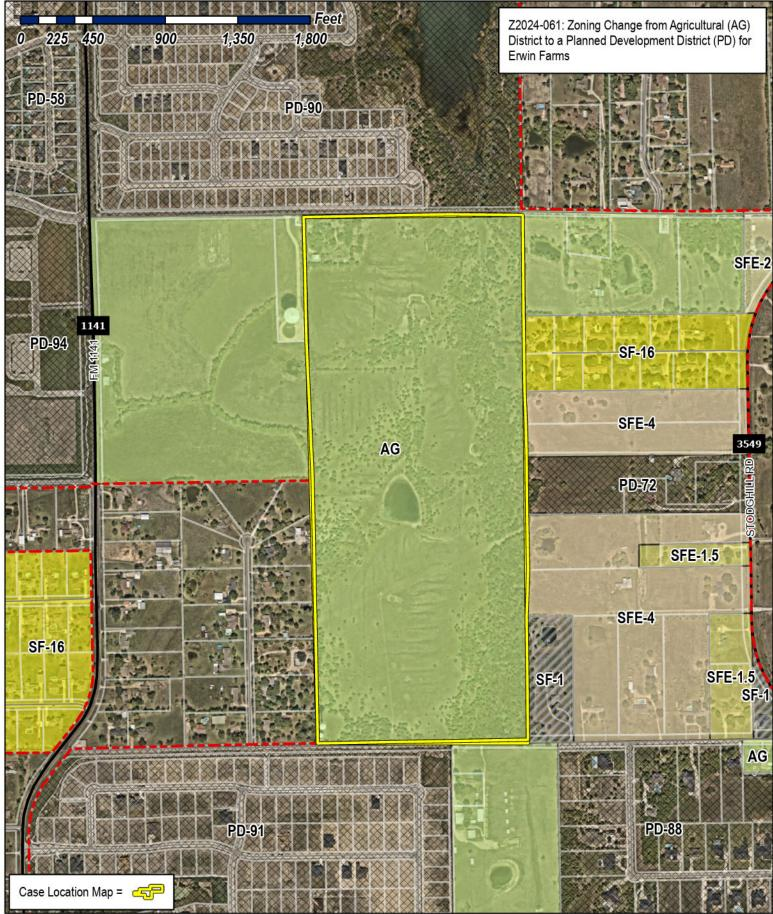
participating in the Neighborhood Notification Program. Additionally, staff posted a sign on the subject property, and advertised the public hearings in the Rockwall Herald Banner as required by the Unified Development Code (UDC). At the time this report was drafted, staff has received three (3) notices in opposition of the request.

CONDITIONS OF APPROVAL

If the Planning and Zoning Commission chooses to recommend approval of the applicant's request to rezone the subject property from an Agricultural (AG) District to a Planned Development District for Single-Family 10 (SF-10) District land uses, then staff would propose the following conditions of approval:

- (1) The applicant shall be responsible for maintaining compliance with the concept plan and development standards contained in the Planned Development District ordinance.
- (2) Any construction resulting from the approval of this <u>Zoning Change</u> shall conform to the requirements set forth by the Unified Development Code (UDC), the International Building Code (IBC), the Rockwall Municipal Code of Ordinances, city adopted engineering and fire codes and with all other applicable regulatory requirements administered and/or enforced by the state and federal government.

\sim			STA.	FF USE ONLY	
	DEVELOPMENT APPLICA	ATION		NNING & ZONING CASE NO.	
G	City of Rockwall Planning and Zoning Department		CITY	<u>E:</u> THE APPLICATION IS NOT CONSID UNTIL THE PLANNING DIRECTOR AN IED BELOW.	ERED ACCEPTED BY THE ID CITY ENGINEER HAVE
	/ 385 S. Goliad Street		DIRE	CTOR OF PLANNING:	
	Rockwall, Texas 75087		CITY	ENGINEER:	
PLEASE CHECK THE	APPROPRIATE BOX BELOW TO INDICATE THE TYPE C	F DEVELOPME	NT RE	QUEST [SELECT ONLY ONE BOX]	:
PRELIMINARY FINAL PLAT (\$3 REPLAT (\$30.0 AMENDING OR	CATION FEES: (\$100.00 + \$15.00 ACRE) ¹ PLAT (\$200.00 + \$15.00 ACRE) ¹ 00.00 + \$20.00 ACRE) ¹ 00 + \$20.00 ACRE) ¹ MINOR PLAT (\$150.00) TEMENT REQUEST (\$100.00)	D ZONI D SPEC D PD D OTHER D TREE	NG CH/ DIFIC US EVELO APPLIC E REMO	CATION FEES: ANGE (\$200.00 + \$15.00 ACRE) ¹ SE PERMIT (\$200.00 + \$15.00 ACR PMENT PLANS (\$200.00 + \$15.00 / CATION FEES: IVAL (\$75.00) REQUEST/SPECIAL EXCEPTIONS	ACRE) ¹
SITE PLAN APPLIO SITE PLAN (\$25 AMENDED SITE	CATION FEES: 10.00 + \$20.00 ACRE) ¹ E PLAN/ELEVATIONS/LANDSCAPING PLAN (\$100.00)	PER ACRE	AMOUNT.	THE FEE, PLEASE USE THE EXACT ACREAGE FOR REQUESTS ON LESS THAN ONE ACRE, WILL BE ADDED TO THE APPLICATION FE JCTION WITHOUT OR NOT IN COMPLIANCE	E FOR ANY REQUEST THAT
PROPERTY INFO	DRMATION [PLEASE PRINT]			an a contra coordina na stali	
ADDRES	379 N Country Ln, Rockwall, TX 7	75087			STREET, STREET
SUBDIVISIO	J.A. Ramsey, Abstract No. 186, T	ract 6	N.	LOT -	BLOCK -
GENERAL LOCATIO	East of FM 1141 between N Coun	try Ln and	d Cle	m Rd	
ZONING. SITE P	LAN AND PLATTING INFORMATION (PLEAS	SE PRINT]			
CURRENT ZONING	PROFESSION PROFESSION AND AND A DEPUTS OF A DESCRIPTION OF A DEPUTS		VT USE	Vacant Land	
PROPOSED ZONING		PROPOSE	ED USE	Single Family Reside	ential
ACREAGI	E 101.43 LOTS [CURRENT	N/A		LOTS [PROPOSED]	208
REGARD TO ITS	<u>D PLATS</u> : BY CHECKING THIS BOX YOU ACKNOWLEDGE T APPROVAL PROCESS, AND FAILURE TO ADDRESS ANY OF DENIAL OF YOUR CASE.	HAT DUE TO TH STAFF'S COMMI	IE PASS ENTS BY	GAGE OF <u>HB3167</u> THE CITY NO LON (THE DATE PROVIDED ON THE DEV	IGER HAS FLEXIBILITY WITH ELOPMENT CALENDAR WILL
OWNER/APPLIC	ANT/AGENT INFORMATION [PLEASE PRINT/CH	ECK THE PRIMA	RY CON	ITACT/ORIGINAL SIGNATURES ARE I	REQUIRED]
COWNER	Estate of Karl W Erwin	M APPLI	CANT	Skorburg Company	
CONTACT PERSON	Dr. Karl Erwin, Executor	CONTACT PE	RSON	Adam Buczek	
ADDRESS	2030 Crosswood Ln	ADD	RESS	8214 Westchester D	
				Suite 900	
CITY, STATE & ZIP	Irving, Tx 75063	CITY, STATE	& ZIP	Dallas, Tx 75225	
PHONE	(469) 877-4307	P	HONE	(214) 522-4945	
E-MAIL	kderwindpa@live.com	E	-MAIL	abuczek@skorburgc	ompany.com
BEFORE ME, THE UNDER STATED THE INFORMAT	CATION [REQUIRED] RSIGNED AUTHORITY, ON THIS DAY PERSONALLY APPEARE ION ON THIS APPLICATION TO BE TRUE AND CERTIFIED THE	FOLLOWING.			The Undersigned, who
\$ 1.722 November	I AM THE OWNER FOR THE PURPOSE OF THIS APPLICATION; A TO COVER THE COST OF THIS APPLICATION, HA 2024. BY SIGNING THIS APPLICATION, I AGRI D WITHIN THIS APPLICATION TO THE PUBLIC. THE CITY IS TION WITH THIS APPLICATION, IF SUCH REPRODUCTION IS ASSO	EE THAT THE CIT	Y OF RU	DCKWALL (I.E. "CITY") IS AUTHORIZED . D PERMITTED TO REPRODUCE ANY	AND PERMITTED TO PROVIDE
GIVEN UNDER MY HAND	AND SEAL OF OFFICE ON THIS THE DAY OF	in me	_ 20 <mark>2</mark>	4 GE Notar My Col	NA M HEBERT y ID #132449803 mmission Expires pril 23, 2028
	FOR THE STATE OF TEXAS	Leber	20	MY COMMISSION EXPIRES	
D	EVELOPMENT APPLICATION + CITY OF ROCKWALL = 385 S	UTH GOLIAD S	REET •	ROCKWALL, TX 75087 • [P] (972) 77	71-7745

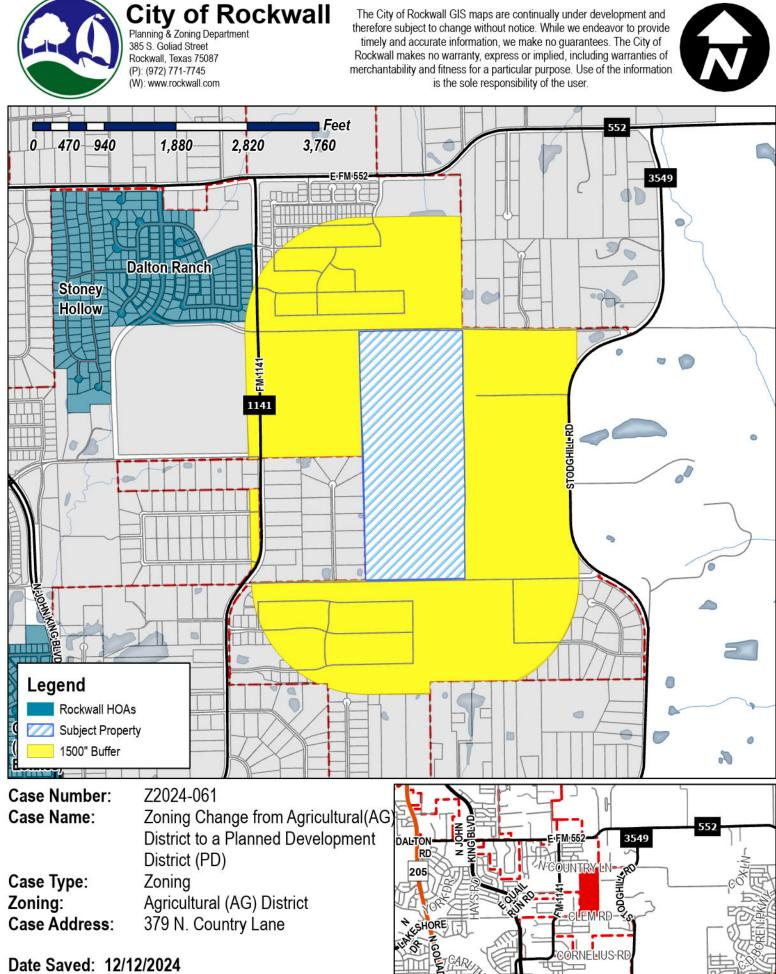




City of Rockwall Planning & Zoning Department 385 S. Goliad Street Rockwall, Texas 75087 (P): (972) 771-7745 (W): www.rockwall.com

The City of Rockwall GIS maps are continually under development and therefore subject to change without notice. While we endeavor to provide timely and accurate information, we make no guarantees. The City of Rockwall makes no warranty, express or implied, including warranties of merchantability and fitness for a particular purpose. Use of the information is the sole responsibility of the user.





For Questions on this Case Call (972) 771-7745

Ross, Bethany

From:	Zavala, Melanie
Sent:	Wednesday, December 18, 2024 4:22 PM
Cc:	Miller, Ryan; Lee, Henry; Ross, Bethany; Guevara, Angelica
Subject:	Neighborhood Notification Program [Z2024-061]
Attachments:	HOA Map (12.12.2024).pdf; Public Notice (12.16.2024).pdf

HOA/Neighborhood Association Representative:

Per your participation in the <u>Neighborhood Notification Program</u>, you are receiving this notice to inform your organization that a zoning case has been filed with the City of Rockwall that is located within 1,500-feet of the boundaries of your neighborhood. As the contact listed for your organization, you are encouraged to share this information with the residents of your subdivision. Please find the attached map detailing the property requesting to be rezoned in relation to your subdivision boundaries. Additionally, below is the summary of the zoning case that will be published in the Rockwall Herald Banner on <u>Friday, December 20, 2024</u>. The Planning and Zoning Commission will hold a public hearing on <u>Tuesday, January 14, 2025 at 6:00 PM</u>, and the City Council will hold a public hearing on <u>Tuesday, January 14, 2025 at 6:00 PM</u>. Both hearings will take place at 6:00 PM at City Hall, 385 S. Goliad, Rockwall, TX 75087.

All interested parties are encouraged to submit public comments via email to <u>Planning@rockwall.com</u> at least 30 minutes in advance of the meeting. Please include your name, address, and the case number your comments are referring to. These comments will be read into the record during each of the public hearings. Additional information on all current development cases can be found on the City's website: <u>https://sites.google.com/site/rockwallplanning/development/development-cases.</u>

Z2024-061: Zoning Change from AG to PD

Hold a public hearing to discuss and consider a request by Adam Buczek of the Skorburg Company on behalf of Dr. Karl Erwin of the Estate of Karl W. Erwin for the approval of a <u>Zoning Change</u> from an Agricultural (AG) District to a Planned Development District for Single-Family 10 (SF-10) District land uses on a 101.43-acre tract of land identified as Tract 4 of the J. M. Gass Survey, Abstract No. 88, City of Rockwall, Rockwall County, Texas zoned Agricultural (AG) District, generally located on the southside of North Country Lane east of the intersection of North Country Lane and FM-1141, and take any action necessary.

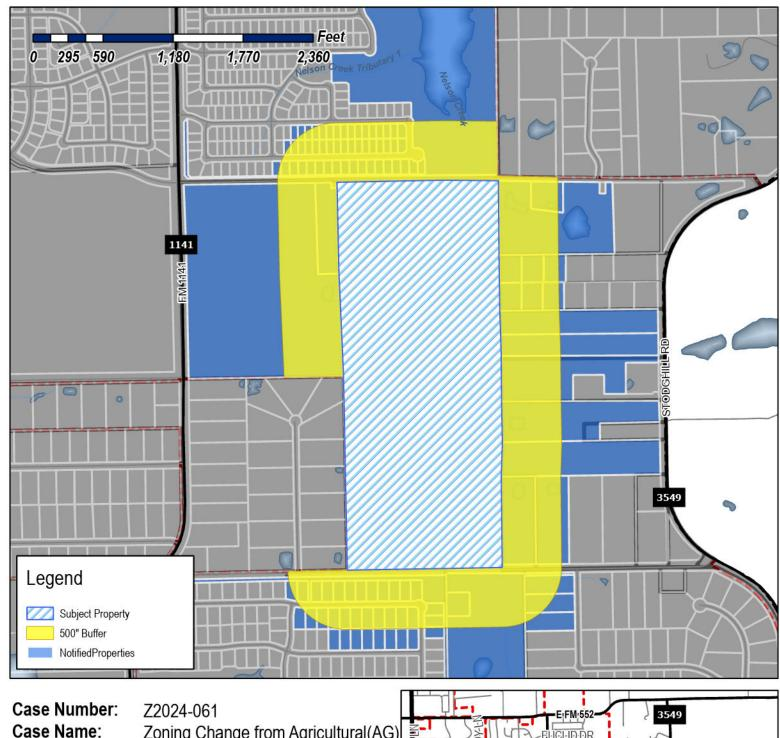
Thank you,

Melanie Zavala

Planning & Zoning Coordinator | Planning Dept.| City of Rockwall 385 S. Goliad Street | Rockwall, TX 75087 <u>Planning & Zoning Rockwall</u> 972-771-7745 Ext. 6568 City of Rockwall

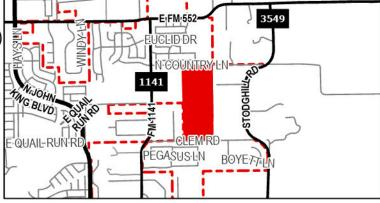
Planning & Zoning Department 385 S. Goliad Street Rockwall, Texas 75087 (P): (972) 771-7745 (W): www.rockwall.com The City of Rockwall GIS maps are continually under development and therefore subject to change without notice. While we endeavor to provide timely and accurate information, we make no guarantees. The City of Rockwall makes no warranty, express or implied, including warranties of merchantability and fitness for a particular purpose. Use of the information is the sole responsibility of the user.





Case Name:Zoning Change from Agricultural(AG)
District to a Planned Development
District (PD)Case Type:ZoningZoning:Agricultural (AG) DistrictCase Address:379 N. Country LaneDate Saved: 12/12/2024

For Questions on this Case Call: (972) 771-7745



RESIDENT FM1141 ROCKWALL, TX 75087

ERBERT STEPHEN RICHARD & PATRICIA ERBERT 1004 CEDAR GLEN TRL ROCKWALL, TX 75032

PACESETTER HOMES LLC 14400 THE LAKES BLVD BUILDING C SUITE 200 PFLUGERVILLE, TX 78660

> RESIDENT 1514 QUASAR DR ROCKWALL, TX 75087

ERWIN KARL DANIEL EXECUTOR KARL W ERWIN ESTATE 2030 CROSSWOOD LANE **IRVING, TX 75063**

> RESIDENT 2109 CLAIRMOUNT DR ROCKWALL, TX 75087

> RESIDENT 2113 CLAIRMOUNT DR ROCKWALL, TX 75087

> RESIDENT 2116 WICKERSHAM RD ROCKWALL, TX 75087

> RESIDENT 2120 WICKERSHAM RD ROCKWALL, TX 75087

RESIDENT 2122 DRACO DR ROCKWALL, TX 75087

RESIDENT FM3549 STODGHILL RD ROCKWALL, TX 75087

ERBERT STEPHEN RICHARD & PATRICIA ERBERT 1004 CEDAR GLEN TRL ROCKWALL, TX 75032

> RESIDENT 1506 QUASAR DR ROCKWALL, TX 75087

> RESIDENT 1518 QUASAR DR ROCKWALL, TX 75087

> 205 W RUSK ST ROCKWALL, TX 75087

2109 WICKERSHAM RD ROCKWALL, TX 75087

RESIDENT 2113 WICKERSHAM RD ROCKWALL, TX 75087

RESIDENT 2117 CLAIRMOUNT DR ROCKWALL, TX 75087

RESIDENT 2121 CLAIRMOUNT DR ROCKWALL, TX 75087

RESIDENT 2124 WICKERSHAM RD ROCKWALL, TX 75087

RESIDENT **10 CRESTVIEW CIR** ROCKWALL, TX 75087

NORTHGATE ROCKWALL HOMEOWNERS ASSOCIATIONS INC 1189 WATERS EDGE DRIVE ROCKWALL, TX 75087

> RESIDENT 1510 QUASAR DR ROCKWALL, TX 75087

MCCALLUM CRAIG WILLIAM 1983 N STODGHILL RD ROCKWALL, TX 75087

RESIDENT 2105 WICKERSHAM RD ROCKWALL, TX 75087

RESIDENT 2110 WICKERSHAM RD ROCKWALL, TX 75087

RESIDENT 2114 WICKERSHAM RD ROCKWALL, TX 75087

RESIDENT 2117 WICKERSHAM RD ROCKWALL, TX 75087

RESIDENT 2121 WICKERSHAM RD ROCKWALL, TX 75087

RESIDENT 2125 CLAIRMOUNT DR ROCKWALL, TX 75087

CITY OF ROCKWALL

RESIDENT

RESIDENT 2125 WICKERSHAM RD ROCKWALL, TX 75087

RESIDENT 2129 WICKERSHAM RD ROCKWALL, TX 75087

RESIDENT 2201 WICKERSHAM RD ROCKWALL, TX 75087

RESIDENT 2203 DRACO DR ROCKWALL, TX 75087

RESIDENT 2206 DRACO DR ROCKWALL, TX 75087

RESIDENT 2207 DRACO DR ROCKWALL, TX 75087

RESIDENT 2210 DRACO DR ROCKWALL, TX 75087

RESIDENT 2211 WICKERSHAM RD ROCKWALL, TX 75087

RESIDENT 2214 PEGASUS LN ROCKWALL, TX 75087

RESIDENT 2215 DRACO DR ROCKWALL, TX 75087

RESIDENT 2128 WICKERSHAM RD ROCKWALL, TX 75087

RESIDENT 2132 WICKERSHAM RD ROCKWALL, TX 75087

RESIDENT 2202 WICKERSHAM RD ROCKWALL, TX 75087

RESIDENT 2204 WICKERSHAM RD ROCKWALL, TX 75087

RESIDENT 2206 WICKERSHAM RD ROCKWALL, TX 75087

RESIDENT 2207 WICKERSHAM RD ROCKWALL, TX 75087

RESIDENT 2210 WICKERSHAM RD ROCKWALL, TX 75087

RESIDENT 2213 CLAIRMOUNT DR ROCKWALL, TX 75087

RESIDENT 2214 WICKERSHAM RD ROCKWALL, TX 75087

RESIDENT 2215 WICKERSHAM RD ROCKWALL, TX 75087

RESIDENT 2129 CLAIRMOUNT DR ROCKWALL, TX 75087

RESIDENT 2201 CLAIRMOUNT DR ROCKWALL, TX 75087

RESIDENT 2203 CLAIRMOUNT DR ROCKWALL, TX 75087

RESIDENT 2205 WICKERSHAM RD ROCKWALL, TX 75087

RESIDENT 2207 CLAIRMOUNT DR ROCKWALL, TX 75087

RESIDENT 2209 CLAIRMOUNT DR ROCKWALL, TX 75087

RESIDENT 2211 DRACO DR ROCKWALL, TX 75087

RESIDENT 2214 DRACO DR ROCKWALL, TX 75087

RESIDENT 2215 CLAIRMOUNT DR ROCKWALL, TX 75087

RESIDENT 2218 DRACO DR ROCKWALL, TX 75087

RESIDENT 2218 PEGASUS LN ROCKWALL, TX 75087

RESIDENT 2219 DRACO DR ROCKWALL, TX 75087

RESIDENT 2220 WICKERSHAM RD ROCKWALL, TX 75087

RESIDENT 2223 CLAIRMOUNT DR ROCKWALL, TX 75087

RESIDENT 2226 WICKERSHAM RD ROCKWALL, TX 75087

ZAMBRANO PEDRO A & LAURA R 2227 CLAIRMOUNT DR ROCKWALL, TX 75087

> RESIDENT 2231 WICKERSHAM RD ROCKWALL, TX 75087

> RESIDENT 2239 WICKERSHAM RD ROCKWALL, TX 75087

RESIDENT 2304 PEGASUS LN ROCKWALL, TX 75087

RESIDENT 2308 PEGASUS LN ROCKWALL, TX 75087

RESIDENT 2218 WICKERSHAM RD ROCKWALL, TX 75087

RESIDENT 2219 SANDERSON LN ROCKWALL, TX 75087

RESIDENT 2222 DRACO DR ROCKWALL, TX 75087

RESIDENT 2223 WICKERSHAM RD ROCKWALL, TX 75087

RESIDENT 2227 CLAIRMOUNT DR ROCKWALL, TX 75087

RESIDENT 2230 WICKERSHAM RD ROCKWALL, TX 75087

SWIATKIEWICZ CHRISTINE AND GABRIEL 2231 SANDERSON LN ROCKWALL, TX 75087

> 2301 DRACO DR ROCKWALL, TX 75087

> 2305 DRACO DR ROCKWALL, TX 75087

RESIDENT 2309 DRACO DR ROCKWALL, TX 75087

RESIDENT 2219 CLAIRMOUNT DR ROCKWALL, TX 75087

RESIDENT 2219 WICKERSHAM RD ROCKWALL, TX 75087

RESIDENT 2222 WICKERSHAM RD ROCKWALL, TX 75087

RESIDENT 2225 SANDERSON LN ROCKWALL, TX 75087

RESIDENT 2227 WICKERSHAM RD ROCKWALL, TX 75087

RESIDENT 2231 CLAIRMOUNT DR ROCKWALL, TX 75087

RESIDENT 2235 WICKERSHAM RD ROCKWALL, TX 75087

RESIDENT 2302 DRACO DR ROCKWALL, TX 75087

RESIDENT 2306 DRACO DR ROCKWALL, TX 75087

RESIDENT 2310 DRACO DR ROCKWALL, TX 75087

RESIDENT

RESIDENT

RESIDENT 2312 PEGASUS LN ROCKWALL, TX 75087

RESIDENT 2316 PEGASUS LN ROCKWALL, TX 75087

RESIDENT 2320 PEGASUS LN ROCKWALL, TX 75087

RESIDENT 2324 PEGASUS LN ROCKWALL, TX 75087

OWNBY MITCH AND SANDRA 255 COUNTRY CLUB DR HEATH, TX 75032

WATSON STANLEY & PATRICIA 2826 FM 3549 STODGHILL RD ROCKWALL, TX 75087

> CITY OF ROCKWALL 385 S GOLIAD ST ROCKWALL, TX 75087

WINDSOR HOMES CUMBERLAND LLC 5310 HARVEST HILL RD SUITE 162 DALLAS, TX 75230

> RESIDENT 611 CLEM RD ROCKWALL, TX 75087

CANAVAN JOHN P & RITA 714 CLEM RD ROCKWALL, TX 75087 RESIDENT 2313 DRACO DR ROCKWALL, TX 75087

RESIDENT 2317 DRACO DR ROCKWALL, TX 75087

RESIDENT 2321 DRACO DR ROCKWALL, TX 75087

SHADDOCK HOMES LTD 2400 DALLAS PKWY STE 560 PLANO, TX 75093

CONNER KEVIN AND AMY 2652 N FM 3549 ROCKWALL, TX 75087

RESIDENT 325 N COUNTRY LN ROCKWALL, TX 75087

ROCKWELL TX LLC 4250 W LOVERS LN STE 150 DALLAS, TX 75209

LENZI LEWIS B AND MARY K 6 CRESTVIEW CIRCLE ROCKWALL, TX 75087

> RESIDENT 656 N COUNTRY LN ROCKWALL, TX 75087

PEARCE CAROL ALLEY 721 N COUNTRY LN ROCKWALL, TX 75087 RESIDENT 2314 DRACO DR ROCKWALL, TX 75087

RESIDENT 2318 DRACO DR ROCKWALL, TX 75087

RESIDENT 2322 DRACO DR ROCKWALL, TX 75087

GAIL PROPERTIES LLC 2422 BROOKSIDE DR ROWLETT, TX 75088

VALK JAMES WILLIAM JR & RENEE LUCILLE BURNS TRUSTEES OF JAMES WILLIMA VALK JR LIVING TRUST 2730 FM 3549 STODGHILL RD ROCKWALL, TX 75087

> RESIDENT 379 N COUNTRY LN ROCKWALL, TX 75087

HANKS MICHAEL JOEL AND BATINA L 5 CRESTVIEW CIR ROCKWALL, TX 75087

> RESIDENT 611 CLEM RD ROCKWALL, TX 75087

GIPSON ANTHONY D & JOYCE E 7 CRESTVIEW CIR ROCKWALL, TX 75087

PEARCE CAROL ALLEY & BRIAN S & NICOLE DEJARNETT 721 N COUNTRY LN ROCKWALL, TX 75087 BELL SALLY REDDICK 768 CLEM RD ROCKWALL, TX 75087 PRITCHARD BRIAN E AND JENNIFER L 8 CRESTVIEW CIR ROCKWALL, TX 75087 FALCON PLACE SF LTD 8214 WESTCHESTER DRIVE SUITE 900 DALLAS, TX 75225

BUTLER ZACHARY AND COURTNEY 9 CRESTVIEW CIR ROCKWALL, TX 75087 BENEDETTO MATTHEW & STEPHANIE 914 IVY LN ROCKWALL, TX 75087

PUBLIC NOTICE

CITY OF ROCKWALL PLANNING AND ZONING DEPARTMENT PHONE: (972) 771-7745 EMAIL: PLANNING@ROCKWALL.COM

Property Owner and/or Resident of the City of Rockwall:

You are hereby notified that the City of Rockwall Planning and Zoning Commission and City Council will consider the following application:

Z2024-061: Zoning Change from AG to PD

Hold a public hearing to discuss and consider a request by Adam Buczek of the Skorburg Company on behalf of Dr. Karl Erwin of the Estate of Karl W. Erwin for the approval of a <u>Zoning Change</u> from an Agricultural (AG) District to a Planned Development District for Single-Family 10 (SF-10) District land uses on a 101.43-acre tract of land identified as Tract 4 of the J. M. Gass Survey, Abstract No. 88, City of Rockwall, Rockwall County, Texas zoned Agricultural (AG) District, generally located on the southside of North Country Lane east of the intersection of North Country Lane and FM-1141, and take any action necessary.

For the purpose of considering the effects of such a request, the Planning and Zoning Commission will hold a public hearing on <u>Tuesday, January 14, 2025 at 6:00</u> <u>PM</u>, and the City Council will hold a public hearing on <u>Tuesday, January 21, 2025 at 6:00</u> <u>PM</u>. These hearings will be held in the City Council Chambers at City Hall, 385 S. Goliad Street.

As an interested property owner, you are invited to attend these meetings. If you prefer to express your thoughts in writing please return the form to:

Bethany Ross Rockwall Planning and Zoning Dept. 385 S. Goliad Street Rockwall, TX 75087

You may also email your comments to the Planning Department at planning@rockwall.com. If you choose to email the Planning Department please include your name and address for identification purposes.

Your comments must be received by Tuesday, January 21, 2025 at 4:00 PM to ensure they are included in the information provided to the City Council.

Sincerely,

Ryan Miller, AICP

Director of Planning & Zoning



MORE INFORMATION ON THIS CASE CAN BE FOUND AT: https://sites.google.com/site/rockwallplanning/development/development-cases

- - PLEASE RETURN THE BELOW FORM

Case No. Z2024-061: Zoning Change from AG to PD

Please place a check mark on the appropriate line below:

I am in favor of the request for the reasons listed below.

I am opposed to the request for the reasons listed below.

Name: Address:

Tex. Loc. Gov. Code, Sec. 211.006 (d) If a proposed change to a regulation or boundary is protested in accordance with this subsection, the proposed change must receive, in order to take effect, the affirmative vote of at least three-fourths of all members of the governing body. The protest must be written and signed by the owners of at least 20 percent of either: (1) the area of the lots or land covered by the proposed change; or (2) the area of the lots or land immediately adjoining the area covered by the proposed change and extending 200 feet from that area.

PLEASE SEE LOCATION MAP OF SUBJECT PROPERTY ON THE BACK OF THIS NOTICE

ZONING & SPECIFIC USE PERMIT

CASE NUMBER Z2024-061

PLEASE PLACE A CHECK MARK ON THE APPROPRIATE LINE BELOW.

- $\Box\,$ I am in favor of the request
- I am in opposition of the request

 NAME
 Courtney Luiz

 ADDRESS
 820 Clem Rd, Rockwall, TX, 75087, USA

PLEASE PROVIDE ANY ADDITIONAL INFORMATION CONCERNING YOUR SUPPORT OR OPPOSITION TO THE REQUEST.

This is ridiculous. Our street can't handle the traffic as it is now. Since the school has been built so many people use this street as a cut through and speed like crazy. There is no police patrolling, ever. I used to be able to ride my horse down then road and no way it's possible now, too dangerous. There is a hill that is blinding and road too narrow, bound to be a horrible wreck with all this traffic. Homes need to be bigger lots like they built in Northgate along Clem Rd. Focus on getting roads fixed before building more homes.

PLEASE CHECK ALL THAT APPLY.

- ☑ I live nearby the proposed Zoning or Specific Use Permit (SUP) request.
- □ I work nearby the proposed Zoning or Specific Use Permit (SUP) request.
- □ I own property nearby the proposed Zoning or Specific Use Permit (SUP) request.
- □ I own a business nearby the proposed Zoning or Specific Use Permit (SUP) request.
- □ Other:

HOW DID YOU HEAR ABOUT THIS ZONING OR SPECIFIC USE PERMIT (SUP) REQUEST?

- □ I received a property owner notification in the mail
- $\hfill\square$ I read about the request on the City's website
- ☑ I saw a zoning sign on the property
- □ I read about the request in the Rockwall Herald Banner
- $\hfill\square$ My neighbors told me about the request
- □ Other:

ZONING & SPECIFIC USE PERMIT

CASE NUMBER Z2024-061

PLEASE PLACE A CHECK MARK ON THE APPROPRIATE LINE BELOW.

- □ I am in favor of the request
- \boxdot I am in opposition of the request
- NAME Earl Tucker

ADDRESS 1610 Amesbury Ln, Rockwall, TX, 75087, USA

PLEASE PROVIDE ANY ADDITIONAL INFORMATION CONCERNING YOUR SUPPORT OR OPPOSITION TO THE REQUEST.

To many homes being built in the area.

PLEASE CHECK ALL THAT APPLY.

- ☑ I live nearby the proposed Zoning or Specific Use Permit (SUP) request.
- □ I work nearby the proposed Zoning or Specific Use Permit (SUP) request.
- □ I own property nearby the proposed Zoning or Specific Use Permit (SUP) request.
- □ I own a business nearby the proposed Zoning or Specific Use Permit (SUP) request.
- □ Other:

HOW DID YOU HEAR ABOUT THIS ZONING OR SPECIFIC USE PERMIT (SUP) REQUEST?

- $\hfill\square$ I received a property owner notification in the mail
- □ I read about the request on the City's website
- □ I saw a zoning sign on the property
- □ I read about the request in the Rockwall Herald Banner
- My neighbors told me about the request
- □ Other:

ZONING & SPECIFIC USE PERMIT

CASE NUMBER Z2024-061

PLEASE PLACE A CHECK MARK ON THE APPROPRIATE LINE BELOW.

- $\Box\,$ I am in favor of the request
- \boxdot I am in opposition of the request

NAME	Zachary Luiz
ADDRESS	820 Clem Rd, Rockwall, TX, 75087, USA

PLEASE PROVIDE ANY ADDITIONAL INFORMATION CONCERNING YOUR SUPPORT OR OPPOSITION TO THE REQUEST.

Rockwall is growing an incredible rate. I think it is reasonable to request future developments respect and conform to the existing community. In the case of this development, it clearly does not. The current property density in the local community is .42 The proposed Development has a TRUE density of 2.46 (Flood Plains Removed) Homes per acre, this is almost a 6 times greater density than the surrounding community. To be considered I ask that you require the developer to get below a 1 home per acre development to match the surrounding community, reference the North Gate Development.

The development does not have any plans in it to improve Clem Rd. The proposed Clem Rd exit to the development is at the base of a blind hill that is already very dangerous without the added 400-500 vehicles this development will bring. To be considered I ask that you require the developer to improve Clem Rd.

PLEASE CHECK ALL THAT APPLY.

- ☑ I live nearby the proposed Zoning or Specific Use Permit (SUP) request.
- □ I work nearby the proposed Zoning or Specific Use Permit (SUP) request.
- I own property nearby the proposed Zoning or Specific Use Permit (SUP) request.
- □ I own a business nearby the proposed Zoning or Specific Use Permit (SUP) request.
- □ Other:

HOW DID YOU HEAR ABOUT THIS ZONING OR SPECIFIC USE PERMIT (SUP) REQUEST?

- □ I received a property owner notification in the mail
- □ I read about the request on the City's website
- ☑ I saw a zoning sign on the property
- □ I read about the request in the Rockwall Herald Banner
- □ My neighbors told me about the request
- □ Other:



Skorburg Company 8214 Westchester Dr., Ste. 900 Dallas, TX 75225 Phone: 214/522-4945 Fax: 214/522-7244

December 10, 2024

City of Rockwall Attn: Ryan Miller, AICP 385 S Goliad St Rockwall, TX 75087

Dear Mr. Miller,

In conjunction with the December 13, 2024 submittal cycle, the Skorburg Company respectfully requests that our project be taken to the next available Planning and Zoning Commission meeting for a work session as the first step in the zoning change request process. This project is for the proposed development of the ± 101.4 acres identified as Tract 6 of the J. A. Ramsey Survey, Abstract No. 186, City of Rockwall, Rockwall County, Texas located between North Country Lane and Clem Road east of FM 1141 and west of N. Stodghill Road (referred to as "Erwin Farms").

The property is currently zoned AG. We are proposing a development for Single-Family Residential homes on lots ranging from 8,640 SF (72' x 120') to 87,120 SF minimum (with a weighted average lot size of $\pm 10,300$ SF, which is greater than the typical 82' x 120' sized lot). This community will feature high quality homes as featured in other nearby Skorburg communities such as Quail Hollow, Stone Creek Estates, Breezy Hill Estates, Nelson Lakes, Winding Creek and Gideon Grove.

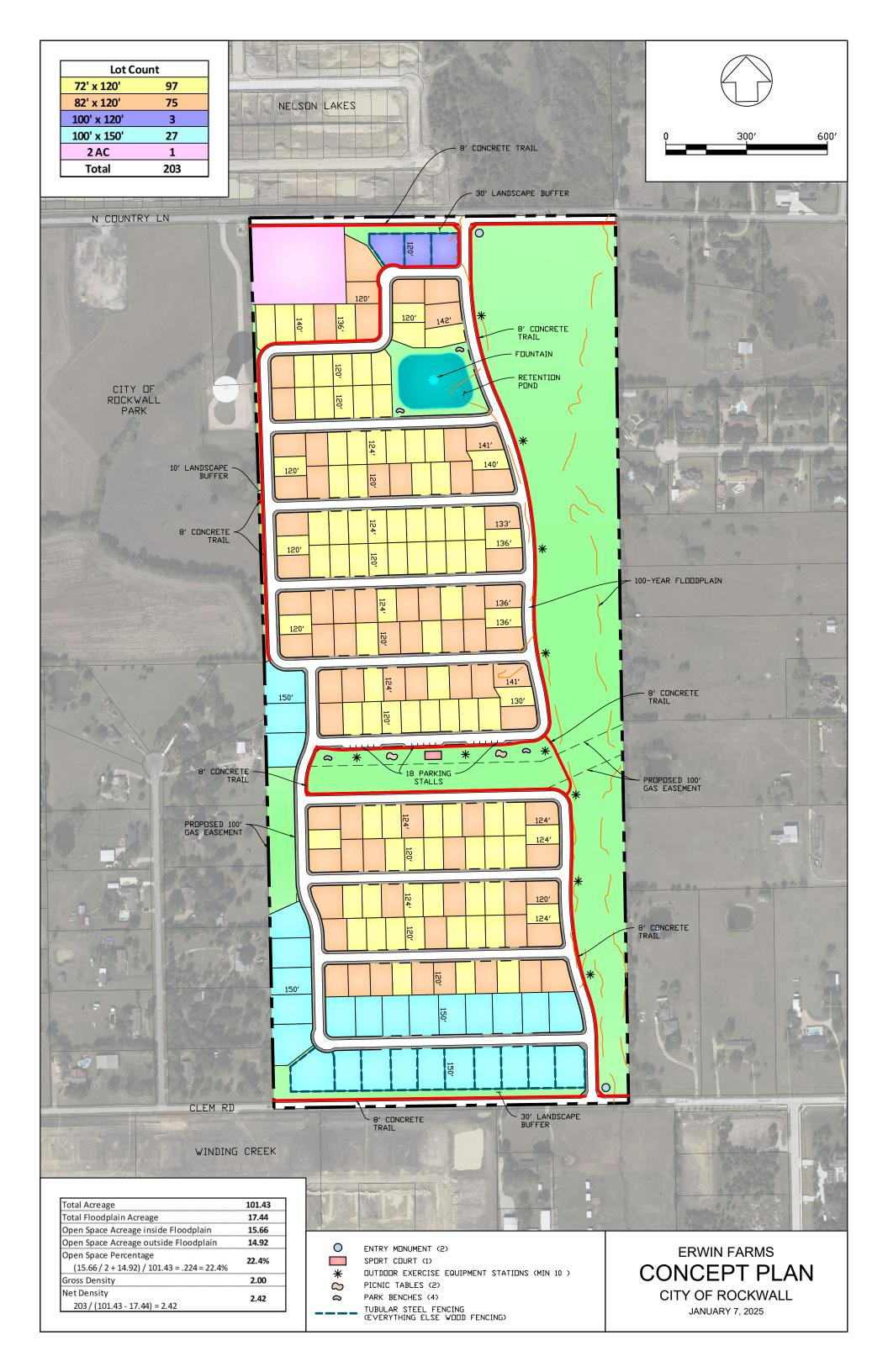
Within the property boundary for this development, we have incorporated extensive 8' wide hike and bike trails and a centralized, linear open space with other amenities for residents to enjoy that will complement the eventual City public park to the adjacent west of the site.

We look forward to working with the City to bring this high-quality community to fruition.

Sincerely,

Skorburg Company

Sty Port Adam J. Buczek, President



TRACT 1:

- 6

All that certain lot, tract, or parcel of land lying and being situated in the County of Rockwall, State of Texas, Located about 3 1/2 miles Northeast of the town of Rockwall, being part of the John M. Gass Survey, Abst. No. 88 and more particularly described by metes and bounds as follows, to-wit:

BEGINNING at an iron pin in the Southeast corner of the John M. Gass Survey, being also the Southwest corner of the J. E. Sherwood Survey and said point located in the middle of a public road;

THENCE SOUTH 89 deg. 45' West 1318 feet distance with survey line and the middle of the road to an iron pin insaid road, said point being also the Southeast corner of the Jess Peoples tract;

THENCE NORTH 0 deg. 35' West 3310 feet iron fence being set back about 18 inches East of the Peoples East line continuing on with the Rochell line to an iron pin in a county road;

THENCE EAST 1356.5 feet along middle of road to an iron pin in road;

THENCE SOUTH 835 feet to an iron pin for a corner;

THENCE NORTH 89 deg. 00' West 669 feet with fence line to an original Bois d'Arc stake for a corner;

THENCE SOUTH 00 deg. 15' East 821 feet to an iron pin for a corner;

THENCE SOUTH 89 deg. 45' East 665 feet with a line of old fence post fence line meanders on and off line, corners 10' East of fence post;

THENCE SOUTH 1658' with old hedge row, fence line meanders on and off line to the East and to the West, to the place of beginning containing 89.04 acres as surveyed R.E.L. Halford, County Surveyor by Survey dated July 21, 1962; and being the same land that conveyed by Thomas B. Corrie and wife, Maxine J. Corrie to D.L. Hairston by deed dated August 8, 1962 and of record in Vol. 65 Page 647 of the Deed Records of Rockwall County, Texas,

SAVE AND EXCEPT:

.08 acre tract located in the Southwest corner of said 89.04 acre tract being more particularly described as follows:

BEGINNING at an iron pin at the Southwest Corner of said 89.04 acre tract in the middle of a country road, said pin also being Southeast corner of said Peoples tract;

THENCE North 0 deg. 35' West a distance of 90.0 ft. to an iron pin for a corner;

THENCE North 89 deg. 45' East a distance of 40.0 ft. to an iron pin for a corner;

THENCE South 0 deg. 35' East for 89 deg. 45' West along said South line and center of public road for a distance of 40.0 ft. to the place of beginning and containing 3600 sq. ft. or .08 acres of land, more or less.

SAVE AND EXCEPT that portion thereof conveyed from Karl W. Erwin and wife, Lenore E. Erwin to Mt. Zion

Water Supply Corporation filed April 24, 1968 and recorded in Volume 82, Page 280, Real Property Records, Dallas County, Texas.

SAVE AND EXCEPT that portion thereof conveyed from Karl W. Erwin and wife, Lenore E. Erwin to Mt. Zion Water Supply Corp. filed February 18, 2000 and recorded in Volume 1810, Page 34, Real Property Records, Dallas County, Texas.

TRACT 2:

All that certain tract or parcel of land situated in Rockwall County, Texas, and being a part of the J.M. GASS SURVEY, Abstract No. 44 located approximately four miles Northeast of the City of Rockwall, Texas, and being a part of the same tract conveyed by Deed to Earl W. Meridith from T.H. Meridith dated December 15, 1928, and recorded in Vol. 39, page 233, Deed Records of Rockwall County, Texas, and being more particularly described as follows:

BEGINNING: at an iron pin that is 829.88 feet S 00 03' E from an iron pin set in the center of a County Road, said pin in County road being Northwest corner of a 116.71 acre tract as surveyed by R.E.L. Halford, Rockwall County Surveyor, April 25, 1959.

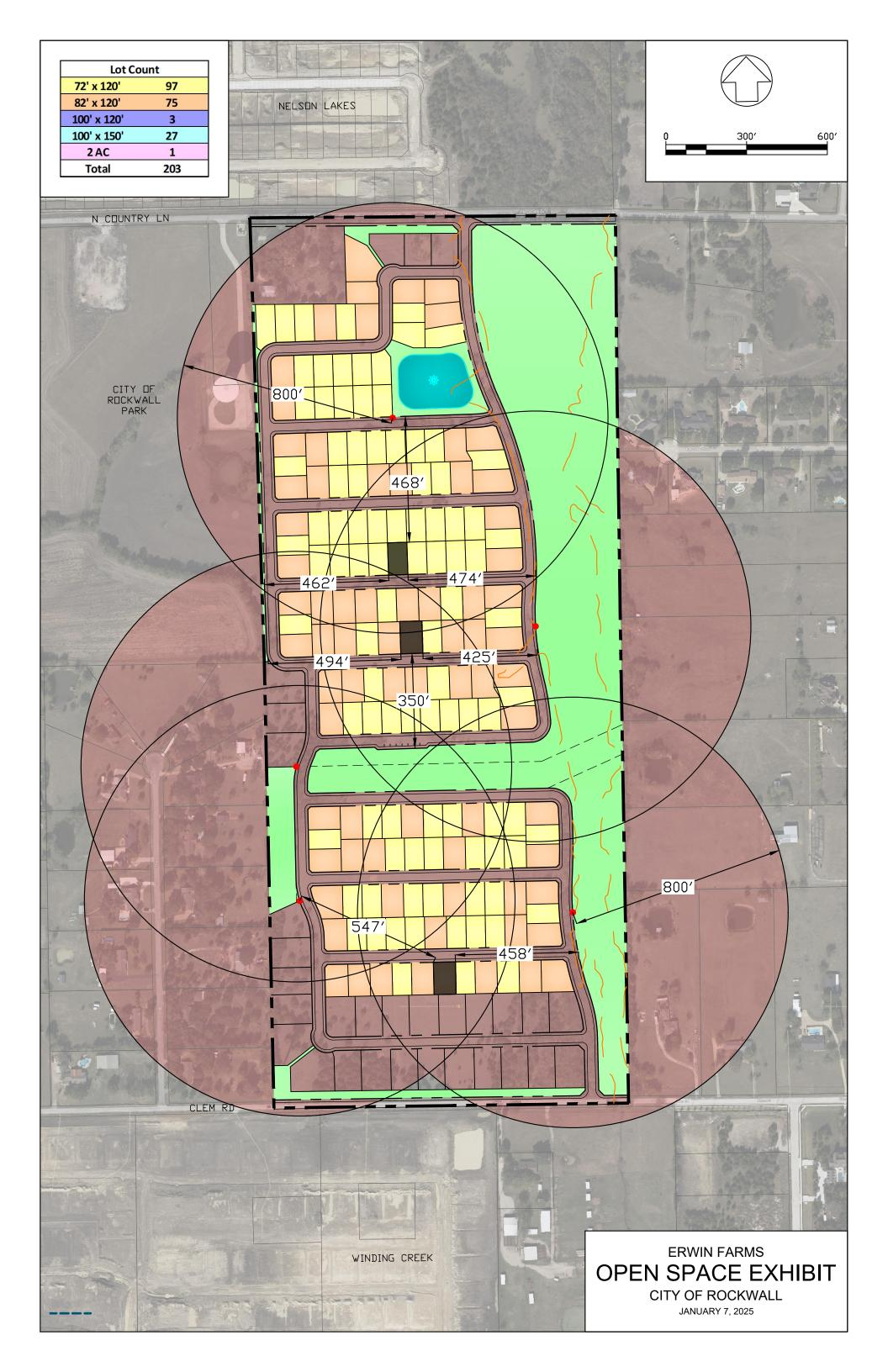
THENCE SOUTH: 0° 25' E a distance of 803.07 feet to a point for a corner;

THENCE SOUTH: 88° 10' W a distance of 667.34 feet to a point for a corner;

THENCE NORTH: 10° 08' W a distance of 824.36 feet to a point for a corner;

THENCE SOUTH: 89° 19' E a distance of 667.74 feet to the place of beginning and containing 12.468 acres of land

more or less.



11 NORTHEAST RESIDENTIAL DISTRICT

DISTRICT DESCRIPTION

The Northeast Residential District is characterized by its established lowdensity residential subdivisions and rural/estate style lots. This district is anticipated to be a future growth center for the City, having several large vacant tracts of land suitable for low-density, residential development. In addition, the City currently owns a large tract of land that will be a northern community park and serve this district in the future.

DISTRICT STRATEGIES

The *Northeast Residential District* being mostly an established residential district, is not anticipated to change or transition. The strategies for this district are:

- Estate and Rural Residential. The maintenance of the Estate and Rural Residential housing types are important to balancing the diversity of suburban lots to large lot housing within the City. These areas also provide rural reserves for the City and create a natural transition zone to the east, towards FM-3549.
- Suburban Residential. Any new Suburban Residential developments should include a mix of larger to mid-sized lots. Lots in these developments should not be smaller than existing Suburban Residential in this district.
- Infill Development. Residential infill development within this district should be compatible with the surrounding structures and should generally follow the guidelines for low density, suburban housing or rural/estate housing.
- A Neighborhood/Convenience Centers. The commercial in this district is intended to support the existing residential subdivisions and should be compatible in scale with the adjacent residential structures.
- S John King Boulevard Trail Plan. A ten (10) foot hike/bike trail should be incorporated along John King Boulevard with rest stops and signage as indicated in Appendix 'B' of this Comprehensive Plan.

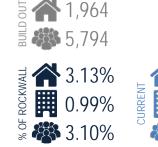
POINTS OF REFERENCE

- A. Stoney Hollow Subdivision
- **B.** Celia Hays Elementary School
- **C.** North Country Lane Park
- **D.** Saddlebrook Estates Subdivision
- E. Resthaven Funeral Home

LAND USE PALETTES







2 Current Suburban Residential

A

1-25)

DISTRICT (PAGE

RESIDENTIAL

NORTHWEST



COMMERCIAL 0.09%

CITY OF FATE

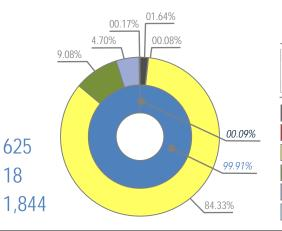
1 Current Rural Residential

Е

CENTRAL DISTRICT (PAGE 1-13)

 NORTHERN ESTATES DISTRICT (PAGE 1-24)

С



MINOR COLLECTOR M4U M4D		ESIDENTIAL XED USE	99.91% 0.00%
CEMETERY (CEM)		32.3	4-ACRES
COMMERCIAL/RETAIL (CR)		1.5	2-ACRES
LOW DENSITY RESIDENTIAL (L	DR)	1,658.3	3-ACRES
PARKS AND OPEN SPACE (OS))	178.5	4-ACRES
PUBLIC (P)		92.4	5-ACRES
QUASI-PUBLIC (QP)		3.2	5-ACRES



01 | LAND USE AND GROWTH MANAGEMENT

05 FUTURE LAND USE PLAN 01 LAND USE PLAN DESIGNATIONS

01.01 RESIDENTIAL

LOW DENSITY RESIDENTIAL (LDR)

The Low Density Residential land use category consists of residential subdivisions that are two (2) units per gross acre or less; however, a density of up to two and one-half (2¹/₂) units per gross acre may be permitted for developments that incorporate increased amenity and a mix of land uses (see Chapter 8, Residential Developments, of this Comprehensive Plan).

DESIGNATION CHARACTERISTICS

- 1 Primary Land Uses: Suburban, Estate and Rural Residential (i.e. Single-Family Detached Homes)
- Secondary Land Uses: Amenities, Parks, Open Space, and Institutional/Civic Land Uses 2
- 3 Zoning Districts: All Single-Family Estate (SFE) Districts (i.e. SFE 1.5, 2.0 & 4.0), certain Planned Development (PD) Districts and the Single-Family One (SF-1) District.

EXISTING LAND USE EXAMPLES

- 1 Breezy Hill Subdivision
- 2 Stone Creek Subdivision
- 3 Oaks of Buffalo Way Subdivision





MEDIUM DENSITY RESIDENTIAL (MDR)


The Medium Density Residential land use category consists of residential subdivisions that are greater than two and one-half (21/2) units per gross acre, but not higher than three (3) units per gross acre; however, a density of up to three and one-half (31/2) units per gross acre may be permitted for developments that incorporate increased amenity and a mix of land uses (see Chapter 8, Residential Developments, of this Comprehensive Plan).

DESIGNATION CHARACTERISTICS

- 1 Primary Land Uses: Suburban Residential (i.e. Single-Family Detached Homes)
- 2 Secondary Land Uses: Amenities, Parks, Open Space, and Institutional/Civic Land Uses
- Zoning Districts: Certain Planned Development (PD) Districts and the Single-Family 16 (SF-16) District 3

EXISTING LAND USE EXAMPLES

- 1 Caruth Lakes Subdivision
- 2 Lago VistaSubdivision
- B Park Place Subdivision



HIGH DENSITY RESIDENTIAL (HDR)

The High Density Residential land use category may consist of single-family residential homes, duplexes, townhomes, apartments, lofts, condominiums or other forms of housing that exceed three and one-half (31/2) units per gross acre. These developments should contain increased amenities and open space, and incorporate pedestrian connectivity to adjacent land uses.

DESIGNATION CHARACTERISTICS

- Primary Land Uses: Suburban and Urban Residential (i.e. Single-Family Detached, Single-Family Attached, Zero Lot Line Homes, Townhomes, Duplexes, Condominiums and Multi-Family Apartments) 2
- Secondary Land Uses: Amenities, Parks, Open Space, and Institutional/Civic Land Uses
- 3 Zoning Districts: Certain Planned Development (PD) Districts, Single-Family 10 (SF-10) District, Single-Family 8.4 (SF-8.4) District, Single-Family 7 (SF-7) District, Zero Lot Line (ZL-5) District, Two Family (2F) District, and the Multi-Family 14 (MF-14) District.

EXISTING LAND USE EXAMPLES

- 1 Turtle Cove Subdivision
- 2 Sixteen50 @ Lake Ray Hubbard Apartments
- 3 Mission Rockwall Apartment Complex

RESIDENTIAL DENSITY CHART



NOTE: HIGH DENSITY RESIDENTIAL REQUIRES INCREASED AMENITY





OURHOMETOWN2040 | CITY OF ROCKWALL

CITY OF ROCKWALL

ORDINANCE NO. <u>25-XX</u>

AN ORDINANCE OF THE CITY COUNCIL OF THE CITY OF ROCKWALL, TEXAS, AMENDING THE UNIFIED DEVELOPMENT CODE [ORDINANCE NO. 20-02] OF THE CITY OF ROCKWALL, AS HERETOFORE AMENDED, SO AS TO CHANGE THE ZONING FROM AN AGRICULTURAL (AG) DISTRICT TO PLANNED DEVELOPMENT DISTRICT XX (PD-XX) FOR SINGLE-FAMILY 10 (SF-10) DISTRICT LAND USES ON THE SUBJECT PROPERTY. BEING A 101.428-ACRE TRACT OF LAND IDENTIFIED AS TRACT 4 OF THE J. M. GASS SURVEY, ABSTRACT NO. 88, CITY OF ROCKWALL, ROCKWALL COUNTY, TEXAS AND MORE FULLY DESCRIBED HEREIN BY EXHIBIT 'A' AND DEPICTED HEREIN BY EXHIBIT 'B'; PROVIDING FOR SPECIAL CONDITIONS: PROVIDING FOR A PENALTY OF FINE NOT TO EXCEED THE SUM OF TWO THOUSAND DOLLARS (\$2.000.00) FOR EACH OFFENSE: PROVIDING FOR A SEVERABILITY CLAUSE: PROVIDING FOR A REPEALER CLAUSE: **PROVIDING FOR AN EFFECTIVE DATE.**

WHEREAS, the City has received a request from Adam Buczek of the Skorburg Company on behalf of Dr. Karl Erwin of the Estate of Karl Erwin for the approval of a zoning change from an Agricultural (AG) District to a Planned Development District for Single-Family 10 (SF-10) District land uses on a 101.428-acre tract of land identified as Tract 4 of the J. M. Gass Survey, Abstract No. 88, City of Rockwall, Rockwall County, Texas, more fully described in *Exhibit 'A'* and depicted in *Exhibit 'B'* of this ordinance, which hereinafter shall be referred to as the *Subject Property* and incorporated by reference herein; and

WHEREAS, the Planning and Zoning Commission of the City of Rockwall and the governing body of the City of Rockwall in compliance with the laws of the State of Texas and the ordinances of the City of Rockwall have given the requisite notices by publication and otherwise, and have held public hearings and afforded a full and fair hearing to all property owners generally and to all persons interested in and situated in the affected area, and in the vicinity thereof, and the governing body in the exercise of its legislative discretion, has concluded that the Unified Development Code [*Ordinance No. 20-02*] should be amended as follows:

NOW, THEREFORE, BE IT ORDAINED BY THE CITY COUNCIL OF THE CITY OF ROCKWALL, TEXAS:

SECTION 1. That the *Subject Property* shall be used only in the manner and for the purposes authorized by this Planned Development District Ordinance and the Unified Development Code [*Ordinance No. 20-02*] of the City of Rockwall as heretofore amended, as amended herein by granting this zoning change, and as maybe amended in the future;

SECTION 2. That development of the *Subject Property* shall generally be in accordance with the *Concept Plan*, depicted in *Exhibit 'B'* of this ordinance, attached hereto and incorporated herein by reference as *Exhibit 'B'*, which is deemed hereby to be a condition of approval of the amended zoning classification for the *Subject Property*;

SECTION 3. That development of the *Subject Property* shall generally be in accordance with the *Density and Development Standards*, outlined in *Exhibit* 'C' of this ordinance, attached hereto and incorporated herein by reference as *Exhibit* 'C', which is deemed hereby to be a condition of

approval of the amended zoning classification for the Subject Property;

SECTION 4. That a *Master Parks and Open Space Plan* for the *Subject Property*, prepared in accordance with this ordinance and consistent with the *Planned Development Concept Plan* described in *Exhibit 'C'* of this ordinance, shall be considered for approval by the City Council following recommendation of the Parks and Recreation Board.

SECTION 5. That development of the *Subject Property* shall be in conformance with the schedule listed below (*except as set forth below with regard to simultaneous processing and approvals*).

- (a) The procedures set forth in the City's subdivision regulations on the date this ordinance is approved by the City, as amended by this ordinance [*including Subsections 5(b) through 5(g) below*], shall be the exclusive procedures applicable to the subdivision and platting of the *Subject Property*.
- (b) The following plans and plats shall be required in the order listed below (except as set forth below with regard to simultaneous processing and approvals). The City Council shall act on an application for a Master Parks and Open Space Plan in accordance with the time period specified in Section 212.009 of the Texas Local Government Code.
 - (1) Master Parks and Open Space Plan
 - (2) Master Plat
 - (3) Preliminary Plat
 - (4) PD Site Plan
 - (5) Final Plat
- (c) Master Parks and Open Space Plan. A Master Parks and Open Space Plan for the Subject Property, as depicted in Exhibit 'B' of this ordinance, prepared in accordance with this ordinance, shall be considered for approval by the City Council following recommendation of the Parks and Recreation Board.
- (d) Master Plat. A Master Plat for the Subject Property, as depicted in Exhibit 'B' of this ordinance, shall be submitted and shall identify the proposed timing of each phase of the proposed development. A Master Plat application may be processed by the City concurrently with a Master Parks and Open Space Plan application for the development.
- (e) *Preliminary Plat.* A *Preliminary Plat* for each phase of the *Subject Property*, as depicted in *Exhibit 'B'* of this ordinance, shall be submitted in accordance with the phasing plan established by the *Master Plat* and shall include a *Treescape Plan* for the phase being *Preliminary Platted*. A *Preliminary Plat* application may be processed by the City concurrently with a *Master Plat* and a *Master Parks and Open Space Plan* application for the development.
- (f) PD Site Plan. A PD Site Plan for each phase of the development of the Subject Property, as depicted in Exhibit 'B' of this ordinance, shall be submitted and shall identify all site/landscape/hardscape plan(s) for all open space, neighborhood parks, trail systems, street buffers and entry features. A PD Site Plan application may be processed by the City concurrently with a Final Plat application for the development.

(g) *Final Plat.* Prior to the issuance of any building permits, a *Final Plat*, conforming to the *Preliminary Plat*, shall be submitted for approval.

SECTION 6. That any person, firm, or corporation violating any of the provisions of this ordinance shall be deemed guilty of a misdemeanor and upon conviction shall be punished by a penalty of fine not to exceed the sum of *Two Thousand Dollars* (\$2,000.00) for each offense and each and every day such offense shall continue shall be deemed to constitute a separate offense;

SECTION 7. That if any section, paragraph, or provision of this ordinance or the application of that section, paragraph, or provision to any person, firm, corporation or situation is for any reason judged invalid, the adjudication shall not affect any other section, paragraph, or provision of this ordinance or the application of any other section, paragraph or provision to any other person, firm, corporation or situation, nor shall adjudication affect any other section, paragraph, or provision of the Unified Development Code, and the City Council declares that it would have adopted the valid portions and applications of the ordinance without the invalid parts and to this end the provisions for this ordinance are declared to be severable;

SECTION 8. The standards in this ordinance shall control in the event of a conflict between this ordinance and any provision of the Unified Development Code or any provision of the City Code, ordinance, resolution, rule, regulation, or procedure that provides a specific standard that is different from and inconsistent with this ordinance. References to zoning district regulations or other standards in the Unified Development Code (including references to the *Unified Development Code*), and references to overlay districts, in this ordinance or any of the Exhibits hereto are those in effect on the date this ordinance was passed and approved by the City Council of the City of Rockwall, Texas;

SECTION 9. That this ordinance shall take effect immediately from and after its passage;

PASSED AND APPROVED BY THE CITY COUNCIL OF THE CITY OF ROCKWALL, TEXAS, THIS THE 3RD DAY OF FEBRUARY, 2025.

	race Johannesen, <i>Mayor</i>
Allesi:	
Kristy Talamus, Otty Dagastan	
Klisty Teague, City Secretary	
APPROVED AS TO FORM:	
Frank J. Garza, <i>City Attorney</i>	
1 st Reading: <u>January 21, 2025</u>	
2 nd Reading: <u>February 3, 2025</u>	
	ATTEST: Kristy Teague, <i>City Secretary</i> APPROVED AS TO FORM: Frank J. Garza, <i>City Attorney</i> 1 st Reading: <u>January 21, 2025</u>

Exhibit 'A':

Legal Description

<u>TRACT 1.</u>

All that certain lot, tract, or parcel of land lying and being situated in the County of Rockwall, State of Texas, located about 3 1/2 miles Northeast of the town of Rockwall, being part of the John M. Gass Survey, Abst. No. 88 and more particularly described by metes and bounds as follows, to-wit:

BEGINNING at an iron pin in the Southeast corner of the John M. Gass Survey, being also the Southwest corner of the J. E. Sherwood Survey and said point located in the middle of a public road;

THENCE SOUTH 89 deg. 45' West 1318 feet distance with survey line and the middle of the road to an iron pin in said road, said point being also the Southeast corner of the Jess Peoples tract;

THENCE NORTH 0 deg. 35' West 3310 feet iron fence being set back about 18 inches East of the Peoples East line continuing on with the Rochell line to an iron pin in a county road;

THENCE EAST 1356.5 feet along middle of road to an iron pin in road;

THENCE SOUTH 835 feet to an iron pin for a corner;

THENCE NORTH 89 deg. 00' West 669 feet with fence line to an original Bois d'Arc stake for a corner;

THENCE SOUTH 00 deg. 15' East 821 feet to an iron pin for a corner;

THENCE SOUTH 89 deg. 45' East 665 feet with a line of old fence post fence line meanders on and off line, corners 10' East of fence post;

THENCE SOUTH 1658' with old hedge row, fence line meanders on and off line to the East and to the West, to the place of beginning containing 89.04 acres as surveyed R.E.L. Halford, County Surveyor by Survey dated July 21, 1962; and being the same land that conveyed by Thomas B. Corrie and wife, Maxine J. Corrie to D.L. Hairston by deed dated August 8, 1962 and of record in Vol. 65 Page 647 of the Deed Records of Rockwall County, Texas,

SAVE AND EXCEPT.

0.08-acre tract located in the Southwest corner of said 89.04-acre tract being more particularly described as follows:

BEGINNING at an iron pin at the Southwest Corner of said 89.04-acre tract in the middle of a country road, said pin also being Southeast corner of said Peoples tract;

THENCE North 0 deg. 35' West a distance of 90.0 ft. to an iron pin for a corner;

THENCE North 89 deg. 45' East a distance of 40.0 ft. to an iron pin for a corner;

THENCE South 0 deg. 35' East for 89 deg. 45' West along said South line and center of public road for a distance of 40.0 ft. to the place of beginning and containing 3600 sq. ft. or .08 acres of land, more or less.

SAVE AND EXCEPT that portion thereof conveyed from Karl W. Erwin and wife, Lenore E. Erwin to Mt. Zion Water Supply Corporation filed April 24, 1968 and recorded in Volume 82, Page 280, Real Property Records, Dallas County, Texas.

SAVE AND EXCEPT that portion thereof conveyed from Karl W. Erwin and wife, Lenore E. Erwin to Mt. Zion Water Supply Corp. filed February 18, 2000 and recorded in Volume 1810, Page 34, Real Property Records, Dallas County,

Exhibit 'A': Legal Description

Texas.

<u>TRACT 2.</u>

All that certain tract or parcel of land situated in Rockwall County, Texas, and being a part of the J.M. GASS SURVEY, Abstract No. 44 located approximately four miles Northeast of the City of Rockwall, Texas, and being a part of the same tract conveyed by Deed to Earl W. Meridith from T.H. Meridith dated December 15, 1928, and recorded in Vol. 39, page 233, Deed Records of Rockwall County, Texas, and being more particularly described as follows:

BEGINNING at an iron pin that is 829.88 feet S 00 03' E from an iron pin set in the center of a County Road, said pin in County road being Northwest corner of a 116.71-acre tract as surveyed by R.E.L. Halford, Rockwall County Surveyor, April 25, 1959.

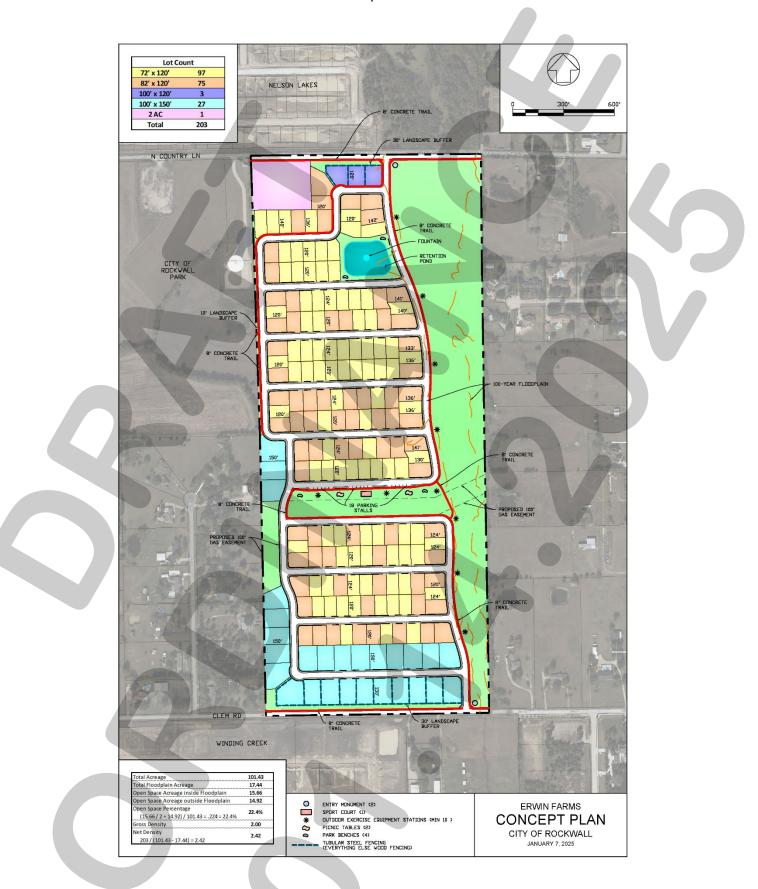
THENCE SOUTH: 0° 25' E a distance of 803.07 feet to a point for a corner;

THENCE SOUTH: 88° 10' W a distance of 667.34 feet to a point for a corner;

THENCE NORTH: 10° 08' W a distance of 824.36 feet to a point for a corner;

THENCE SOUTH: 89° 19' E a distance of 667.74 feet to the place of beginning and containing 12.468 acres of land more or less.

Exhibit 'B': Concept Plan



Z2024-061: Erwin Farms (AG to PD) Ordinance No. 25-<mark>XX</mark>; PD-<mark>XX</mark>

Density and Development Standards.

- (1) <u>Permitted Uses</u>. Unless specifically provided by this Planned Development District ordinance, only those uses permitted within the Single Family 10 (SF-10) District, as stipulated by the *Permissible Use Charts* contained in Article 04, *Permissible Uses*, of the Unified Development Code (UDC), are allowed on the *Subject Property*.
- (2) <u>Lot Composition and Layout</u>. The lot layout and composition shall generally conform to the *Concept Plan* depicted in *Exhibit 'B'* and stated in *Table 1*, which is as follows:

<u>TABLE 1: LC</u>	<u>T COMPOSITION</u>				
Lot Type	Minimum Lot Size	(FT) Minimum Lot Size (SF)	Dwelling Units (#)	Dwelling Units (%)	
А	72' x 120'	8,640 SF	97	47.78%	
В	82' x 120'	9,840 SF	75	36.95%	
С	100' x 120'	12,000 SF	3	01.48%	
D	100' x 150'	15,000 SF	27	13.30%	
E	250' x 250'	87,120 SF	1	00.49%	
		Maximum Permitted Units:	203	100.00%	

<u>Density and Dimensional Requirements</u>. Unless specifically provided by this Planned Development District ordinance, the development standards stipulated by the Single Family 10 (SF-10) District, as specified by Article 05, *District Development Standards*, of the Unified Development Code (UDC) are applicable to all development on the *Subject Property*. The maximum permissible density for the *Subject Property* shall not exceed <u>2.00</u> dwelling units per gross acre of land; however, in no case should the proposed development to exceed 203 units. All lots shall conform to the standards depicted in *Table 2*, which are as follows:

TABLE 2: LOT DIMENSIONAL REQUIREMENTS

	Lot Type (see Concept Plan) ►	Α	В	с	D	E
Minimum Lot Width ⁽¹⁾		72'	82'	100'	100'	250'
Minimum Lot Depth		120'	120'	120'	150'	250'
Minimum Lot Area		8,640 SF	9,840 SF	12,000 SF	15,000 SF	87,120 SF
Minimum Front Yard Setb	ack ^{(2), (5)} & (6)	20'	20'	20'	20'	20'
Minimum Side Yard Setba	ack	6'	6'	6'	6'	6'
Minimum Side Yard Setba	ack Adjacent to a Street ^{(2), (5), & (7)}	20'	20'	20'	20'	20'
Minimum Length of Driver	way Pavement	25'	25'	25'	25'	25'
Maximum Height ⁽³⁾		36'	36'	36'	36'	36'
Minimum Rear Yard Setba	ack ⁽⁴⁾	10'	10'	10'	10'	10'
Minimum Area/Dwelling U	Init (SF) ⁽⁸⁾	2,800 SF	2,800 SF	2,800 SF	2,800 SF	2,800 SF
Maximum Lot Coverage		65%	65%	65%	65%	65%

General Notes:

- ¹: Lots fronting onto curvilinear streets, cul-de-sacs and eyebrows may have the front lot width reduced by 20% as measured at the *Front Yard Building Setback*. Additionally, the lot depth on lots fronting onto curvilinear streets, cul-de-sacs and eyebrows may be reduced by up to ten (10) percent, but shall meet the minimum lot size for each lot type referenced in *Table 1*.
- ²: The location of the *Front Yard Building Setback* as measured from the front property line.
- ³: The *Maximum Height* shall be measured to the eave or top plate (*whichever is greater*) of the single-family home.
- 4: The location of the *Rear Yard Building Setback* as measured from the rear property line.
- 5: Sunrooms, porches, stoops, bay windows, balconies, masonry clad chimneys, eaves and similar architectural features may encroach beyond the *Front Yard Building Setback* by up to ten (10) feet for any property; however, the encroachment shall not exceed five (5) feet on *Side Yard Setbacks*. A sunroom is an enclosed room no more than 15-feet in width that has glass on at least 50% of each of the encroaching faces.
- ⁶: *Type 'A' Lots* that incorporate a *flat-front entry* garage configuration shall be required to have a minimum setback of 25-feet. In addition, no more than 20.00% (*i.e. 21 lots*) of the *Type 'A' Lots* may have a flat-front

entry garage configuration.

- 7: All Corner Lots that back to a lot that fronts onto the same street that the Corner Lot sides to (*i.e. a Keystone Lot*), shall have a side setback that is equal to the front setback of the fronting lot. In addition, no solid fence shall be situated within this setback.
- ⁸: Air-Conditioned Space.
- (3) <u>Building Standards</u>. All development shall adhere to the following building standards:
 - (a) <u>Masonry Requirement</u>. The minimum masonry requirement for the exterior façade of all buildings shall be 100.00% (excluding dormers and walls over roof areas). For the purposes of this ordinance, the masonry requirement shall be limited to full width brick, natural stone, and cast stone. Cementitious fiberboard (e.g. HardiBoard or Hardy Plank) in a horizontal lap-siding, board-and-batten siding, or a decorative pattern (see examples below) may be used for up to 50.00% of the masonry requirement; however, a Specific Use Permit (SUP) may be requested for housing plans that utilize cementitious fiberboard in excess of 50.00% of the masonry requirement.

FIGURE 1: EXAMPLES OF CEMENTITIOUS FIBERBOARD



- (b) <u>*Roof Pitch.*</u> A minimum of an 8:12 roof pitch is required on all structures with the exception of dormers, sunrooms and porches, which shall have a minimum of a 4:12 roof pitch.
- (c) <u>Garage Orientation and Garage Doors</u>. This development shall adhere to the following garage design and orientation requirements
 - (1) <u>Type 'A' Lots</u>. The Type 'A' Lots (i.e. the yellow lots depicted in Exhibit 'B') may be oriented in a traditional swing (or j-swing) garage configuration -- where the two (2) car garage is stated facing the side property line and the driveway swings into the garage in a 'J' configuration. In a traditional swing (or j-swing) garage configuration, a second (single or double) garage door facing the street is permitted if it is behind the width of the double garage door in the traditional swing (or j-swing) configuration. A maximum of 20.00% of these lots (i.e. 19 Lots or 9.36% of the total lots) shall be permitted to be oriented in a flat-front entry configuration -- allowing the garage to be flush with the front façade of the primary structure -- pending the front yard setback is increased to a minimum setback of 25-feet.
 - (2) <u>Type 'B', 'C', 'D' & 'E' Lots</u>. The Type 'B', 'C', 'D' and 'E' Lots (i.e. orange, purple, light blue and pink lots, respectively, as depicted in Exhibit 'B') may be oriented in a traditional swing (or j-swing) garage configuration -- where the two (2) car garage is stated facing the side property line and the driveway swings into the garage in a

'J' configuration. In a *traditional swing* (*or j-swing*) garage configuration, a second (single or double) garage door facing the street is permitted if it is behind the width of the double garage door in the *traditional swing* (*or j-swing*) configuration.

(3) All garage configurations not conforming to the aforementioned garage configurations shall meet the requirements stipulated by Article 06, Parking and Loading, of the Unified Development Code (UDC). In addition, all garage configurations shall have upgraded finishes that consist of the following architectural elements: [1] coach lighting, [2] decorative wood doors or wood overlays on insulated metal doors, [3] include two (2) of the upgraded or enhanced finishes from Figure 3 & 4 below, and [4] driveways that are constructed with ornamental stamped concrete brick pavers, stained finished, or salt finished. [see Figures 1 – 3 for examples of the aforementioned garage and driveway features].

FIGURE 2. EXAMPLE OF COACH LIGHTING



FIGURE 3: EXAMPLES OF UPGRADED OR ENHANCED FINISHES



DIVIDED BAYS



CARRIAGE HARDWARE



CEDAR CLADDING



ORNAMENTAL PAVING

Z2024-061: Erwin Farms (AG to PD) Ordinance No. 25-<mark>XX</mark>; PD-<mark>XX</mark> Page 9

FIGURE 4: EXAMPLES OF UPGRADED GARAGES



<u>Anti-Monotony Restrictions</u>. The development shall adhere to the Anti-Monotony Matrix depicted in *Table 3* below (for spacing requirements see Figures 5 & 6 below).

TABLE 3: ANTI-MONOTONY MATRIX

Lot Type	Minimum Lot Size	Elevation Features	_
A	72' x 120'	(1), (2), (3), (4)	
В	82' x 120'	(1), (2), (3), (4)	
С	100' x 120'	(1), (2), (3), (4)	
D	100' x 150'	(1), (2), (3), (4)	
E	250' x 250'	(1), (2), (3), (4)	

- (a) Identical brick blends or paint colors may not occur on adjacent (*side-by-side*) properties along any block face without at least five (5) intervening homes of differing materials on the same side of the street beginning with the adjacent property and six (6) intervening homes of differing materials on the opposite side of the street.
- (b) Front building elevations shall not repeat along any block face without at least five (5) intervening homes of differing appearance on the same side of the street and six (6)

intervening homes of differing appearance on the opposite side of the street. The rear elevation of homes backing to open spaces or Clem Road or North Country Lane shall not repeat without at least five (5) intervening homes of differing appearance. Homes are considered to have a differing appearance if any of the following two (2) items deviate:

- (1) Number of Stories
- (2) Permitted Encroachment Type and Layout
- (3) Roof Type and Layout
- (4) Articulation of the Front Façade
- (c) Permitted encroachment (*i.e. porches and sunroom*) elevations shall not repeat or be the same along any block face without at least five (5) intervening homes of sufficient dissimilarity on the same side of the street beginning with the home adjacent to the subject property and six (6) intervening homes beginning with the home on the opposite side of the street.
- (d) Each phase of the subdivision will allow for a maximum of four (4) compatible roof colors, and all roof shingles shall be an architectural or dimensional shingle (*3-Tab Roofing Shingles are prohibited*).

FIGURE 5: PROPERTIES LINE UP ON THE OPPOSITE SIDE OF THE STREET. WHERE RED IS THE SUBJECT PROPERTY.



<u>FIGURE 6</u>: PROPERTIES DO NOT LINE UP ON OPPOSITE SIDE OF THE STREET. WHERE RED IS THE SUBJECT PROPERTY.



(4) <u>Fencing Standards</u>. All individual residential fencing and walls shall be architecturally compatible with the design, materials and colors of the primary structure on the same lot, and meet the following standards:

- (a) *Front Yard Fences*. Front yard fences shall be prohibited.
- (b) <u>Wood Fences</u>. All solid fencing shall be constructed utilizing standard cedar fencing materials (*spruce fencing is prohibited*) that are a minimum of ½-inch or greater in thickness. Fences shall be *board-on-board* panel fence that is constructed a minimum of six (6) feet in height and a maximum of eight (8) feet in height. Posts, fasteners, and bolts shall be formed from hot dipped galvanized or stainless steel. All cedar pickets shall be placed on the public side (*i.e. facing streets, alleys, open space, parks, and/or neighboring properties*). All posts and/or framing shall be placed on the private side (*i.e. facing towards the home*) of the fence. All wood fences shall be smooth finished, free of burs and splinters, and be stained and sealed on both sides of the fence. Painting a fence with oil or latex based paint shall be prohibited.
- (c) <u>Wrought Iron/Tubular Steel</u>. Lots located along the perimeter of roadways (*i.e. North Country Lane and Clem Road*), abutting open space contiguous to perimeter roads, greenbelts and parks shall be required to install a wrought iron or tubular steel fence as depicted in the Concept Plan in Exhibit 'B' of this ordinance. Wrought iron/tubular steel fences can be a maximum of six (6) feet in height and a minimum of four (4) feet in height.
- (d) <u>Corner Lots</u>. Corner lot fences (*i.e. adjacent to the street*) shall provide masonry columns evenly spaced along the side and/or rear property line with columns not exceeding 45-foot centers -- that begin at the rear of the property line. A maximum of six (6) foot solid board-on-board panel fence constructed utilizing cedar fencing shall be allowed between the masonry columns along the side and/or rear lot adjacent to a street. The property owner shall be required to maintain both sides of the fence.
- (e) <u>Solid Fences (including Wood Fences)</u>. All solid fences shall incorporate a decorative top rail or cap detailing into the design of the fence.
- (f) <u>Fence in Easements</u>. No fencing shall be constructed in or across a franchise utility or the City of Rockwall's easements.
- (5) Landscape and Hardscape Standards.
 - (a) <u>Landscape</u>. Landscaping shall be reviewed and approved with the PD Site Plan. All Canopy/Shade Trees planted within this development shall be a minimum of four (4) caliper inches in size and all Accent/Ornamental/Under-Story Trees shall be a minimum of four (4) feet in total height. Any residential lot that sides or backs to a major roadway where wrought iron/tubular steel fencing is required, shall also be required to plant a row of shrubs adjacent to the wrought iron/tubular fence within the required 30-foot landscape buffer (*i.e. on the Homeowner's Associations' [HOAs'] property*). These shrubs shall be maintained by the Homeowner's Association (HOA).
 - (b) <u>Landscape Buffers</u>. All landscape buffers and plantings located within the buffers shall be maintained by the Homeowner's Association (HOA). All trail locations shall generally be in accordance with *Exhibit 'B'* of this ordinance.
 - (1) <u>Landscape Buffer and Sidewalks (North Country Lane)</u>. A minimum of a 30-foot landscape buffer shall be provided along North Country Lane (*outside of and beyond any required right-of-way dedication*), and shall incorporate ground cover,

a *built-up* berm and shrubbery along the entire length of the frontage. Berms shall have a minimum height of 30-inches and a maximum height of 48-inches. No berms shall be allowed on water or sanitary sewer lines. In addition, three (3) canopy trees and four (4) accent trees shall be planted per 100-feet of linear frontage. A meandering eight (8) foot trail shall be constructed within the 30-foot landscape buffer.

- (2) <u>Landscape Buffer and Sidewalks (Clem Road)</u>. A minimum of a 30-foot landscape buffer shall be provided along Clem Road (*outside of and beyond any required right-of-way dedication*), and shall incorporate ground cover, a *built-up* berm and shrubbery along the entire length of the frontage. Berms shall have a minimum height of 30-inches and a maximum height of 48-inches. No berms shall be allowed on water or sanitary sewer lines. In addition, three (3) canopy trees and four (4) accent trees shall be planted per 100-feet of linear frontage. A meandering eight (8) foot trail shall be constructed within the 30-foot landscape buffer.
- (3) <u>Landscape Buffer Adjacent to Open Spaces and Public Parks</u>. A minimum of a ten (10) foot landscape buffer shall be provided along the roadway adjacent to the public park. This landscape buffer shall incorporate ground cover and shrubbery along the entire length of the adjacent street frontage. In addition, one (1) canopy tree and one (1) accent tree shall be planted per 50-linear feet.
- (c) <u>Street Trees</u>. The Homeowner's Association (HOA) shall be responsible for the maintenance of all street trees and will be required to maintain a minimum of 14-feet vertical clearance height for any trees overhanging a public right-of-way. Street trees shall be planted a minimum of five (5) feet from public water, sanitary sewer and storm lines that are less than ten (10) inches in size, and ten (10) feet from public water, sanitary sewer, and storm lines that are ten (10) inches and greater. In addition, no street trees shall be allowed to be located within public right-of-way. All street trees shall be reviewed with the PD Site Plan.
- (d) <u>Residential Lot Landscaping</u>. Prior to the issuance of a Certificate of Occupancy (CO), any residential lots depicted on *Exhibit 'B'* shall be landscaped with a minimum of two (2), four (4) inch caliper canopy trees (as measured per Article 08, Landscape and Fence Standards, of the Unified Development Code [UDC]) within the front yard. In addition, corner lots shall be required to add a minimum of one (1), four (4) inch caliper canopy trees (as measured per Article 08, Landscape and Fence Standards, of the Unified Development Code [UDC]) within the front yard. In addition, corner lots shall be required to add a minimum of one (1), four (4) inch caliper canopy trees (as measured per Article 08, Landscape and Fence Standards, of the Unified Development Code [UDC]) within the side yard facing the street.
- (e) <u>Irrigation Requirements</u>. Irrigation shall be installed for all required landscaping located within detention areas, common areas, landscape buffers and/or open space. Irrigation installed in these areas shall be designed by a Texas licensed irrigator or landscape architect and shall be maintained by the Homeowner's Association (HOA).
- (f) <u>Hardscape</u>. Hardscape plans indicating the location of all sidewalks and trails shall be reviewed and approved with the *PD Site Plan*.
- (6) <u>Street</u>. All streets (*excluding drives, fire lanes and private parking areas*) shall be built according to City street standards.

Page 13

- (7) <u>Parallel Parking</u>. All parallel parking shall be a minimum of 22' x 9' face-to-face, be within a *Parking Maintenance Easement*, built to the City's design standards, and be maintained by the Homeowner's Association (HOA).
- (8) <u>Lighting</u>. Light poles shall not exceed 20-feet in total height (*i.e. base and lighting standard*). All fixtures shall be directed downward and be positioned to contain all light within the development area.
- (9) <u>Sidewalks</u>. All sidewalks adjacent to a street shall be a maximum of two (2) feet inside the right-of-way line and be five (5) feet in overall width; however, trails adjacent to residential lots -- as depicted in Exhibit 'B' of this ordinance -- shall be eight (8) feet in width and shall be permitted to extend up to two (2) feet outside the right-of-way, inside the residential lot, in a pedestrian access easement.
- (10) <u>Buried Utilities</u>. New distribution power-lines required to serve the Subject Property and the existing power-lines adjacent to North Country Lane shall be placed underground, whether such lines are located internally or along the perimeter of the Subject Property, unless otherwise authorized by the City Council. Temporary power-lines constructed across undeveloped portions of the Subject Property to facilitate development phasing and looping may be allowed above ground, but shall not be considered existing lines at the time the area is developed, and if they are to become permanent facilities, such lines shall be placed underground pursuant to this paragraph. Franchise utilities shall be placed within a ten (10) foot public utility easement behind the sidewalk, between the home and the property line.
- (11) <u>Open Space</u>. The development shall consist of a minimum of 20.00% open space (or a minimum of 20.286-acres -- as calculated by the formula stipulated in the Comprehensive Plan), and generally conform to the Concept Plan contained in Exhibit 'B' of this ordinance. All open space areas (including landscape buffers) shall be included in the open space calculation, and maintained by the Homeowner's Association (HOA).
- (12) <u>*Trails.*</u> A minimum of an eight (8) foot concrete trail system shall be constructed generally in the same location as the trail system depicted in *Exhibit* 'B' of this ordinance.

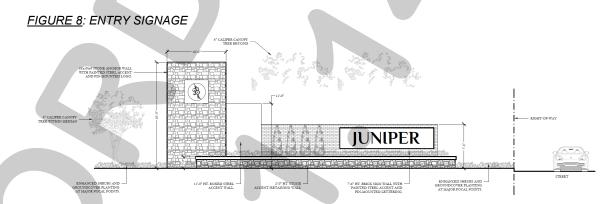
Page 14

(13) <u>Amenities</u>. Amenities shall be constructed in generally the same areas as depicted in *Exhibit 'B'* of this ordinance, and shall be maintained by the Homeowner's Association (HOA). The design and layout of the amenities shall be approved with the *PD Site Plan*; however, the proposed outdoor exercise equipment stations along the trail system shall consist of equipment of a quality that is better than or equal to the equipment in the representative photo in *Figure 7* below. The amenities will feature at least ten (10) outdoor exercise equipment stations with at least one piece of exercise equipment per station, one (1) multi-use sport court (e.g. pickle ball and basketball court), one (1) retention pond with fountain, two (2) picnic tables, and four (4) benches.



FIGURE 7: OUTDOOR EXERCISE EQUIPMENT

(14) <u>Neighborhood Signage and Enhancements</u>. Permanent subdivision identification signage shall be required at all major entry points for the proposed subdivision. Final design and location of any entry features shall be reviewed and approved with the PD Site Plan; however, the design shall be substantial and at a minimum be equal to or better than the monument signage depicted in Figure 8. The developer shall provide enhanced landscaping areas at all entry points to the Subject Property. The final design of these areas shall be provided on the PD Site Plan.



(15) <u>Homeowner's Association (HOA)</u>. A Homeowner's Association (HOA) shall be created to enforce the restrictions established in accordance with the requirements of Section 38-15

Exhibit 'C':

Density and Development Standards

of the *Subdivision Regulations* contained within the Municipal Code of Ordinances of the City of Rockwall. The HOA shall also maintain all private neighborhood parks, trails, open space and common areas (*including drainage facilities*), floodplain areas, irrigation, landscaping, screening fences and neighborhood signage associated with this development. These areas are required to be delineated on the *PD Site Plan*.

(16) <u>Variances</u>. The variance procedures and standards for approval that are set forth in the Unified Development Code (UDC) shall apply to any application for variances to this ordinance.

Page 16



CITY OF ROCKWALL

PLANNING AND ZONING COMMISSION MEMORANDUM

PLANNING AND ZONING DEPARTMENT 385 S. GOLIAD STREET • ROCKWALL, TX 75087 PHONE: (972) 771-7745 • EMAIL: PLANNING@ROCKWALL.COM

TO:	Planning and Zoning Commission
DATE:	January 14, 2025
APPLICANT:	Tzemach Moshe Kalmenson
SUBJECT:	Z2024-062; Amendment to Planned Development District 50 (PD-50)

On December 13, 2024, the applicant, Tzemach Moshe Kalmenson, submitted an application requesting that Planned Development District 50 (PD-50) be amended to incorporate an additional 0.2010-acre tract of land (i.e. part of Block 29 of the Garner Addition) and amend the land uses to allow the Church/House of Worship land use through a Specific Use Permit (SUP) in the district. According to the applicant's letter, the intent of the request -- if approved -- is to return to the Planning and Zoning Commission and City Council with a subsequent request for a Specific Use Permit (SUP) to allow a Church/House of Worship at 917 N. Goliad Street/918 N. Alamo Road. The applicant has also provided a concept plan showing how the Church/House of Worship would be laid out on this property; however, this concept plan is not being considered with this request. According to Article 13, Definitions, of the Unified Development Code (UDC) the definition of the Church/House of Worship land use is a "...facility or area primarily used for religious gatherings, ceremonies, and worship services. It typically includes a sanctuary or worship hall, administrative offices, classrooms for religious education, and often ancillary facilities such as a fellowship hall, kitchen, and parking lot. These facilities serve as places for spiritual practice, community gatherings, and religious observance for adherents of a particular faith or denomination." Planned Development District 50 (PD-50) is a highly restrictive zoning district that was originally created to allow the residential properties along N. Goliad Street [SH-205] the flexibility to convert to a live/work or non-residential land use permitted within the Residential-Office (RO) District. Over the years, the zoning district has been amended to add land uses that are not typically permitted within the Residential-Office (RO) District (e.g. Antique/Collectable Sales, Banquet Facility, Animal Clinic for Small Animals, and/or General Personal Service) on a case-bycase basis through a Specific Use Permit (SUP). In reviewing the applicant's request, staff acknowledges that given the scale and traffic generated by a Church/House of Worship, this land use may not be an appropriate land use for all properties within the district, and, that by allowing this land use through a Specific Use Permit (SUP), the Planning and Zoning Commission and City Council retain discretion to determine if a Church/House of Worship is an appropriate land use for a particular property in the district.

As the proposed zoning case involves incorporating additional land and modifying the land uses permitted within Planned Development District 50 (PD-50), staff has notified all property owners and residents within the Planned Development District. In addition, staff mailed out notifications to all property owners and occupants within 500-feet of the boundary of Planned Development District 50 (PD-50), and to all Homeowner's Associations (HOAs) within 1,500-feet of the boundaries of the district (*i.e. Lakeview Summit, The Preserve, and Caruth Lakes Homeowner's Associations*). This was done in accordance with the requirements of Subsection 02.03(A), *Notice of Public Hearing*, of Article 11, *Development Applications and Review Procedures*, of the Unified Development Code (UDC). Of the 382 notices mailed, staff has received four (4) notices in opposition to the applicant's request. Should the Planning and Zoning Commission have any questions, staff will be available at the meeting on <u>January 14, 2025</u>.

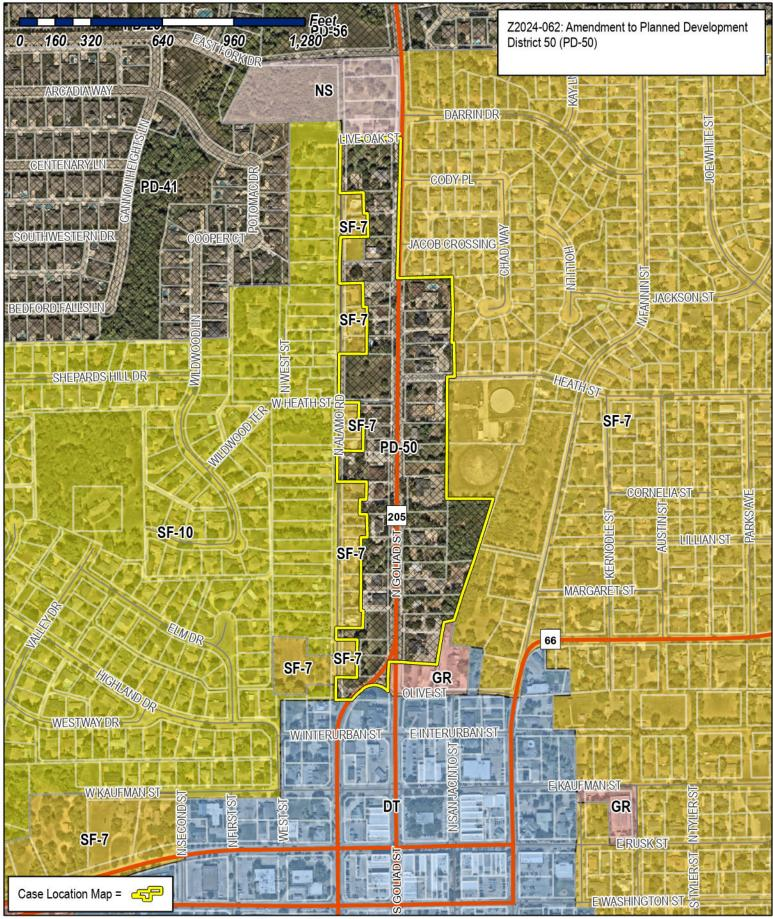
	DEVELOPMENT APPLICAT City of Rockwall Planning and Zoning Department 385 S. Goliad Street Rockwall, Texas 75087	ΓΙΟΝ	PLANNII <u>NOTE:</u> T CITY UN SIGNED DIRECTO	JSE ONLY NG & ZONING CASE NO. HE APPLICATION IS NO TIL THE PLANNING DIRI BELOW. DR OF PLANNING: GINEER:	T CONSIDERED ACCEP	
PLEASE CHECK THE APP	PROPRIATE BOX BELOW TO INDICATE THE TYPE OF L	DEVELOPME	NT REQU	EST [SELECT ONLY C	NE BOX]:	
□ FINAL PLAT (\$300.0 □ REPLAT (\$300.00 + □ AMENDING OR MIN □ PLAT REINSTATEM SITE PLAN APPLICAT □ SITE PLAN (\$250.00	00.00 + \$15.00 ACRE) ¹ T (\$200.00 + \$15.00 ACRE) ¹ 00 + \$20.00 ACRE) ¹ \$20.00 ACRE) ¹ NOR PLAT (\$150.00) MENT REQUEST (\$100.00) 70N FEES:	ZONIN SPEC PD DE OTHER A TREE VARIA NOTES: N DETER: N DETER A \$1,000.	IG CHANG IFIC USE I EVELOPMI IPPLICAT REMOVA INCE REC MINING THE I MOUNT. FOR MOUNT. FOR MOUNT. FOR	TION FEES: GE (\$200.00 + \$15.00 A PERMIT (\$200.00 + \$1 ENT PLANS (\$200.00 - ION FEES: L (\$75.00) RUEST/SPECIAL EXCE FEE, PLEASE USE THE EXAC REQUESTS ON LESS THAN BE ADDED TO THE APPL ON WITHOUT OR NOT IN CO	5.00 ACRE) 1 & 2 + \$15.00 ACRE) 1 EPTIONS (\$100.00) 2 ET ACREAGE WHEN MULTIP ONE ACRE, ROUND UP TO C ICATION FEE FOR ANY RE	NE (1) ACRE.
PROPERTY INFORI	MATION [PLEASE PRINT]					
ADDRESS	917 N Goliad, Rockwall TX 75087 / 91	18 N Alam	no Rd			
SUBDIVISION				LOT	BLOCK	
GENERAL LOCATION	N Goliad Corridor					
ZONING, SITE PLA	N AND PLATTING INFORMATION [PLEASE F	RINT]				
CURRENT ZONING	PD 50: R/O	CURREN	TUSE	Residential		
PROPOSED ZONING	House of Worship Allowance w/SUP	PROPOSE	DUSE	House of Wo	orship	
ACREAGE	.3 /.2 LOTS [CURRENT]			LOTS [PROP	POSED]	
REGARD TO ITS APP RESULT IN THE DENI	ATS: BY CHECKING THIS BOX YOU ACKNOWLEDGE THAT ROVAL PROCESS, AND FAILURE TO ADDRESS ANY OF ST AL OF YOUR CASE.	AFF'S COMME	NTS BY TH	IE DATE PROVIDED ON	THE DEVELOPMENT C	EXIBILITY WITH CALENDAR WILL

OWNER		
CONTACT PERSON	CONTACT PERSON	Tzemach Moshe Kalmenson
ADDRESS	ADDRESS	1950 Hidden Valley
CITY, STATE & ZIP	CITY, STATE & ZIP	Rockwall, TX 75087
PHONE	PHONE	469-350-5735
E-MAIL	E-MAIL	rabbi@jewishrockwall.com

NOTARY VERIFICATION [REQUIRED] BEFORE ME, THE UNDERSIGNED AUTHORITY, ON THIS DAY PERSONALLY APPEARED THE MOULD A MOULD

S TO COVER THE 20 24 BY SIG. INFORMATION CONTAINED WITHIN THIS APPLICATION	RPOSE OF THIS APPLICATION; ALL INFORMATION SUBMITTED HE COST OF THIS APPLICATION, HAS BEEN PAID TO THE CITY OF RO NING THIS APPLICATION, I AGREE THAT THE CITY OF ROCKWA TO THE PUBLIC. THE CITY IS ALSO AUTHORIZED AND PER- DIVIDUE POPODIO IN TRADICIDATED OF IN DESEMBLES TO A	OCKWALL ON THIS THE DAY OF LL (I.E. "CITY") IS AUTHORIZED AND PERMITTED TO PROVIDE MITTED TO REPRODUCE ANY COPYRIGHTED INFORMATION
	s the <u>II</u> day of <u>DECEMMEN</u> , 20 <u>U</u>	SAVANNAH KATE RUSHING Notary ID #134560027 My Commission Expires September 18, 2027
NOTARY PUBLIC IN AND FOR THE STATE OF TEXAS	Spanny	MY COMMISSION EXPIRES ON 18-21

DEVELOPMENT APPLICATION • CITY OF ROCKWALL • 385 SOUTH GOLIAD STREET • ROCKWALL, TX 75087 • [P] (972) 771-7745





City of Rockwall Planning & Zoning Department 385 S. Goliad Street Rockwall, Texas 75087 (P): (972) 771-7745 (W): www.rockwall.com

The City of Rockwall GIS maps are continually under development and therefore subject to change without notice. While we endeavor to provide timely and accurate information, we make no guarantees. The City of Rockwall makes no warranty, express or implied, including warranties of merchantability and fitness for a particular purpose. Use of the information is the sole responsibility of the user.



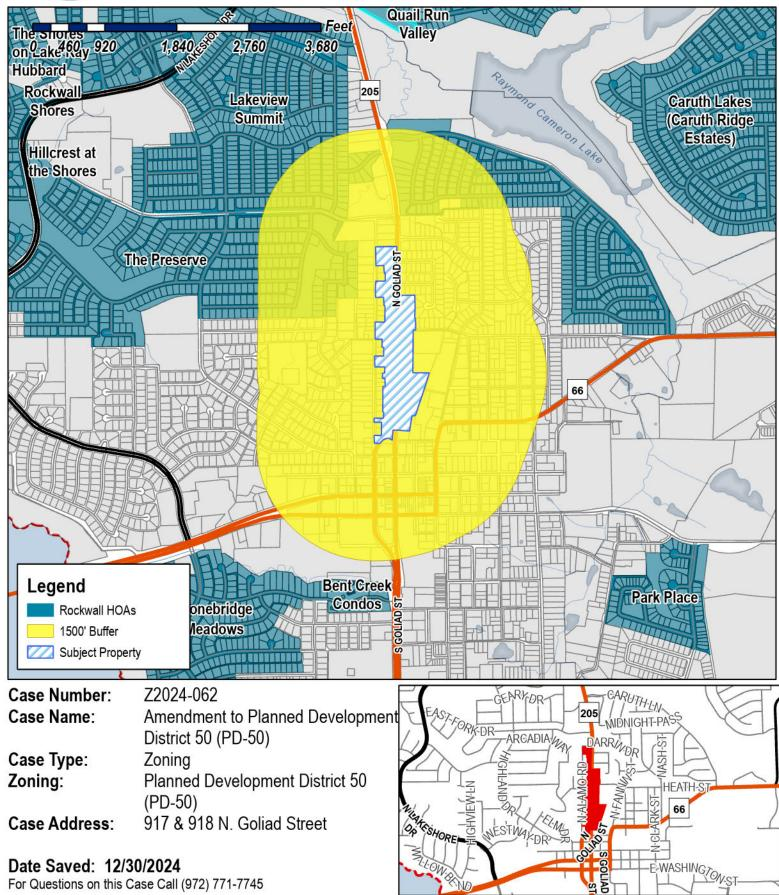
City of Rockwall Planning & Zoning Department 385 S. Goliad Street Rockwall, Texas 75087

(P): (972) 771-7745

(W): www.rockwall.com

The City of Rockwall GIS maps are continually under development and therefore subject to change without notice. While we endeavor to provide timely and accurate information, we make no guarantees. The City of Rockwall makes no warranty, express or implied, including warranties of merchantability and fitness for a particular purpose. Use of the information is the sole responsibility of the user.





For Questions on this Case Call (972) 771-7745

Zavala, Melanie
Miller, Ryan; Lee, Henry; Ross, Bethany; Guevara, Angelica
Neighborhood Notification Program [Z2024-062]
Wednesday, December 18, 2024 4:24:49 PM
HOA Map (12.13.2024).pdf Public Notice (12.16.2024).pdf

HOA/Neighborhood Association Representative:

Per your participation in the <u>Neighborhood Notification Program</u>, you are receiving this notice to inform your organization that a zoning case has been filed with the City of Rockwall that is located within 1,500-feet of the boundaries of your neighborhood. As the contact listed for your organization, you are encouraged to share this information with the residents of your subdivision. Please find the attached map detailing the property requesting to be rezoned in relation to your subdivision boundaries. Additionally, below is the summary of the zoning case that will be published in the Rockwall Herald Banner on <u>Friday</u>, <u>December 20, 2024</u>. The Planning and Zoning Commission will hold a public hearing on <u>Tuesday</u>, <u>January 14, 2025 at 6:00 PM</u>, and the City Council will hold a public hearing on <u>Tuesday</u>, <u>January 21, 2025 at 6:00 PM</u>. Both hearings will take place at 6:00 PM at City Hall, 385 S. Goliad, Rockwall, TX 75087.

All interested parties are encouraged to submit public comments via email to <u>Planning@rockwall.com</u> at least 30 minutes in advance of the meeting. Please include your name, address, and the case number your comments are referring to. These comments will be read into the record during each of the public hearings. Additional information on all current development cases can be found on the City's website: <u>https://sites.google.com/site/rockwallplanning/development/development-cases.</u>

Z2024-062: Amendment to PD-50

Hold a public hearing to discuss and consider a request by Tzemach Moshe Kalmenson for the approval of a <u>Zoning Change</u> amending Planned Development District 50 (PD-50) [Ordinance No. 23-60] for the purpose of allowing the House of Worship land use by Specific Use Permit (SUP) within the district being a 21.266-acre tract of land situated within the S. S. McCurry Survey, Abstract No. 146 and B. F. Boydston Survey, Abstract No. 14, City of Rockwall, Rockwall County, Texas, zoned Planned Development District 50 (PD-50) for Residential-Office (RO) District land uses, situated within the North Goliad Corridor Overlay (NGC OV) District, generally located along N. Goliad Street [SH-205] north of Olive Street and south of Live Oak Street, and take any action necessary.

Thank you,

Melanie Zavala

Planning & Zoning Coordinator | Planning Dept.| City of Rockwall 385 S. Goliad Street | Rockwall, TX 75087 <u>Planning & Zoning Rockwall</u> 972-771-7745 Ext. 6568 City of Rockwall

Planning & Zoning Department 385 S. Goliad Street

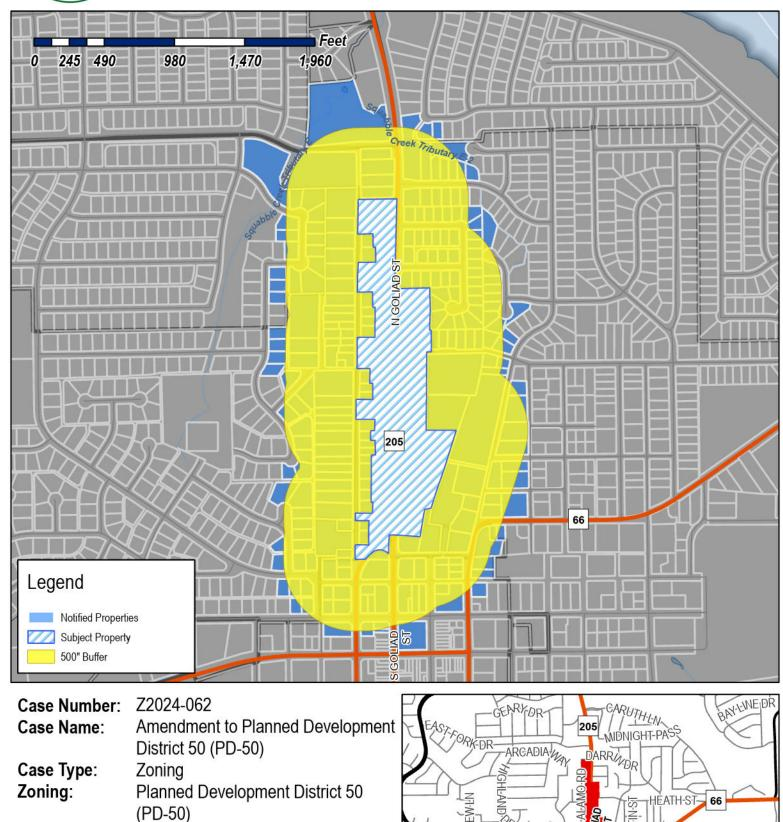
Rockwall, Texas 75087

(W): www.rockwall.com

(P): (972) 771-7745

The City of Rockwall GIS maps are continually under development and therefore subject to change without notice. While we endeavor to provide timely and accurate information, we make no guarantees. The City of Rockwall makes no warranty, express or implied, including warranties of merchantability and fitness for a particular purpose. Use of the information is the sole responsibility of the user.





AKESHOP

Q

BEKAUFMAN-S

EWASHINGTON

Case Address: 917 & 918 N. Goliad Street

Date Saved: 12/30/2024

For Questions on this Case Call: (972) 771-7745

RESIDENT 100 E HEATH ROCKWALL, TX 75087

RHODES NANCY CLAYCOMB 1003 HOLLI LN ROCKWALL, TX 75087

MUMMEY MAURICE E ETUX 1010 HOLLI LANE ROCKWALL, TX 75087

> RESIDENT 104 W KAUFMAN ROCKWALL, TX 75087

MBK3 PROPERTY HOLDING CO LLC 105 OLIVE ST ROCKWALL, TX 75087

MANLEY MICHAEL J AND MARY F 1065 MIDNIGHT PASS ROCKWALL, TX 75087

> TANG SHIFANG AND HAO DENG 1079 MIDNIGHT PASS ROCKWALL, TX 75087

CURANOVIC JOHN 109 ELM CREST DR ROCKWALL, TX 75087

WAGNER GERALD P 112 LOS PECES GUN BARRELL, TX 75156

STORY CATHERINE C 117 E HEATH ST ROCKWALL, TX 75087 PAREDES FERNANDO 1001 HOLLI LANE ROCKWALL, TX 75087

RESIDENT 1005 HOLLI LN ROCKWALL, TX 75087

RESIDENT 102 W KAUFMAN ROCKWALL, TX 75087

CONFIDENTIAL OWNER 105 E KAUFMAN ST ROCKWALL, TX 75087

WIMPEE JOE 105 W KAUFMAN ST ROCKWALL, TX 75087

RESIDENT 107 E KAUFMAN ROCKWALL, TX 75087

RESIDENT 108 INTERURBAN ROCKWALL, TX 75087

RESIDENT 109 N GOLIAD ROCKWALL, TX 75087

HILL TOBY VERN H & ANGELA DAWN 113 E HEATH ST ROCKWALL, TX 75087

GARRISON MONA AND RONALD 119 E HEATH STREET ROCKWALL, TX 75087 RESIDENT 1001 N GOLIAD ROCKWALL, TX 75087

RESIDENT 101 E RUSK ROCKWALL, TX 75087

CALLIER JENNA AND LOGAN 104 RUSH CREEK HEATH, TX 75032

> 105 N ALAMO LLC 105 N ALAMO ROCKWALL, TX 75032

> RESIDENT 106 W KAUFMAN ROCKWALL, TX 75087

> MORGAN JEFFREY E 1071 MIDNIGHT PASS ROCKWALL, TX 75087

> RESIDENT 109 E KAUFMAN ROCKWALL, TX 75087

RESIDENT 111 N GOLIAD ST ROCKWALL, TX 75087

RESIDENT 115 E HEATH ST ROCKWALL, TX 75087

SFR TEXAS ACQUISITIONS 3 LLC 120 S RIVERSIDE PLAZA #2000 CHICAGO, IL 60606

HPA TEXAS SUB 2017-1 LLC 120 S RIVERSIDE PLZ STE 2000 CHICAGO, IL 60606

DAFFRON JAMES R AND DEBBIE A 12207 DARK HOLLOW RD ROCKWALL, TX 75087

> VANDERSLICE ROBERT 1408 S LAKESHORE DRIVE ROCKWALL, TX 75087

THE CANO REAL ESTATE INVESTMENT GROUP, LLC 1445 FAIRLAKES POINTE DR ROCKWALL, TX 75087

> WRIGHT JOHN M & SUSAN L 1605 SEASCAPE CT ROCKWALL, TX 75087

BARNETT JOSEPH RODNEY & LADONNA **1855 HIDDEN HILLS** ROCKWALL, TX 75087

> BLACK SHIRLEY M **193 PORT SAINT CLAIRE** ARANSAS PASS, TX 78336

RESIDENT **196 JACOB CROSSING** ROCKWALL, TX 75087

RESIDENT 198 CODY PLACE ROCKWALL, TX 75087

KEANE PARKER F 199 CODY PL ROCKWALL, TX 75087

FITE CENTRE LLC **1200 FRONTIER TRAIL** ROCKWALL, TX 75032

380 PROPERTY INC 12207 DARK HOLLOW RD ROCKWALL, TX 75087

ESTATE OF DOSVILLE PEOPLES 1410 S GOLIAD ST APT 1707 ROCKWALL, TX 75087

DOUBLE T VENTURES LLC 1500 S KREYMER LN WYLIE, TX 75098

1690 LAKE FOREST DR ROCKWALL, TX 75087

CARLON WILLIAM ANDREW **192 JACOB CROSSING** ROCKWALL, TX 75087

RESIDENT 194 CODY PLACE

STEWART DEBORAH LYNN 196 DARRIN DR ROCKWALL, TX 75087

KANSIER GAYLE 198 DARRIN DR ROCKWALL, TX 75087

CHARLES & JANE SIEBERT LIVING TRUST CHRISTOPHER CHARLES SIEBERT & JANE M **SIEBERT - TRUSTEES 199 JACOB XING** ROCKWALL, TX 75087

RAC OF ROCKWALL LLC 1220 CRESTCOVE ROCKWALL, TX 75087

LEAL CAROL RHEA 1307 RIDGE ROAD #2317 ROCKWALL, TX 75087

STRATEGIC MANAGEMNET SERVICES LLC 14124 EDGECREST DR DALLAS, TX 75254

> RAYWAY PROPERTIES LLC 1572 N MUNSON RD ROYSE CITY, TX 75189

ARISTA KAUFMAN LLC 1717 MAIN STREET SUITE 2950 DALLAS, TX 75201

FRYFR WILLIAM LIILAND LAUREN S **193 JACOB CROSSING** ROCKWALL, TX 75087

> CROY DANNY L 195 CODY PL ROCKWALL, TX 75087

GALLEGOS JUAN ADOLFO 197 DARRIN DR ROCKWALL, TX 75087

RESIDENT 199 DARRIN DR ROCKWALL, TX 75087

917 PROPERTIES LLC 2 MANOR COURT HEATH, TX 75032

ROCKWALL, TX 75087

CGC GROUP INC

VANILLA BEAN PROPERTIES SERIES 5 LLC 2 MANOR COURT HEATH, TX 75032

> RESIDENT 201 OLIVE ST ROCKWALL, TX 75087

CITY LIFT STATION 201 E WASHINGTON ST ROCKWALL, TX 75087

RESIDENT 202 INTERURBAN ST ROCKWALL, TX 75087

LOVELL CHRISTINE MARRE AND JOSHUA 202 E HEATH ROCKWALL, TX 75087

> CLAY KAREN L 203 CODY PL ROCKWALL, TX 75087

> RESIDENT 203 N ALAMO ROCKWALL, TX 75087

> PHILLIPS TERESA 204 JACOB CROSSING ROCKWALL, TX 75087

NBN COMMERCIAL GROUP LLC 2040 N BELT LINE RD STE 400 MESQUITE, TX 75150

> RUDOLPH COLLIN J 206 DARRIN DRIVE ROCKWALL, TX 75087

RESIDENT 200 JACOB CROSSING ROCKWALL, TX 75087

MCWHIRTER CRAIG L 201 DARRIN DR ROCKWALL, TX 75087

LUSH BEAUTY SALON 201 N ALAMO RD ROCKWALL, TX 75087

MILLER ROBERT AND KATY 202 CODY PL ROCKWALL, TX 75087

LAZY DALE PARTNERS LP 202 NORTH SAN JACINTO ROCKWALL, TX 75087

DAVIS ROBERT C 203 DARRIN ROCKWALL, TX 75087

NELSON THERESE D 204 DARRIN DR ROCKWALL, TX 75087

RESIDENT 204 N WEST ST ROCKWALL, TX 75087

DRAKE EDWARD J II & JENNIFER R 205 DARRIN DRIVE ROCKWALL, TX 75087

> PRITCHETT JOHNETTA 206 W HEATH ST ROCKWALL, TX 75087

SELLERS ROBERT STEVEN 200 DARRIN DRIVE ROCKWALL, TX 75087

COMMUNITY BANK 201 E KAUFMAN ST ROCKWALL, TX 75087

MEYERS STUART A & BRENDA S 2010 INDUSTRIAL BLVD STE 611 ROCKWALL, TX 75087

> GANDY GEORGIA KNEL 202 DARRIN DR ROCKWALL, TX 75087

RESIDENT 203 JACOB CROSSING ROCKWALL, TX 75087

BLANKENSHIP JAMES WISE & LISA 203 E HEATH ST ROCKWALL, TX 75087

PENRY TROY D AND ELIZABETH A 204 HARRIS DR ROCKWALL, TX 75087

> RESIDENT 204 W HEATH ST ROCKWALL, TX 75087

BASCO JUSTIN AND PAMELA 206 CODY PL ROCKWALL, TX 75087

> RESIDENT 207 DARRIN DR ROCKWALL, TX 75087

RESIDENT 207 JACOB CROSSING ROCKWALL, TX 75087

ADAMS FAITH INVESTMENT LLC 208 SUMMIT RIDGE ROCKWALL, TX 75087

> CONFIDENTIAL 210 CODY PL ROCKWALL, TX 75087

SHIPLEY JASON P & ELIZABETH 212 JACOB XING ROCKWALL, TX 75087

> MURRAY JOHN DAVID 215 CODY PLACE ROCKWALL, TX 75087

> HILLTOP ESCAPES INC 2234 RANDAS WAY ROCKWALL, TX 75087

SEYMORE INVESTMENTS LLC 242 C NATIONAL DR ROCKWALL, TX 75032

WEST MICHAEL 299 SHENNENDOAH LANE ROCKWALL, TX 75087

ORTAMOND DONALD J & JANA R 301 MARGARET ST ROCKWALL, TX 75087

> RESIDENT 301 N GOLIAD ST ROCKWALL, TX 75087

MITCHELL KELLI A & RYAN S WENZEL 207 CODY PL ROCKWALL, TX 75087

RESIDENT 208 W HEATH ST ROCKWALL, TX 75087

RESIDENT 211 JACOB CROSSING ROCKWALL, TX 75087

FOSTER EDWARD M & TERI L 214 CODY PL ROCKWALL, TX 75087

DAVIS RICHARD S & LYNDELL R 2175 LAKE FOREST DR ROCKWALL, TX 75087

> KHATER CHARLES ETUX 2368 E FM 552 ROCKWALL, TX 75087

HOLLON GREGORY D 2778 S FM 549 ROCKWALL, TX 75032

RESIDENT 301 HIGHLAND DR ROCKWALL, TX 75087

BEDFORD TERRI W 301 N ALAMO RD ROCKWALL, TX 75087

RESIDENT 301 N SAN JACINTO ROCKWALL, TX 75087 RESIDENT 208 JACOB CROSSING ROCKWALL, TX 75087

HENSON ORA LOUISE 209 DARRIN DR ROCKWALL, TX 75087

CALDWELL KARISSA A 211 CODY PLACE ROCKWALL, TX 75087

WELLS LEE E & LYNDA S 2146 HARRELL STREET GREENVILLE, TX 75402

DUZAN TIMOTHY AND ANGELA 219 CODY PL ROCKWALL, TX 75087

ROCKWALL RUSTIC RANCH LLC 240 WILLOWCREST ROCKWALL, TX 75032

TTAAM N ALAMO SERIES LLC 2801 NETWORK BLVD STE 300 FRISCO, TX 75034

AUSTIN MICHAEL CAIN 2005 TRUST 301 COOPER COURT ROCKWALL, TX 75087

> RESIDENT 301 N FANNIN ST ROCKWALL, TX 75087

> FERRIS BETH 301 WILDWOOD LN ROCKWALL, TX 75087

MATTINGLY LESLIE G AND JENNIFER S TRUSTEES 2023 G J MATTINGLY REVOCABLE TRUST 302 ARCADIA WAY ROCKWALL, TX 75087

> WARREN PEGGY E 302 HIGHLAND DR ROCKWALL, TX 75087

JOY LUTHERAN CHURCH 302 N GOLIAD ST ROCKWALL, TX 75087

SOLIS JOHNNY & JULIE 3021 RIDGE RD SUITE A BOX 93 ROCKWALL, TX 75032

WILLIAMS RONALD DAVID AND PATRICIA 303 ELM DR ROCKWALL, TX 75087

> ANGLE GLENDA ANNE 303 WILDWOOD LN ROCKWALL, TX 75087

RESIDENT 304 WILLIAMS ST ROCKWALL, TX 75087

RESIDENT 304 N SAN JACINTO ROCKWALL, TX 75087

RESIDENT 305 N FANNIN ST ROCKWALL, TX 75087

STANLEY PAUL & SHERI 306 HIGHLAND DR ROCKWALL, TX 75087 LOFTUS GERALDINE J 302 E MARGARET ST ROCKWALL, TX 75087

RESIDENT 302 N FANNIN ST ROCKWALL, TX 75087

RESIDENT 302 N SAN JACINTO ROCKWALL, TX 75087

RESIDENT 303 WILLIAMS ST ROCKWALL, TX 75087

WHITE SANDRA JEAN 303 HIGHLAND DR ROCKWALL, TX 75087

CRAWFORD STEVE 3033 NECHES CORPUS CHRISTI, TX 78414

GLASS KATHLEEN J 304 ELM DR ROCKWALL, TX 75087

STEFANKIEWICZ STEPHANIE MARIE & JASON DUANE 304 W KAUFMAN ST ROCKWALL, TX 75087

> KING BOBBY R ETUX 305 WILDWOOD LN ROCKWALL, TX 75087

RESIDENT 306 N FANNIN ST ROCKWALL, TX 75087 JOHNSON AMANDA DAWN 302 ELM DRIVE ROCKWALL, TX 75087

JOY LUTHERAN CHURCH 302 N GOLIAD ST ROCKWALL, TX 75087

CRANE KATHERINE LYNN 302 W KAUFMAN ST ROCKWALL, TX 75087

> SMITH WENDY 303 DERICK DR FATE, TX 75189

RESIDENT 303 N ALAMO ROCKWALL, TX 75087

RESIDENT 304 HIGHLAND DR ROCKWALL, TX 75087

BLANCK SETH AND LACY 304 N CLARK ST ROCKWALL, TX 75087

WHITE RUNELLE 305 HIGHLAND DR ROCKWALL, TX 75087

RESIDENT 306 ELM DR ROCKWALL, TX 75087

SHIPMAN CLAYTON AUSTIN 306 WILLIAMS ST ROCKWALL, TX 75087 RESIDENT 307 N FANNIN ST ROCKWALL, TX 75087

SCHWEIKERT FERN ELLEN 308 ELM DR ROCKWALL, TX 75087

UNION BANK & TRUST CO SUCCESSOR TRUSTEE EMILY SUE WHITEHEAD REV TRUST 312 CENTRAL AVE SE, STE 508 MINNEAPOLIS, MN 55414

METOYER GREGORY K AND FRANCES M 317 COOPER STREET ROCKWALL, TX 75087

HEALDAN GROUP INC 3460 MARRON RD SUITE 103-144 OCEANSIDE, CA 92056

> KMA LLC 401 COUNTRY RIDGE RD ROCKWALL, TX 75087

MORENO ANTONIO AND SUZANNE T 402 WILDWOOD LANE ROCKWALL, TX 75087

> RESIDENT 405 N ALAMO ROCKWALL, TX 75087

RESIDENT 406 N GOLIAD ROCKWALL, TX 75087

HOWELL RONALD & MICHELE 434 JORDAN FARM CIRCLE ROCKWALL, TX 75087 WATCHMEN REAL ESTATE LLC 3077 N GOLIAD ROCKWALL, TX 75087

FORTI CRYSTAL NICOLE & MICHAEL 310 ELM DR ROCKWALL, TX 75087

> HARKLAU CAROLINE 312 DARTBROOK ROCKWALL, TX 75087

WEAST BRIAN J AND CYNTHIA C BROWN 318 ARCADIA WAY ROCKWALL, TX 75087

RB40 INVESTMENTS LLC 400 CHIPPENDALE DRIVE HEATH, TX 75032

RESIDENT 401 N ALAMO ROCKWALL, TX 75087

RESIDENT 404 N GOLIAD ROCKWALL, TX 75087

NICHOLSON JACQUELYN SUE AND PAUL EDWARD 405 N FANNIN STREET ROCKWALL, TX 75087

DAVENPORT RENTAL PROPERTIES - SERIES 200 DARRIN DRIVE 407 CASTLE PINES DRIVE HEATH, TX 75032

> CM FANNIN I LP 4514 TRAVIS ST STE 326 DALLAS, TX 75205

RESIDENT 308 FANNIN ROCKWALL, TX 75087

RESIDENT 312 ELM DR ROCKWALL, TX 75087

SOUTHERN ROOTS LLC 312 DARTBROOK ROCKWALL, TX 75087

WEBER MARY JANE 318 COOPER CT ROCKWALL, TX 75087

TURNER KYLE RADEY 4002 BROWNSTONE CT DALLAS, TX 75204

RESIDENT 401 N FANNIN ST ROCKWALL, TX 75087

REED CHARLES & LISHA 404 WILDWOOD LN ROCKWALL, TX 75087

JONES GERWYN AND JANE 406 N ALAMO ROAD ROCKWALL, TX 75087

DAVENPORT RENTAL PROPERTIES LLC 407 CASTLE PINES DRIVE HEATH, TX 75032

> CM FANNIN I LP 4514 TRAVIS ST STE 326 DALLAS, TX 75205

MOFFATT DANA MICHELLE 4756 SECRET COVE LANE HEATH, TX 75032

ADAT ESTATE LLC 482 ARCADIA WAY ROCKWALL, TX 75087

TREVINO BERTHA & LOUIS 4917 SAINT JAMES CT MESQUITE, TX 75150

HISTORIC OUR HOUSE-ROCKWALL LLC **501 CAMP CREEK RD** ROCKWALL, TX 75087

> RESIDENT 502 N GOLIAD ROCKWALL, TX 75087

STRINGFELLOW HOLDINGS, LLC **5023 PARKVIEW PLACE** ADDISON, TX 75001

> RESIDENT 503 N GOLIAD ST ROCKWALL, TX 75087

> NASH M CALVIN ETUX **504 WILDWOOD TER** ROCKWALL, TX 75087

> RESIDENT 505 N GOLIAD ROCKWALL, TX 75087

> RESIDENT 506 N GOLIAD ROCKWALL, TX 75087

ADAT ESTATE LLC 482 ARCADIA WAY ROCKWALL, TX 75087

ADAT ESTATE LLC 482 ARCADIA WAY ROCKWALL, TX 75087

BAF ASSETS 5 LLC 5001 PLAZA ON THE LK STE 200 AUSTIN, TX 78746

> RESIDENT 501 N ALAMO

> SMITH MARY SUE 502 W RUSK ST ROCKWALL, TX 75087

> RESIDENT 503 N ALAMO ROCKWALL, TX 75087

BYRUM RICKY CONN AND JO ANN 504 N ALAMO RD ROCKWALL, TX 75087

505 WILDWOOD TERRACE ROCKWALL, TX 75087

SOUTHERN ROOTS LLC **505 N GOLIAD STREET** ROCKWALL, TX 75087

HICKERSON JON D **506 WILDWOOD TER** ROCKWALL, TX 75087

ADAT ESTATE LLC 482 ARCADIA WAY ROCKWALL, TX 75087

EVOLVE ESTATES LLC **489 MONTEREY DRIVE** ROCKWALL, TX 75087

RESIDENT 501 KERNODLE ROCKWALL, TX 75087

RESIDENT 502 N ALAMO ROCKWALL, TX 75087

WOODARD CARL E ET UX **502 WILDWOOD TER** ROCKWALL, TX 75087

SEREGOW JAMES AND KATHLEEN 503 N FANNIN ST ROCKWALL, TX 75087

> RESIDENT 504 N GOLIAD ROCKWALL, TX 75087

> **TUCKER PAMELA** 505 N ALAMO RD ROCKWALL, TX 75087

LAYTON ERIC A AND APRIL L 506 N AI AMO ROCKWALL, TX 75087

> RESIDENT 507 N GOLIAD ROCKWALL, TX 75087

RESIDENT

ROCKWALL, TX 75087

FLEMING HALLIE B 508 N ALAMO RD ROCKWALL, TX 75087

FANG PROPERTIES LLC 536 LOMA VISTA HEATH, TX 75032

SIDDALL RYAN AND TAYLOR GILSTRAP 5469 JEFFERSON DR SACHSE, TX 75048

STAR 2022 SFR3 BORROWER LP **591 WEST PUTNAM AVE GREENWICH, CT 6830**

> RESIDENT 601 N ALAMO ROCKWALL, TX 75087

> **ODOM JAY & ALISON** 601 N FANNIN ST ROCKWALL, TX 75087

> RESIDENT 602 N GOLIAD ROCKWALL, TX 75087

> HAMILTON JOANN 603 N ALAMO RD ROCKWALL, TX 75087

DOMINGUEZ. JOSE AND JOHANNA 604 N ALAMO RD ROCKWALL, TX 75087

> RESIDENT 605 N ALAMO ROCKWALL, TX 75087

ALTA VISTA BNB, LLC 519 E I30 PMB 422 ROCKWALL, TX 75087

FANG PROPERTIES LLC 536 LOMA VISTA HEATH, TX 75032

FRENCH MELISSA AND JACOB AARON 5582 YARBOROUGH DR FORNEY, TX 75126

ODOM JAY L & ALISON N 601 N FANNIN ST ROCKWALL, TX 75087

ODOM JAY L AND ALISON N 601 N FANNIN ST ROCKWALL, TX 75087

CANUP DAVID & PATRICIA 602 W RUSK ST ROCKWALL, TX 75087

RESIDENT 603 N GOLIAD ROCKWALL, TX 75087

RESIDENT 604 N GOLIAD ROCKWALL, TX 75087

POINTER PRICE 605 NAKOMA DR ROCKWALL, TX 75087

RNDI COMPANIES INC 519 E INTERSATE 30 # 157 ROCKWALL, TX 75087

FANG PROPERTIES LLC 536 LOMA VISTA HEATH, TX 75032

PEOPLES DONNIE B 589 CORNELIUS RD ROCKWALL, TX 75087

BROWN JONATHAN R & CHRISTY A 601 KERNODLE ST ROCKWALL, TX 75087

ODOM JAY L AND ALISON N 601 N FANNIN ST ROCKWALL, TX 75087

CARDENAS CECILIO & CARMEN 602 N ALAMO ROAD ROCKWALL, TX 75087

HANSARD STANLEY E ETUX DALE 602 WILDWOOD LN ROCKWALL, TX 75087

> RESIDENT 604 GOLIAD ROCKWALL, TX 75087

KENDALL JESSICA 604 WILDWOOD LANE ROCKWALL, TX 75087

WIGGINS BRIAN C 606 WILDWOOD LN ROCKWALL, TX 75087

GEN 39:2-6 LLC **599 BORDEAUX DRIVE** ROCKWALL, TX 75087

MULLINS CHRISTOPHER CHARLES AND ARYN ELISE 607 KERNODLE ST ROCKWALL, TX 75087

> CASTRO MICHAEL AND RENE 700 WINDSONG LN ROCKWALL, TX 75087

> > TIBBETTS ELAINE 703 KERNODLE ST ROCKWALL, TX 75087

REYNOLDS RACHEL AND WAYNE MARK 703 NORTH GOLIAD STREET ROCKWALL, TX 75087

2021 B L GRAVES REVOCABLE TRUST **BRYAN JOSEPH GRAVES & LAUREN CHRISTINE GRAVES - TRUSTEES** 705 KERNODLE ST ROCKWALL, TX 75087

> RESIDENT 706 N ALAMO ROCKWALL, TX 75087

RESIDENT 710 N ALAMO ROCKWALL, TX 75087

RECSA 911 NORTH GOLIAD STREET SERIES 750 JUSTIN RD ROCKWALL, TX 75087

OLDEN FREDERICK EINER AND LISA HALSTEAD 768 WILDWOOD LN ROCKWALL, TX 75087

> RESIDENT 802 N GOLIAD ROCKWALL, TX 75087

JORDAN LARK & CAMERAN 608 WILDWOOD LN ROCKWALL, TX 75087

CTC TEXAN PROPERTIES LLC 7005 CHASE OAKS BLVD SUITE 180 PLANO, TX 75025

> RESIDENT 703 N ALAMO RD ROCKWALL, TX 75087

RESIDENT 705 N ALAMO RD ROCKWALL, TX 75087

CALABRESE CORINNA RAE 707 N ALAMO RD ROCKWALL, TX 75087

CRISWELL BARBARA 7110 HUNT LANE ROCKWALL, TX 75087

MCDONALD JR EDWARD & KAYLA 752 WILDWOOD LN ROCKWALL, TX 75087

> CHRISTENSEN VALERIE 801 N GOLIAD ROCKWALL, TX 75087

MASON MARK S & TAMARA M **802 POTOMAC DRIVE** ROCKWALL, TX 75087

ROY LAWRENCE HANCE JR TRUST ROY LAWRENCE HANCE JR- TRUSTEE 6946 SPERRY STREET DALLAS, TX 75214

> SMITH G DAVID 702 N GOLIAD ST ROCKWALL, TX 75087

RESIDENT 703 N ALAMO RD ROCKWALL, TX 75087

J-PEG PROPERTIES LLC 704 N GOLIAD ROCKWALL, TX 75087

RESIDENT 705 N GOLIAD ST ROCKWALL, TX 75087

RESIDENT 708 N ALAMO ROCKWALL, TX 75087

PHILIPS SHIBU & LEJI 734 WILDWOOD LN ROCKWALL, TX 75087

BRUCE LIVING TRUST DANA GLENN BRUCE & JEANNE L BRUCE-TRUSTEES 757 AVALON DR HEATH, TX 75032

> **GUEVARA CARLOS & MONICA A** 802 N ALAMO RD ROCKWALL, TX 75087

JOHNSON BRADLEY K AND GINGER M **803 KERNODLE ST** ROCKWALL, TX 75087

J-PEG PROPERTIES LLC 704 N GOLIAD ROCKWALL, TX 75087

KUCERA TIMOTHY M 803 N ALAMO RD ROCKWALL, TX 75087

BUSHNELL MICHAEL S & TIFFANIE C 805 KERNODLE ST ROCKWALL, TX 75087

> RESIDENT 806 N GOLIAD ROCKWALL, TX 75087

> RESIDENT 807 N GOLIAD ROCKWALL, TX 75087

GARY DENNIS AND DIANNE 809 COUNTY CLUB DRIVE HEATH, TX 75032

> RESIDENT 810 N GOLIAD ROCKWALL, TX 75087

RESIDENT 812 N GOLIAD ROCKWALL, TX 75087

STEPHEN PRAMELA AND STEPHEN JOHN 818 POTOMAC DR ROCKWALL, TX 75087

MCCULLEY LIVING TRUST DARREN WAYNE MCCULLEY & MICHELE JUNE MCCULLEY - CO-TRUSTEES 837 POTOMAC DR ROCKWALL, TX 75087

> PALMER WINDY E AND DONALD L 868 POTOMAC DRIVE ROCKWALL, TX 75087

RESIDENT 803 N GOLIAD ST ROCKWALL, TX 75087

NAVARRO FRANCISCO OCHOA AND MELISSA ANN REDD 805 N ALAMO RD ROCKWALL, TX 75087

> RESIDENT 807 N ALAMO RD ROCKWALL, TX 75087

> LEMMON LANDON & CAITLIN WALKER 808 N ALAMO RD ROCKWALL, TX 75087

> MARTINEZ RAQUEL P 809 N GOLIAD ST ROCKWALL, TX 75087

AOUN PIERRE E 811 N GOLIAD ST ROCKWALL, TX 75087

CAIN JAMES O 815 N ALAMO RD ROCKWALL, TX 75087

AIBKHANOV ASHOT AND JOLI RASHID 834 POTOMAC DR ROCKWALL, TX 75087

KUNJACHEN BLESSY AND SHIBU 852 POTOMAC DRIVE ROCKWALL, TX 75087

WARDELL JAKE P AND MEREDITH K 880 SHORES BLVD ROCKWALL, TX 75087 CONSELMAN EQUITIES LLC 804 N GOLIAD STREET ROCKWALL, TX 75087

ORTIZ ENRIQUE AROZLA 805 N FANNIN ST ROCKWALL, TX 75087

MEJIA JULIO & MARIA R 807 N FANNIN ST ROCKWALL, TX 75087

RESIDENT 808 N GOLIAD ROCKWALL, TX 75087

SWIERCINSKY LEXUS M 810 N ALAMO RD ROCKWALL, TX 75087

RICKY JOHN SMITH AND DEBORAH KAY SMITH LIVING TRUST - 09/27/2008 AND AS AMENDED AND RESTATED ON 08/22/2016 812 N ALAMO ROAD ROCKWALL, TX 75087

> CAIN JAMES O 815 N ALAMO RD ROCKWALL, TX 75087

RESIDENT 837 POTOMAC DR ROCKWALL, TX 75087

MAYTAK LINA & MARK HILSTAD 853 POTOMAC DRIVE ROCKWALL, TX 75087

INGLES CRISTINA LA SAIGNE 901 N ALAMO ROCKWALL, TX 75087 CROWDER GERALDINE 901 N FANNIN ST ROCKWALL, TX 75087

MOMSEN KIMBERLY 903 N ALAMO ROAD ROCKWALL, TX 75087

HAM JOSHUA L 905 N ALAMO RD ROCKWALL, TX 75087

WILLIAMS RICKY AND ELIZABETH 906 N ALAMO RD ROCKWALL, TX 75087

BRIONES RONALD AND THERESA 906 N WEST ROCKWALL, TX 75087

PIERCE CAROLYN AND RUSSELL DAVID 908 N ALAMO RD ROCKWALL, TX 75087

> MOLINA JOE C II 909 N ALAMO ROCKWALL, TX 75087

> ZAVALA VICTOR V 910 N ALAMO RD ROCKWALL, TX 75087

> LEWIS BEN 911 N ALAMO ROCKWALL, TX 75087

RESIDENT 912 N GOLIAD ROCKWALL, TX 75087 RESIDENT 902 N GOLIAD ROCKWALL, TX 75087

HEMPHILL REBECCA AND TODD 903 NORTH FANNIN STREET ROCKWALL, TX 75087

> RESIDENT 905 N GOLIAD ROCKWALL, TX 75087

WILLIAMS RICKY AND ELIZABETH 906 N ALAMO RD ROCKWALL, TX 75087

> RESIDENT 907 N GOLIAD ST ROCKWALL, TX 75087

HEAVENLY HANDS BIRTHING CENTER PLLC 908 N GOLIAD ST ROCKWALL, TX 75087

> RESIDENT 909 N GOLIAD ROCKWALL, TX 75087

> PERRY RUBY DELL 910 N WEST ST ROCKWALL, TX 75087

RESIDENT 911 N GOLIAD ROCKWALL, TX 75087

RESIDENT 913 N ALAMO RD ROCKWALL, TX 75087 EAGLE SEIKI SALES LTD C/O ELIZABETH BURKS 902 PALO PINTO ST WEATHERFORD, TX 76086

RESIDENT 904 N GOLIAD ST ROCKWALL, TX 75087

RESIDENT 905 N WEST ST ROCKWALL, TX 75087

TCB CONSTRUCTION GROUP LLC MANNY LOZANO 906 N GOLIAD ST ROCKWALL, TX 75087

JC GAERLAN LLC 907 NORTH ALAMO ROAD ROCKWALL, TX 75087

MARTINKUS NICOLE 908 N WEST ST ROCKWALL, TX 75087

MCFADIN SARA TERESA 909 N WEST STREET ROCKWALL, TX 75087

WHITE TIMOTHY E 9104 PRIVATE ROAD 2325 TERRELL, TX 75160

JONES PAMELA J 912 N ALAMO RD ROCKWALL, TX 75087

BAXTER JAKE STEPHEN AND CATHERINE ELIZABETH 915 N ALAMO RD ROCKWALL, TX 75087

RESIDENT

RESIDENT

RESIDENT 915 N GOLIAD ROCKWALL, TX 75087

RESIDENT 918 N ALAMO ROCKWALL, TX 75087

BLOCK AMY AND TRAVIS 921 N ALAMO RD ROCKWALL, TX 75087

CHAVEZ ENRIQUE 923 N GOLIAD ST ROCKWALL, TX 75087

RESIDENT 925 N GOLIAD ROCKWALL, TX 75087

RICE JOSHUA M 947 CHAD WAY ROCKWALL, TX 75087

BRUMIT COURTNEY M AND DARREN D 952 CHAD WAY ROCKWALL, TX 75087

> LEFTEROV MARTIN AND JESSICA LADD 960 CHAD WAY ROCKWALL, TX 75087

WILCOX GORDON RICHARD AND GINGER R 974 CHAD WAY ROCKWALL, TX 75087

> CLARK RYAN W & AMY B 982 CHAD WAY ROCKWALL, TX 75087

RESIDENT 917 N ALAMO ROCKWALL, TX 75087

RESIDENT 919 N ALAMO ROCKWALL, TX 75087

BARRY BARBARA 922 N ALAMO RD ROCKWALL, TX 75087

RESIDENT 924 N ALAMO ROCKWALL, TX 75087

PRECISION GLOBAL CORPORATION 9330 LBJ FREEWAY SUITE 900 DALLAS, TX 75243

> PRINGLE PHYLLIS M 948 CHAD WAY ROCKWALL, TX 75087

MCCROSKEY DEE DEE RAYE 955 CHAD WAY ROCKWALL, TX 75087

TO TUAN QUOC 964 CHAD WAY ROCKWALL, TX 75087

RESIDENT 975 N ALAMO ROCKWALL, TX 75087

GIBSON MONTE ROY & BELINDA K 986 CHAD WAY ROCKWALL, TX 75087 RESIDENT 917 N GOLIAD ROCKWALL, TX 75087

RESIDENT 919 N GOLIAD ROCKWALL, TX 75087

HUDSON SHELI O 923 N ALAMO ROCKWALL, TX 75087

CRAWFORD JUANITA LIFE ESTATE AND MICHAEL CRAWFORD 925 N ALAMO ROCKWALL, TX 75087

> TAILLAC JEAN ANTHONY 944 CHAD WAY ROCKWALL, TX 75087

CORENO FRANCISCO R 951 CHAD WAY ROCKWALL, TX 75087

ALLEN MARK C AND DONNA K BOYD 956 CHAD WAY ROCKWALL, TX 75087

JENSEN MIKEL K & MICHELLE 968 CHAD WAY ROCKWALL, TX 75087

> LOWRY BRENDA 978 CHAD WAY ROCKWALL, TX 75087

SCHMIDT STEVEN R AND CORINNA A 990 CHAD WAY ROCKWALL, TX 75087 RESIDENT 993 HOLLI LN ROCKWALL, TX 75087

RAWLINS DAN AND MERRIANNE 997 HOLLI LN ROCKWALL, TX 75087

> NELSON MICHAEL D 999 HOLLI LN ROCKWALL, TX 75087

> RESIDENT N GOLIAD ROCKWALL, TX 75087

K'S ADVERTISING DALLAS INC THE PO BOX 1238 ROCKWALL, TX 75087

> CONSELMAN EQUITIES LLC PO BOX 2284 ROCKWALL, TX 75087

WOMEN IN NEED INC PO BOX 349 GREENVILLE, TX 75403

RUTH DOWER LIVING TRUST DATED JUNE 3, 2014 RUTH DOWER TRUSTEE PO BOX 871239 MESQUITE, TX 75187 GAFFNEY BRIAN & HOPE 994 CHAD WAY ROCKWALL, TX 75087

GAFFNEY RICHARD BENNETT AND MARY ANNE 998 CHAD WAY ROCKWALL, TX 75087

> COUNTY OF ROCKWALL COURTHOUSE ROCKWALL, TX 75087

> BOWEN JAMES A P.O. BOX 385 CADDO MILLS, TX 75135

BUTCHER MELVIN R PO BOX 147 QUINLAN, TX 75474

CONSELMAN EQUITIES LLC PO BOX 2284 ROCKWALL, TX 75087

MILE HIGH BORROW 1 LLC

PO BOX 4090

SCOTTSDALE, AZ 85261

ROCK N' ROLL REALTY LLC PO BOX 2571 ROCKWALL, TX 75087

LAND HEADQUARTERS COMPANY INC C/O FAIR ROAD PROPERTIES INC PO BOX 69 KEY BISCAYNE, FL 33149

MESSENGER BARNARD A & BONNIE 998 HOLLI LN ROCKWALL, TX 75087

CAIN REVOCABLE FAMILY TRUST AND CREDIT SHELTER TRUST AND SURVIVORS TRUST DEWAYNE CAIN TRUSTEE 305 STONEBRIDGE DR ROCKWALL, TX 75087

THE PRESERVE HOMEOWNERS ASSOCIATION INC P.O. BOX 702348 DALLAS, TX 75370

CFPC INVESTMENTS LLC

PO BOX 1731

MARBLE FALLS, TX 78654

ROCKWALL, TX 75087

INGLE RHONDA NELL DOOLEY 995 HOLLI LN ROCKWALL, TX 75087

PUBLIC NOTICE

CITY OF ROCKWALL PLANNING AND ZONING DEPARTMENT PHONE: (972) 771-7745 EMAIL: PLANNING@ROCKWALL.COM

Property Owner and/or Resident of the City of Rockwall:

You are hereby notified that the City of Rockwall Planning and Zoning Commission and City Council will consider the following application:

Z2024-062: Amendment to PD-50

Hold a public hearing to discuss and consider a request by Tzemach Moshe Kalmenson for the approval of a <u>Zoning Change</u> amending Planned Development District 50 (PD-50) [Ordinance No. 23-60] for the purpose of allowing the *House of Worship* land use by Specific Use Permit (SUP) within the district being a 21.266acre tract of land situated within the S. S. McCurry Survey, Abstract No. 146 and B. F. Boydston Survey, Abstract No. 14, City of Rockwall, Rockwall County, Texas, zoned Planned Development District 50 (PD-50) for Residential-Office (RO) District land uses, situated within the North Goliad Corridor Overlay (NGC OV) District, generally located along N. Goliad Street [SH-205] north of Olive Street and south of Live Oak Street, and take any action necessary.

For the purpose of considering the effects of such a request, the Planning and Zoning Commission will hold a public hearing on <u>Tuesday, January 14, 2025 at 6:00</u> <u>PM</u>, and the City Council will hold a public hearing on <u>Tuesday, January 21, 2025 at 6:00</u> <u>PM</u>. These hearings will be held in the City Council Chambers at City Hall, 385 S. Goliad Street.

As an interested property owner, you are invited to attend these meetings. If you prefer to express your thoughts in writing please return the form to:

Henry Lee Rockwall Planning and Zoning Dept. 385 S. Goliad Street Rockwall, TX 75087

You may also email your comments to the Planning Department at planning@rockwall.com. If you choose to email the Planning Department please include your name and address for identification purposes.

Your comments must be received by <u>Tuesday, January 21, 2025 at 4:00 PM</u> to ensure they are included in the information provided to the City Council.

Sincerely,

Ryan Miller, AICP

Director of Planning & Zoning



MORE INFORMATION ON THIS CASE CAN BE FOUND AT: https://sites.google.com/site/rockwallplanning/development/development-cases

PLEASE RETURN THE BELOW FORM

Case No. Z2024-062: Amendment to PD-50

Please place a check mark on the appropriate line below:

I am in favor of the request for the reasons listed below.

I am opposed to the request for the reasons listed below.

Name:	
Address:	

Tex. Loc. Gov. Code, Sec. 211.006 (d) If a proposed change to a regulation or boundary is protested in accordance with this subsection, the proposed change must receive, in order to take effect, the affirmative vote of at least three-fourths of all members of the governing body. The protest must be written and signed by the owners of at least 20 percent of either: (1) the area of the lots or land covered by the proposed change; or (2) the area of the lots or land immediately adjoining the area covered by the proposed change; or (2) the area of the lots or land immediately adjoining the area covered by the proposed change and extending 200 feet from that area.

PLEASE SEE LOCATION MAP OF SUBJECT PROPERTY ON THE BACK OF THIS NOTICE

ZONING & SPECIFIC USE PERMIT

CASE NUMBER Z2024-062

PLEASE PLACE A CHECK MARK ON THE APPROPRIATE LINE BELOW.

- □ I am in favor of the request
- I am in opposition of the request

NAME Calvin Nash

ADDRESS 504 Wildwood Ter, Rockwall, TX, 75087, USA

PLEASE PROVIDE ANY ADDITIONAL INFORMATION CONCERNING YOUR SUPPORT OR OPPOSITION TO THE REQUEST.

Dear Members of the Rockwall Planning & Zoning Department,

I am writing to express my concerns about the proposed place of worship at 917 & 918 N Goliad. The current streets, including North Goliad St, Live Oak, Heath St, Wildwood Terrace, Wildwood Ln, and N Alamo St, are already experiencing high traffic volumes. North Goliad Street, in particular, is already experiencing major congestion at this location. Adding a place of worship would turn these side streets into major thoroughfares, causing significant congestion, longer commute times, and safety hazards.

I urge the City of Rocwakall to consider widening the streets in this area before approving the planning change to accommodate the increased traffic. This will help ensure the community can manage the traffic safely and efficiently.

Thank you for your attention to this matter.

Sincerely,

Calvin Nash

PLEASE CHECK ALL THAT APPLY.

- ☑ I live nearby the proposed Zoning or Specific Use Permit (SUP) request.
- □ I work nearby the proposed Zoning or Specific Use Permit (SUP) request.
- ☑ I own property nearby the proposed Zoning or Specific Use Permit (SUP) request.
- □ I own a business nearby the proposed Zoning or Specific Use Permit (SUP) request.
- □ Other:

HOW DID YOU HEAR ABOUT THIS ZONING OR SPECIFIC USE PERMIT (SUP) REQUEST?

- ☑ I received a property owner notification in the mail
- $\hfill\square$ I read about the request on the City's website
- $\hfill\square$ I saw a zoning sign on the property
- $\hfill\square$ I read about the request in the Rockwall Herald Banner
- $\hfill\square$ My neighbors told me about the request
- \Box Other:

ZONING & SPECIFIC USE PERMIT

CASE NUMBER Z2024-062

PLEASE PLACE A CHECK MARK ON THE APPROPRIATE LINE BELOW.

- □ I am in favor of the request
- ☑ I am in opposition of the request

 NAME
 Catherine Evans

 ADDRESS
 117 Heath St, Rockwall, TX, 75087, USA

PLEASE PROVIDE ANY ADDITIONAL INFORMATION CONCERNING YOUR SUPPORT OR OPPOSITION TO THE REQUEST.

I already suffer from flooding issues in my home due to new parking lots being put in for businesses- the grass use to contain water flow - with this development I believe I would have an even harder time keeping my house from flooding. I spoke to the city when the first parking lots caused issues but was told it was my problem. More parking lots / concrete will cause more flooding than I can handle as I still already flood during heavy rains.

PLEASE CHECK ALL THAT APPLY.

- ☑ I live nearby the proposed Zoning or Specific Use Permit (SUP) request.
- □ I work nearby the proposed Zoning or Specific Use Permit (SUP) request.
- □ I own property nearby the proposed Zoning or Specific Use Permit (SUP) request.
- □ I own a business nearby the proposed Zoning or Specific Use Permit (SUP) request.
- □ Other:

HOW DID YOU HEAR ABOUT THIS ZONING OR SPECIFIC USE PERMIT (SUP) REQUEST?

- ☑ I received a property owner notification in the mail
- $\hfill\square$ I read about the request on the City's website
- □ I saw a zoning sign on the property
- □ I read about the request in the Rockwall Herald Banner
- $\hfill\square$ My neighbors told me about the request
- □ Other:

Please place a check mark on the appropriate line below:
□ I am in favor of the request for the reasons listed below.
am opposed to the request for the reasons listed below.
Very little details are provided, i.e., who is the requestor, local or but-of-state investors, types of businesses, construction, etc.
Name: Francisco CORENO
Address: 951 Chad Way, RockWall, TX. 75087

Case No. Z2024-062: Amendment to PD-50

Tex. Loc. Gov. Code, Sec. 211.006 (d) If a proposed change to a regulation or boundary is protested in accordance with this subsection, the proposed change must receive, in order to take effect, the affirmative vote of at least three-fourths of all members of the governing body. The protest must be written and signed by the owners of at least 20 percent of either: (1) the area of the lots or land covered by the proposed change; or (2) the area of the lots or land immediately adjoining the area covered by the proposed change and extending 200 feet from that area.

CITY OF ROCKWALL • PLANNING AND ZONING DEPARTMENT • 385 S. GOLIAD STREET • ROCKWALL, TEXAS 75087 • P: (972) 771-7745 • E: PLANNING@ROCKWALL.COM

PLEASE RETURN THE BELOW FORM		1	1
------------------------------	--	---	---

Case No. Z2024-062: Amendment to PD-50

Please place a check mark on the appropriate line below:

I am in favor of the request for the reasons listed below.

am opposed to the request for the reasons listed below.

tic, on golied W20 and guntil N20 del 0 20 5.0 21 rele & Mrk Name: (QDU Address: Q

Tex. Loc. Gov. Code, Sec. 211.006 (d) If a proposed change to a regulation or boundary is protested in accordance with this subsection, the proposed change must receive, in order to take effect, the affirmative vote of at least three-fourths of all members of the governing body. The protest must be written and signed by the owners of at least 20 percent of either: (1) the area of the lots or land covered by the proposed change; or (2) the area of the lots or land immediately adjoining the area covered by the proposed change and extending 200 feet from that area.

PLEASE SEE LOCATION MAP OF SUBJECT PROPERTY ON THE BACK OF THIS NOTICE

CITY OF ROCKWALL • PLANNING AND ZONING DEPARTMENT • 385 S. GOLIAD STREET • ROCKWALL, TEXAS 75087 • P: (972) 771-7745 • E: PLANNING@ROCKWALL.COM



Chabad of Rockwall County

Rabbi Moishy Kalmenson Executive Director

Chana Kalmenson Co-Director

469-350-5735 info@jewishrockwall.com RH

To Whom It May Concern:

My name is Moishy Kalmenson and I serve as Rabbi of the local Jewish community. Together with my wife Chana, we direct Chabad of Rockwall County, a non-profit organization and house of worship for Jews across the county.

We moved just over four years ago to Rockwall. Currently, we operate out of our home. We are under contract on 917 N Goliad/918 N Alamo. Our plan for this property is to use it as our house of worship(synagogue)/community center.

Currently, the zoning for 917 N Goliad is PD 50: RO, without an allowance for house of worship. We are applying to change the zoning code to allow for a house of worship with an SUP.

A house of worship strengthens the bonds, roots, and values of a community, and enhances and deepens the quality of life for the entire community.

Our plan would be to provide ample parking on the lot (total of half acre), above the required amount for our sanctuary size. Additionally, as per Jewish law, some of our community members actually walk to synagogue, further alleviating parking concerns.

The scale of our community is small; there are only a few hundred Jews in the county. (Our religious services are geared for Jewish congregants, while classes and other activities are open to the community.) The space would be a total of 1300 sq ft, with a sanctuary space of 400 square ft. For weekly services we have 10-20 attendees. Even with projected growth over the upcoming years, this would not be adding a significant burden to the traffic on the 205.

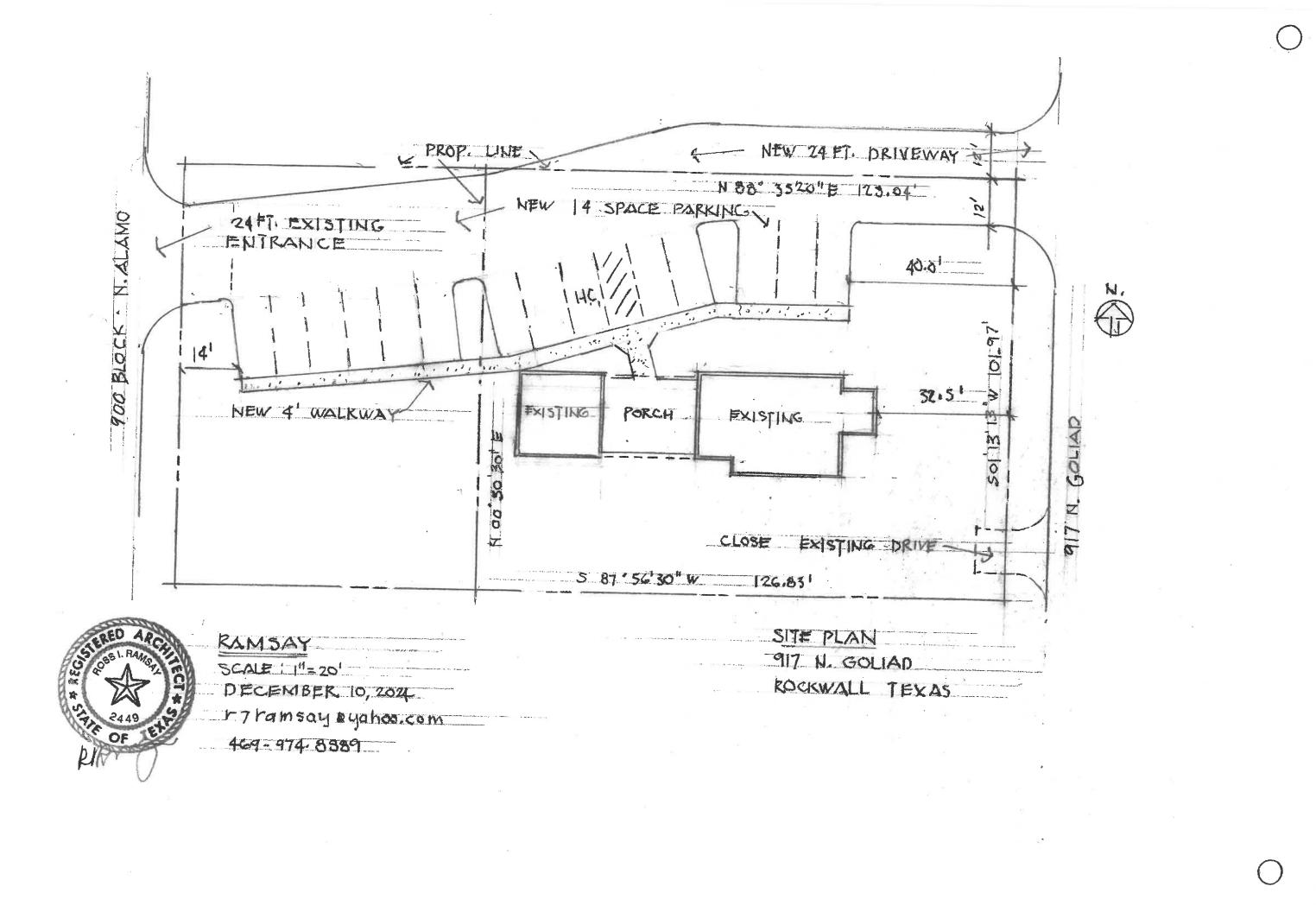
(Additionally, our services are on Saturday, which would not coincide with any Sunday Church traffic.)

For these reasons we are asking to amend the zoning to allow a house of worship in PD50 with a SUP.

This would allow the city to ensure that in the future there won't be traffic/parking concerns, while still enabling houses of worship to serve the wonderful Rockwall community.

Thank you for your consideration!

Tzemach Moshe (Moishy) Kalmenson Rabbi and Director Chabad of Rockwall County



 \bigcap

CITY OF ROCKWALL

ORDINANCE NO. 23-60

AN ORDINANCE OF THE CITY COUNCIL OF THE CITY OF ROCKWALL, TEXAS AMENDING PLANNED DEVELOPMENT DISTRICT 50 (PD-50) [ORDINANCE NO. 17-19] AND THE UNIFIED DEVELOPMENT CODE [ORDINANCE NO. 20-02] OF THE CITY OF ROCKWALL, AS HERETOFORE AMENDED, FOR THE PURPOSE OF AMENDING PLANNED DEVELOPMENT DISTRICT 50 (PD-50) TO ALLOW AN GENERAL PERSONAL SERVICE LAND USE TO BE PERMITTED BY A SPECIFIC USE PERMIT (SUP) WITHIN THE SUBJECT PROPERTY, BEING A 21.266-ACRE TRACT OF LAND SITUATED WITHIN THE S. S. McCURRY SURVEY, ABSTRACT NO. 146 AND B. F. BOYDSTON SURVEY, ABSTRACT NO. 14. CITY OF ROCKWALL, ROCKWALL COUNTY, TEXAS AND MORE FULLY DESCRIBED HEREIN BY EXHIBIT 'A' OF THIS ORDINANCE; PROVIDING FOR SPECIAL CONDITIONS: PROVIDING FOR A PENALTY OF A FINE NOT TO EXCEED THE SUM OF TWO THOUSAND DOLLARS (\$2,000.00) FOR EACH OFFENSE: **PROVIDING FOR A SEVERABILITY CLAUSE; PROVIDING FOR** A REPEALER CLAUSE; PROVIDING FOR AN EFFECTIVE DATE.

WHEREAS, the City has received a request by Cari Foote requesting the approval of an amendment to Planned Development District 50 (PD-50) [Ordinance No. 17-19] and the Unified Development Code [Ordinance No. 20-02] of the City of Rockwall for the purpose of amending the permitted land uses to allow for the addition of an General Personal Service land use to be permitted by a Specific Use Permit (SUP) within a 21.266-acre tract of land situated within the S. S. McCurry Survey, Abstract No. 146 and B. F. Boydston Survey, Abstract No. 14, City of Rockwall, Rockwall County, Texas, identified as Planned Development District 50 (PD-50), and more fully described in *Exhibit 'A'* and depicted in *Exhibit 'B'* of this ordinance, which hereinafter shall be referred to as the Subject Property and incorporated by reference herein; and

WHEREAS, the Planning and Zoning Commission of the City of Rockwall and the governing body of the City of Rockwall in compliance with the laws of the State of Texas and the ordinances of the City of Rockwall have given the requisite notices by publication and otherwise, and have held public hearings and afforded a full and fair hearing to all property owners generally and to all persons interested in and situated in the affected area, and in the vicinity thereof, and the governing body in the exercise of its legislative discretion, has concluded that Planned Development District 50 (PD-50) [Ordinance No. 17-19] and the Unified Development Code [Ordinance No. 20-02] should be amended as follows:

NOW, THEREFORE, BE IT ORDAINED BY THE CITY COUNCIL OF THE CITY OF ROCKWALL, TEXAS:

SECTION 1. That the approval of this ordinance shall supersede all requirements stipulated in *Ordinance No. 17-19*;

SECTION 2. That the *Subject Property* shall be used only in the manner and for the purposes authorized by this ordinance and the Unified Development Code [*Ordinance No. 20-02*] of the City of Rockwall as heretofore amended, as amended herein by granting this zoning change, and as maybe amended in the future;

SECTION 3. That the *Subject Property* shall be developed and/or used only in the manner and for the purposes described in *Exhibit 'C'* of this ordinance, and unless specifically modified within this ordinance the *Subject Property* shall adhere to all development standards stipulated by the Residential Office (RO) District as specified in Subsection 04.02, *Residential-Office (RO) District*, of Article 05, *District Development Standards*, of the Unified Development Code [*Ordinance No. 20-02*] as heretofore amended, as amended herein by the granting of this zoning change, and as may be amended in the future;

SECTION 4. That the official zoning map of the City of Rockwall, Texas be corrected to reflect the change in zoning described here in.

SECTION 5. That any person, firm, or corporation violating any of the provisions of this ordinance shall be deemed guilty of a misdemeanor and upon conviction shall be punished by a penalty of fine not to exceed the sum of two thousand dollars (*\$2,000.00*) for each offense and each and every day such offense shall continue shall be deemed to constitute a separate offense;

SECTION 6. That if any section, paragraph, or provision of this ordinance or the application of that section, paragraph, or provision to any person, firm, corporation or situation is for any reason judged invalid, the adjudication shall not affect any other section, paragraph, or provision of this ordinance or the application of any other section, paragraph or provision to any other person, firm, corporation or situation, nor shall adjudication affect any other section, paragraph, or provision of the Unified Development Code [*Ordinance No. 04-38*], and the City Council declares that it would have adopted the valid portions and applications of the ordinance without the invalid parts and to this end the provisions for this ordinance are declared to be severable;

SECTION 7. The standards in this ordinance shall control in the event of a conflict between this ordinance and any provision of the Unified Development Code [*Ordinance No. 04-38*] of any provision of the *City Code*, ordinance, resolution, rule, regulation, or procedure that provides a specific standard that is different from and inconsistent with this ordinance. References to zoning district regulations or other standards in the Unified Development Code [*Ordinance No. 04-38*] (*including references to the Unified Development Code*), and references to overlay districts, in this ordinance or any of the *Exhibits* hereto are those in effect on the date this ordinance was passed and approved by the City Council of the City of Rockwall, Texas;

PASSED AND APPROVED BY THE CITY COUNCIL OF THE CITY OF ROCKWALL, TEXAS, THIS THE <u>6th</u> DAY OF <u>NOVEMBER</u>, <u>2023</u>.

Trace Johannesen, Mayor

ATTEST:

Kristy Teague, City Secretary

APPROVED AS TO FORM:

Frank J/Garza,/City Attorney

1st Reading: October 16, 2023

2nd Reading: November 6, 2023



EXHIBIT 'A':

Legal Description

BEGINNING at a point in the northwest corner of Block 32 of the Garner Addition (925 N. Goliad Street);

THENCE easterly 211.13' along the south right of way of Live Oak Street for a corner;

THENCE southerly 598.12' along the west right of way of Goliad Street (SH-205);

THENCE east 54.44' across Goliad Street, to the northwest corner of Block 160, Lot 1 of the Austin Addition (*912 N. Goliad Street*);

THENCE east 220' following the north property line of Block 160, Lot 1 of the Austin Addition (912 N. Goliad Street);

THENCE southerly 441.42' following the east property lines of lots fronting Goliad Street to a point on the north right of way of Heath Street;

THENCE west 39.54' along the north right of way of Heath Street;

THENCE southerly following along the east property lines of lots fronting Goliad Street 562.59' to a point being the northwest corner of B.F. Boydston Survey, Block 123, Lot F (*604 N Goliad Street*);

THENCE east 210.09' along the north property line of said Block 123, Lot F for a corner;

THENCE southerly 289.31' along the eastern property line of said Block 123, Lot F for a corner;

THENCE southerly 519.9' following along the east property lines of lots fronting Goliad Street to a point being the southeast corner of B.F. Boydston Survey, Block 123, Lot B (*406 N. Goliad Street*);

THENCE west 215.11' along the south property line of said Block 123, Lot B (406 N. Goliad Street) and crossing to a point on the west right of way of Goliad Street;

THENCE southerly 170.59' following along the west right of way of Goliad Street to a point being the southeast corner of Block 17, Lot 15 of the Amick Addition (*401-403 N. Goliad Street*);

THENCE west 210' along the south property line of said Block B, Lot 15 of the Amick Addition for a corner;

THENCE northerly 101.05' along the west property line of said Block 17, Lot 15 of the Amick Addition;

THENCE easterly 70.83' along the north property line of Block 17, Lot 15 of the Amick Addition;

THENCE north 170' along the west property lines of Block 18B, Lot 17 and Block 19C, Lot 21 of the Amick Addition;

THENCE west 72.99' along the south property line of Block 19B, Lot 19 of the Amick Addition (501¹/₂ N. Goliad Street);

EXHIBIT 'A':

Legal Description

THENCE northerly 51.75' along the west property line of Block 19B, Lot 19 of the Amick Addition (501½ N. Goliad Street);

THENCE easterly 97.01' along the north property line of Block 19B, Lot 19 of the Amick Addition (501¹/₂ N. Goliad Street);

THENCE northerly 754.05' following along the west property lines of lots fronting Goliad Street to a point in the south property line of Block 23A, Lot 34 of the Amick Addition (*803 N. Goliad Street*);

THENCE west 115.03' along the south property line of said Block 23A, Lot 34 of the Amick Addition;

THENCE northerly 139.55' along the east right of way of N. Alamo Street;

THENCE east 99.47' following along the north property line of Block 24C, Lot 37 of the Amick Addition

(805. N. Goliad Street) to a point;

THENCE northerly 250.95' following along the west property lines of lots fronting N. Goliad Street and crossing to the north right of way of Heath Street for a corner;

THENCE west 70.51' along the north right of way of Heath Street for a corner;

THENCE northerly 205. 32' along the east right of way of N. Alamo Street;

THENCE easterly 103.92' along the south property line of Lot 1 of the Williams Addition;

THENCE northerly 334.45' following along the west property line of lots fronting Goliad Street to a point on the south property line of Block 29 of the Garner Addition (*915 N. Goliad Street*);

THENCE west 85.69' along the south property line of Block 29 of the Garner Addition (*915 N. Goliad Street*) to the east right of way of Alamo Street;

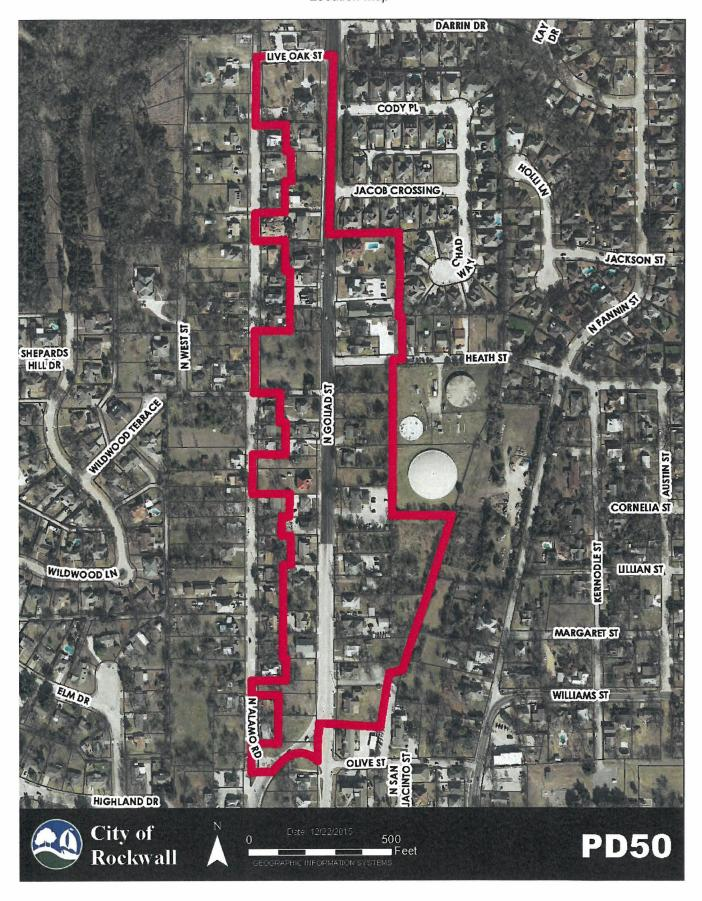
THENCE northerly 98.02' along the east right of way of Alamo Street for a point;

THENCE easterly 85.08' along the north property line of Block 29 of the Garner Addition (*915 N. Goliad Street*);

THENCE northerly 345.36' following along the west property line of lots fronting Goliad Street to a point in the south right-of-way of Block 32 of the Garner Addition (925 N. Goliad Street);

THENCE northerly 218.51' following along the east right of way of Alamo Street to the **POINT OF BEGINNING** containing approximately 21.266-acres of land.

EXHIBIT 'B': Location Map



Z2023-045: Amendment to PD-50 Ordinance No. 23-60; PD-50 City of Rockwall, Texas

EXHIBIT 'C':

District Development Standards

Development Standards.

- 1) *Permitted Uses.* Unless specifically provided by this Planned Development District ordinance, only those land uses permitted within the Residential Office (RO) District, as stipulated by the *Permissible Use Charts* contained in Article IV, *Permissible Uses*, of the Unified Development Code [*Ordinance No. 20-02*], are allowed on the *Subject Property*; however, the following additions and conditions shall apply:
 - (a) Antique/Collectable Sales. The retail sales of antiques and collectables shall be permitted through the approval of a Specific Use Permit (SUP) by the City Council; however, such use shall be subject to the following conditions:
 - i. <u>Antique Sales</u> is defined as the sale of an object having value because of its age, especially a domestic item or piece of furniture or handicraft esteemed for its artistry, beauty, craftsmanship, or period of origin.
 - ii. <u>Collectable Sales</u> is defined as the sale of an object that can be collected, or is suitable or desirable for collecting by hobbyist, or any of a class of old things (*but not antiques*) that people collect as a hobby.
 - iii. The sale of new or used clothing and appliances shall be prohibited.
 - iv. The maximum floor area permitted for *Antique/Collectable Sales* be limited to 2,000 square feet.
 - v. That individual lease areas within the *Antique/Collectable Sales* use be prohibited.
 - (b) *Banquet Facility (Event Venue)*. A banquet facility or event venue shall be permitted through the approval of a Specific Use Permit (SUP) by the City Council; however, such use shall be subject to the following conditions:
 - i. <u>Banquet Facility</u> or <u>Event Venue</u> is defined as a commercial facility that can be rented out for the purpose of hosting private events (*e.g. birthday parties, wedding receptions, meetings, etc.*). These events shall not be open to the general public.
 - (c) Animal Clinic for Small Animals. An animal clinic for small animals shall be permitted through the approval of a Specific Use Permit (SUP) by the City Council; however, such use shall be subject to the following conditions.
 - i. An <u>Animal Clinic for Small Animals</u> is defined as a place where animals or pets are given medical or surgical treatments and care.
 - ii. The accessory use as a kennel shall be limited to short-term boarding and shall be only incidental to the *Animal Clinic for Small Animals* use.
 - iii. No outdoor pens or kennels shall be permitted.
 - (d) *General Personal Service*. A general personal service shall be as defined in Article 13, *Definitions*, of the Unified Development Code (UDC) [*Ordinance No. 20-02*] and be

EXHIBIT 'C':

District Development Standards

permitted through the approval of a Specific Use Permit (SUP) on a case-by-case basis by the City Council.

- 2) Cross Access Easements. Joint or shared access shall be required on all adjoining lots if any property is used for office development or any other non-residential use permitted by this ordinance.
- 3) *Parking.* That all non-residential land uses shall adhere to the following parking requirements:
 - (a) All parking shall be located behind the front façade of the primary structure and parking within the front yard of any property shall be prohibited.
 - (b) The parking requirements for all uses shall be subject to the requirements stipulated by Article VI, Parking and Loading, of the Unified Development Code [Ordinance No. 04-38] with the exception of Professional Offices (excluding medical offices) and Banquet Facilities. Professional Offices shall be subject to one (1) parking space per 500 SF of floor area and Banquet Facilities shall be subject to one (1) parking space per 100 SF of floor area.
 - (c) All drive aisles and parking areas required for the conversion and/or redevelopment of existing structures within the Planned Development District shall be paved in concrete. An exception for asphalt may be approved by the City Engineer.
- 4) *Site Plan.* All properties within the Planned Development District shall be subject to site plan review prior to changing the use from single-family residential.
- 5) *Variances.* In the event that unique or extraordinary conditions exist on the property such that the applicant cannot comply with the strict interpretation of this ordinance a variance can be requested from the City Council.

CITY OF ROCKWALL

ORDINANCE NO. 25-XX

AN ORDINANCE OF THE CITY COUNCIL OF THE CITY OF ROCKWALL, TEXAS AMENDING PLANNED DEVELOPMENT DISTRICT 50 (PD-50) [ORDINANCE NO. 23-60] AND THE UNIFIED DEVELOPMENT CODE [ORDINANCE NO. 20-02] OF THE CITY OF ROCKWALL, AS HERETOFORE AMENDED, FOR THE PURPOSE OF AMENDING PLANNED DEVELOPMENT DISTRICT 50 (PD-50) TO INCORPORATE AN ADDITIONAL 0.2010-ACRE PARCEL OF LAND AND TO ALLOW THE CHURCH/HOUSE OF WORSHIP LAND USE TO BE PERMITTED BY A SPECIFIC USE PERMIT (SUP) WITHIN THE SUBJECT PROPERTY. BEING A 21.266-ACRE TRACT OF LAND SITUATED WITHIN THE S. S. MCCURRY SURVEY, ABSTRACT NO. 146 AND B. F. BOYDSTON SURVEY, ABSTRACT NO. 14, CITY OF ROCKWALL, ROCKWALL COUNTY, TEXAS AND MORE FULLY DESCRIBED HEREIN BY EXHIBIT 'A' AND DEPICTED IN EXHIBIT 'B' OF THIS ORDINANCE; PROVIDING FOR SPECIAL CONDITIONS; PROVIDING FOR A PENALTY OF A FINE NOT TO EXCEED THE SUM OF TWO THOUSAND DOLLARS (\$2,000.00) FOR EACH OFFENSE; PROVIDING FOR A SEVERABILITY CLAUSE; PROVIDING FOR A REPEALER CLAUSE: PROVIDING FOR AN EFFECTIVE DATE.

WHEREAS, the City has received a request by Tzemach Moshe Kalmenson requesting the approval of an amendment to Planned Development District 50 (PD-50) [*Ordinance No. 23-60*] for the purpose of incorporating an additional 0.2010-acre parcel of land and allowing the *Church/House of Worship* land use to be permitted by Specific Use Permit (SUP) within Planned Development District 50 (PD-50) being a 21.266-acre tract of land situated within the S. S. McCurry Survey, Abstract No. 146 and B. F. Boydston Survey, Abstract No. 14, City of Rockwall, Rockwall County, Texas, more fully described in *Exhibit 'A'* and depicted in *Exhibit 'B'* of this ordinance, which hereinafter shall be referred to as the *Subject Property* and incorporated by reference herein; and

WHEREAS, the Planning and Zoning Commission of the City of Rockwall and the governing body of the City of Rockwall in compliance with the laws of the State of Texas and the ordinances of the City of Rockwall have given the requisite notices by publication and otherwise, and have held public hearings and afforded a full and fair hearing to all property owners generally and to all persons interested in and situated in the affected area, and in the vicinity thereof, and the governing body in the exercise of its legislative discretion, has concluded that Planned Development District 50 (PD-50) [*Ordinance No. 23-60*] and the Unified Development Code [*Ordinance No. 20-02*] should be amended as follows:

NOW, THEREFORE, BE IT ORDAINED BY THE CITY COUNCIL OF THE CITY OF ROCKWALL, TEXAS:

SECTION 1. That the approval of this ordinance shall supersede all requirements stipulated in *Ordinance No. 23-60*;

SECTION 2. That the *Subject Property* shall be used only in the manner and for the purposes authorized by this ordinance and the Unified Development Code [*Ordinance No. 20-02*] of the City of Rockwall as heretofore amended, as amended herein by granting this zoning change, and as maybe amended in the future;

SECTION 3. That the *Subject Property* shall be developed and/or used only in the manner and for the purposes described in *Exhibit* 'C' of this ordinance, and unless specifically modified within this ordinance the *Subject Property* shall adhere to all development standards stipulated by the Residential Office (RO) District as specified in Subsection 04.02, *Residential-Office (RO) District*, of Article 05, *District Development Standards*, of the Unified Development Code [*Ordinance No. 20-02*] as heretofore amended, as amended herein by the granting of this zoning change, and as may be amended in the future;

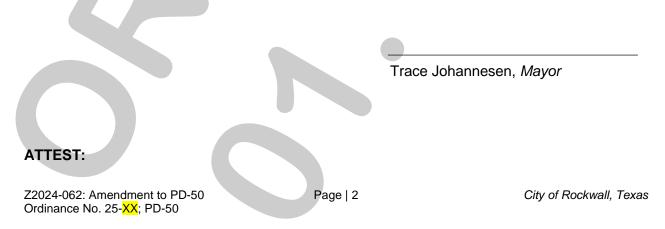
SECTION 4. That the official zoning map of the City of Rockwall, Texas be corrected to reflect the change in zoning described here in.

SECTION 5. That any person, firm, or corporation violating any of the provisions of this ordinance shall be deemed guilty of a misdemeanor and upon conviction shall be punished by a penalty of fine not to exceed the sum of two thousand dollars (\$2,000.00) for each offense and each and every day such offense shall continue shall be deemed to constitute a separate offense;

SECTION 6. That if any section, paragraph, or provision of this ordinance or the application of that section, paragraph, or provision to any person, firm, corporation or situation is for any reason judged invalid, the adjudication shall not affect any other section, paragraph, or provision of this ordinance or the application of any other section, paragraph or provision to any other person, firm, corporation or situation, nor shall adjudication affect any other section, paragraph, or provision of the Unified Development Code [*Ordinance No. 04-38*], and the City Council declares that it would have adopted the valid portions and applications of the ordinance without the invalid parts and to this end the provisions for this ordinance are declared to be severable;

SECTION 7. The standards in this ordinance shall control in the event of a conflict between this ordinance and any provision of the Unified Development Code [*Ordinance No. 04-38*] of any provision of the *City Code*, ordinance, resolution, rule, regulation, or procedure that provides a specific standard that is different from and inconsistent with this ordinance. References to zoning district regulations or other standards in the Unified Development Code [*Ordinance No. 04-38*] (*including references to the Unified Development Code*), and references to overlay districts, in this ordinance or any of the *Exhibits* hereto are those in effect on the date this ordinance was passed and approved by the City Council of the City of Rockwall, Texas;

PASSED AND APPROVED BY THE CITY COUNCIL OF THE CITY OF ROCKWALL, TEXAS, THIS THE 3RD DAY OF FEBRUARY, 2025.



Kristy Teague, *City Secretary*

APPROVED AS TO FORM:

Frank J. Garza, City Attorney

1st Reading: January 21, 2025

2nd Reading: February 3, 2025

Z2024-062: Amendment to PD-50 Ordinance No. 25-XX; PD-50

City of Rockwall, Texas

1

EXHIBIT 'A':

Legal Description

BEGINNING at a point in the northwest corner of Block 32 of the Garner Addition (925 N. Goliad Street);

THENCE easterly 211.13' along the south right of way of Live Oak Street for a corner;

THENCE southerly 598.12' along the west right of way of Goliad Street (SH-205);

THENCE east 54.44' across Goliad Street, to the northwest corner of Block 160, Lot 1 of the Austin Addition (*912 N. Goliad Street*);

THENCE east 220' following the north property line of Block 160, Lot 1 of the Austin Addition (912 N. Goliad Street);

THENCE southerly 441.42' following the east property lines of lots fronting Goliad Street to a point on the north right of way of Heath Street;

THENCE west 39.54' along the north right of way of Heath Street;

THENCE southerly following along the east property lines of lots fronting Goliad Street 562.59' to a point being the northwest corner of B.F. Boydston Survey, Block 123, Lot F (604 N Goliad Street);

THENCE east 210.09' along the north property line of said Block 123, Lot F for a corner;

THENCE southerly 289.31' along the eastern property line of said Block 123, Lot F for a corner;

THENCE southerly 519.9' following along the east property lines of lots fronting Goliad Street to a point being the southeast corner of B.F. Boydston Survey, Block 123, Lot B (*406 N. Goliad Street*);

THENCE west 215.11' along the south property line of said Block 123, Lot B (406 N. Goliad Street) and crossing to a point on the west right of way of Goliad Street;

THENCE southerly 170.59' following along the west right of way of Goliad Street to a point being the southeast corner of Block 17, Lot 15 of the Amick Addition (*401-403 N. Goliad Street*);

THENCE west 210' along the south property line of said Block B, Lot 15 of the Amick Addition for a corner;

THENCE northerly 101.05' along the west property line of said Block 17, Lot 15 of the Amick Addition;

THENCE easterly 70.83' along the north property line of Block 17, Lot 15 of the Amick Addition;

THENCE north 170' along the west property lines of Block 18B, Lot 17 and Block 19C, Lot 21 of the Amick Addition;

THENCE west 72.99' along the south property line of Block 19B, Lot 19 of the Amick Addition (501¹/₂ N. Goliad Street);

EXHIBIT 'A':

Legal Description

THENCE northerly 51.75' along the west property line of Block 19B, Lot 19 of the Amick Addition (501½ N. Goliad Street);

THENCE easterly 97.01' along the north property line of Block 19B, Lot 19 of the Amick Addition (501½ N. Goliad Street);

THENCE northerly 754.05' following along the west property lines of lots fronting Goliad Street to a point in the south property line of Block 23A, Lot 34 of the Amick Addition (*803 N. Goliad Street*);

THENCE west 115.03' along the south property line of said Block 23A, Lot 34 of the Amick Addition;

THENCE northerly 139.55' along the east right of way of N. Alamo Street;

THENCE east 99.47' following along the north property line of Block 24C, Lot 37 of the Amick Addition

(805. N. Goliad Street) to a point;

THENCE northerly 250.95' following along the west property lines of lots fronting N. Goliad Street and crossing to the north right of way of Heath Street for a corner;

THENCE west 70.51' along the north right of way of Heath Street for a corner;

THENCE northerly 205. 32' along the east right of way of N. Alamo Street;

THENCE easterly 103.92' along the south property line of Lot 1 of the Williams Addition;

THENCE northerly 334.45' following along the west property line of lots fronting Goliad Street to a point on the south property line of Block 29 of the Garner Addition (*915 N. Goliad Street*);

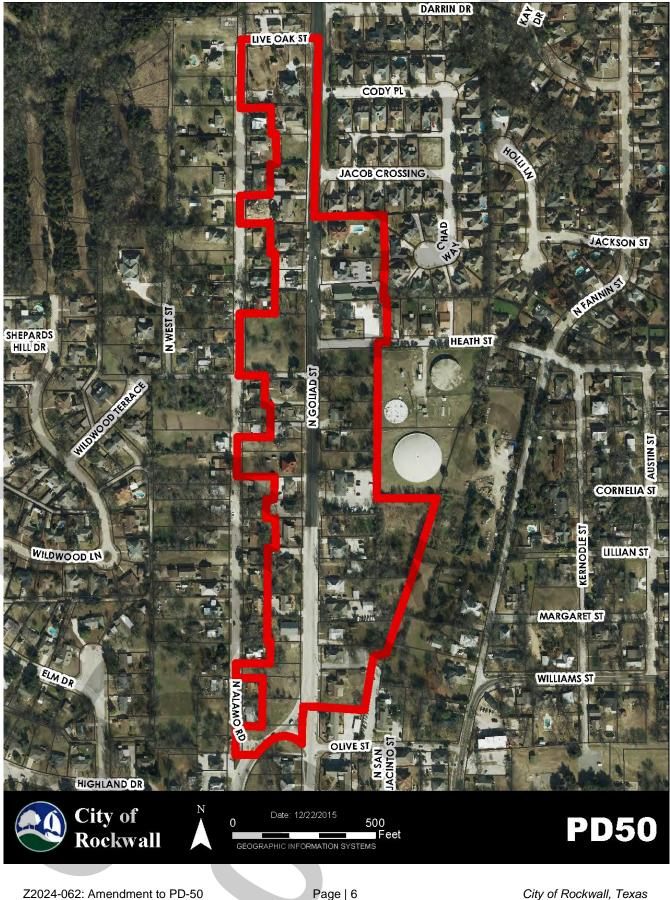
THENCE west 85.69' along the south property line of Block 29 of the Garner Addition (*915 N. Goliad Street*) to the east right of way of Alamo Street;

THENCE northerly 98.02' along the east right of way of Alamo Street for a point;

THENCE easterly 85.08' along the north property line of Block 29 of the Garner Addition (*915 N. Goliad Street*);

THENCE northerly 345.36' following along the west property line of lots fronting Goliad Street to a point in the south right-of-way of Block 32 of the Garner Addition (*925 N. Goliad Street*);

THENCE northerly 218.51' following along the east right of way of Alamo Street to the **POINT OF BEGINNING** containing approximately 21.266-acres of land. EXHIBIT 'B': Location Map



Ordinance No. 25-XX; PD-50

City of Rockwall, Texas

EXHIBIT 'C':

District Development Standards

Development Standards.

- (1) <u>Permitted Uses</u>. Unless specifically provided by this Planned Development District ordinance, only those land uses permitted within the Residential Office (RO) District, as stipulated by the *Permissible Use Charts* contained in Article IV, *Permissible Uses*, of the Unified Development Code [Ordinance No. 20-02], are allowed on the *Subject Property*; however, the following additions and conditions shall apply:
 - (a) <u>Antique/Collectable Sales</u>. The retail sales of antiques and collectables shall be permitted through the approval of a Specific Use Permit (SUP) by the City Council; however, such use shall be subject to the following conditions:
 - <u>Antique Sales</u> is defined as the sale of an object having value because of its age, especially a domestic item or piece of furniture or handicraft esteemed for its artistry, beauty, craftsmanship, or period of origin.
 - (2) <u>Collectable Sales</u> is defined as the sale of an object that can be collected, or is suitable or desirable for collecting by hobbyist, or any of a class of old things (*but not antiques*) that people collect as a hobby.
 - (3) The sale of new or used clothing and appliances shall be prohibited.
 - (4) The maximum floor area permitted for *Antique/Collectable Sales* be limited to 2,000 square feet.
 - (5) That individual lease areas within the Antique/Collectable Sales use be prohibited.
 - (b) <u>Banquet Facility (Event Venue)</u>. A banquet facility or event venue shall be permitted through the approval of a Specific Use Permit (SUP) by the City Council; however, such use shall be subject to the following conditions:
 - (1) <u>Banquet Facility</u> or <u>Event Venue</u> is defined as a commercial facility that can be rented out for the purpose of hosting private events (*e.g. birthday parties, wedding receptions, meetings, etc.*). These events shall not be open to the general public.
 - (c) <u>Animal Clinic for Small Animals</u>. An animal clinic for small animals shall be permitted through the approval of a Specific Use Permit (SUP) by the City Council; however, such use shall be subject to the following conditions.
 - (1) An <u>Animal Clinic for Small Animals</u> is defined as a place where animals or pets are given medical or surgical treatments and care.
 - (2) The accessory use as a kennel shall be limited to short-term boarding and shall be only incidental to the *Animal Clinic for Small Animals* use.
 - (3) No outdoor pens or kennels shall be permitted.
 - (d) <u>General Personal Service</u>. A general personal service shall be as defined in Article 13, *Definitions*, of the Unified Development Code (UDC) [Ordinance No. 20-02] and be

EXHIBIT 'C':

District Development Standards

permitted through the approval of a Specific Use Permit (SUP) on a case-by-case basis by the City Council.

- (e) <u>Church/House of Worship</u>. A church/house of worship shall be as defined in Article 13, Definitions, of the Unified Development Code (UDC) [Ordinance No. 20-02] and be permitted through the approval of a Specific Use Permit (SUP) on a case-by-case basis by the City Council.
- (2) <u>Cross Access Easements</u>. Joint or shared access shall be required on all adjoining lots if any property is used for office development or any other non-residential use permitted by this ordinance.
- (3) Parking. That all non-residential land uses shall adhere to the following parking requirements:
 - (a) All parking shall be located behind the front façade of the primary structure and parking within the front yard of any property shall be prohibited.
 - (b) The parking requirements for all uses shall be subject to the requirements stipulated by Article VI, Parking and Loading, of the Unified Development Code [Ordinance No. 04-38] with the exception of Professional Offices (excluding medical offices) and Banquet Facilities. Professional Offices shall be subject to one (1) parking space per 500 SF of floor area and Banquet Facilities shall be subject to one (1) parking space per 100 SF of floor area.
 - (c) All drive aisles and parking areas required for the conversion and/or redevelopment of existing structures within the Planned Development District shall be paved in concrete. An exception for asphalt may be approved by the City Engineer.
- (4) <u>Site Plan</u>. All properties within the Planned Development District shall be subject to site plan review prior to changing the use from single-family residential.
- (5) <u>Variances</u>. In the event that unique or extraordinary conditions exist on the property such that the applicant cannot comply with the strict interpretation of this ordinance a variance can be requested from the City Council.

Z2024-062: Amendment to PD-50
Ordinance No. 25-XX; PD-50



CITY OF ROCKWALL

PLANNING AND ZONING COMMISSION CASE MEMO

PLANNING AND ZONING DEPARTMENT 385 S. GOLIAD STREET • ROCKWALL, TX 75087 PHONE: (972) 771-7745 • EMAIL: PLANNING@ROCKWALL.COM

TO:	Planning and Zoning Commission
DATE:	January 14, 2025
APPLICANT:	Inocencio Barron
CASE NUMBER:	Z2024-064; Specific Use Permit (SUP) for a Residential Infill in an Established Subdivision at 178 Lynne Drive

SUMMARY

Hold a public hearing to discuss and consider a request by Inocencio Barron on behalf of Ariel Palacios for the approval of a <u>Specific Use Permit (SUP)</u> for Residential Infill in an Established Subdivision on a 0.1650-acre parcel of land identified as Lot 910-A0 of Rockwall Lake Estates #2 Addition, City of Rockwall, Rockwall County, Texas, zoned Planned Development District 75 (PD-75) for Single Family 7 (SF-7) District, addressed as 178 Lynne Drive, and take any action necessary.

BACKGROUND

The subject property was originally platted as Lot 910-A with the Rockwall Lake Properties Development No. 2 Addition, which was filed with Rockwall County on April 23, 1968. On February 17, 2009, the subject property -- *along with the rest of the Lake Rockwall Estates Subdivision* -- was annexed into the City of Rockwall by *Ordinance No. 09-07*. On September 21, 2009, the City Council rezoned the Lake Rockwall Estates Subdivision from an Agricultural (AG) District to Planned Development District 75 (PD-75) [*Ordinance No. 09-37*] for Single-Family 7 (SF-7) District land uses. On January 4, 2016, the City Council amended Planned Development District 75 (PD-75) with *Ordinance No. 16-01*, which made changes to the *Consideration of a Special Request* section of the ordinance. At the time of annexation, there was a 1,064 SF mobile home situated on the subject property; however, based on the City's aerial images this structure was removed between 2023-2024. The subject property is currently vacant.

PURPOSE

The applicant -- Inocencio Barron -- is requesting the approval of a <u>Specific Use Permit (SUP)</u> for Residential Infill in an Established Subdivision for the purpose of constructing a single-family home on the subject property in accordance with Subsection 02.03(B)(11), Residential Infill in or Adjacent to an Established Subdivision, of Article 04, Permissible Uses, of the Unified Development Code (UDC)..

ADJACENT LAND USES AND ACCESS

The subject property is located at 178 Lynne Drive. The land uses adjacent to the subject property are as follows:

- <u>North</u>: Directly north of the subject property are multiple lots zoned Planned Development District 75 (PD-75) for Single-Family 7 (SF-7) District land uses. These properties are mostly developed with mobile/manufactured homes, with some of the lots being developed with single-family homes. Beyond this is Evans Road, which is classified as a *R*2 (*residential, two* [2] lane, undivided roadway) on the Master Thoroughfare Plan contained in the OURHometown Vision 2040 Comprehensive Plan.
- <u>South</u>: Directly south of the subject property are four (4) parcels of land (*i.e.* 124, 144, 154, and 164 Lynne Drive), which are developed with manufactured homes, a single-family home, and one (1) that is a vacant lot. Beyond this is County Line Road, which is classified as a *Minor Collector* on the Master Thoroughfare Plan contained in the OURHometown Vision 2040 Comprehensive Plan. South of this is 3.5449-acre parcel of land (*i.e.* 505 County Line

Road) developed with a commercial business (*i.e. Big League Sports Academy, Inc.*) that is zoned Commercial (C) District.

- *East*: Directly east of the subject property is Lynne Drive, which is classified as a *R2* (*residential, two* [2] *lane, undivided roadway*) on the Master Thoroughfare Plan contained in the OURHometown Vision 2040 Comprehensive Plan. Beyond this is a vacant lot (*i.e.* 179 Lynne Drive) and one (1) parcel of land (*i.e.* 166 Chris Drive) that is developed with a mobile/manufactured home. Both of these lots are zoned Planned Development District 75 (PD-75) for Single-Family 7 (SF-7) District land uses. East of this is Chris Drive, which is classified as a *R2* (*residential, two* [2] *lane, undivided roadway*) on the Master Thoroughfare Plan contained in the OURHometown Vision 2040 Comprehensive Plan.
- <u>West</u>: Directly west of the subject property are multiple parcels of land that are developed with mobile/manufactured homes, and that are zoned Planned Development District 75 (PD-75) for Single-Family 7 (SF-7) District land uses. Beyond this is Blanche Drive, which is classified as a *R*2 (*residential, two* [2] lane, undivided roadway) on the Master Thoroughfare Plan contained in the OURHometown Vision 2040 Comprehensive Plan. West of this are multiple lots zoned Planned Development District 75 (PD-75) for Single-Family 7 (SF-7) District land uses. These properties are mostly developed with mobile/manufactured homes, with some of the lots being developed with single-family homes.

CHARACTERISTICS OF THE REQUEST AND CONFORMANCE TO THE CITY'S CODES

Article 13, *Definitions*, of the Unified Development Code (UDC) defines *Residential Infill in or Adjacent to an Established Subdivision* as "(t)he new development of a single-family home or duplex on an existing vacant or undeveloped parcel of land or the redevelopment of a developed parcel of land for a new single-family home or duplex within an established subdivision that is mostly or entirely built-out." An *established subdivision* is further defined in Subsection 02.03(B)(11) of Article 04, *Permissible Uses*, of the UDC as "...a subdivision that consists of five (5) or more lots, that is 90% developed, and that has been in existence for more than ten (10) years." The subject property is part of the Lake Rockwall Estates Subdivision, which has been in existence since before 1968 and is considered to be more than 90.00% developed. The *Permissible Use Charts* contained in Article 04, *Permissible Uses*, of the UDC, requires a Specific Use Permit (SUP) for *Residential Infill in or Adjacent to an Established Subdivision* in all single-family zoning districts, the Two-Family (2F) District, the Downtown (DT) District, and the Residential-Office (RO) District. This property, being in a Planned Development District for Single-Family 7 (SF-7) District land uses, requires a Specific Use Permit (SUP).

In addition, Subsection 02.03(B)(11) of Article 04, *Permissible Uses*, of the UDC states that, "...the Planning and Zoning Commission and City Council shall consider the proposed size, location, and architecture of the home compared to the existing housing ... [and] (a)ll housing proposed under this section [*i.e. Residential Infill in or Adjacent to an Established Subdivision*] shall be constructed to be architecturally and visually similar or complimentary to the existing housing ..." The following is a summary of observations concerning the housing on Lynne Drive compared to the house proposed by the applicant:

Housing Design and Characteristics	Existing Housing on Lynne Drive	Proposed Housing		
Building Height	One (1) Story and Two (2) Story	One (1) Story		
Building Orientation	All of the homes face Lynne Drive.	The front elevation of the home will face onto Lynne Drive.		
Year Built	1974-2019	N/A		
Building SF on Property	1,024 SF – 3,186 SF	1,590 SF		
Building Architecture	Majority Modular Homes, One (1) Single-Family Home, and Two (2) Vacant lots.	Comparable Architecture to Newer Single-Family Homes		
Building Setbacks:				
Front	The front yard setbacks appear to conform to the required 20-foot yard setback.	30-Feet		
Side	The side yard setbacks appear to conform to the required five (5) foot setback.	10-Feet		
Rear	The rear yard setbacks appear to conform to the ten (10) feet rear yard setback.	34.6-Feet		
Building Materials	Metal, Modular Paneling, Masonite Siding, Brick, and Stone.	Hardie Board Siding and Brick		

Paint and Color	Blue, Tan, Red, White, Brown	Undefined by the Applicant
Roofs	Composite Shingles and Metal	Asphalt Composite Shingle
Driveways/Garages	No Garages or Carports	The garage will be a front entry garage with the
		driveway facing onto Lynne Drive

According to Section 04, *Residential Parking*, of Article 06, *Parking and Loading*, of the Unified Development Code (UDC), "(i)n single-family or duplex districts, parking garages must be located at least 20-feet behind the front façade for front entry garages" In this case, the applicant is proposing to put the garage approximately four (4) feet in front of the front façade of the single-family home, and if approved the Planning and Zoning Commission and City Council will be waiving this requirement. Staff should note that this waiver has been approved in the Lake Rockwall Estates Subdivision in the past. In addition, "...a building with less than 80% standard masonry construction or which utilizes an excess of 50% cementitious material shall require approval by the City Council in accordance with Section 3.C, *Consideration of a Special Request*, of this Ordinance." In this case, the proposed home does <u>not</u> meet the requirement for exterior materials. Specifically, the proposed home exceeds the maximum amount of cementitious material by 32.00%. With this being said, there are other examples of newer homes in the subdivision that exceed the cementitious material requirements; however, this and the request to deviate the garage orientation standards remain a discretionary decision for the City Council pending a recommendation from the Planning and Zoning Commission. For the purpose of comparing the proposed home to the existing single-family housing located adjacent to or in the vicinity of the *subject property*, staff has provided photos of the properties along Lynne Drive and the proposed building elevations in the attached packet.

NOTIFICATIONS

On December 18, 2024, staff mailed 158 notices to property owners and occupants within 500-feet of the subject property. There are no Homeowner Associations (HOAs) or Neighborhood Organizations within 1,500-feet of the subject property participating in the Neighborhood Notification Program to notify. Additionally, staff posted a sign on the subject property, and advertised the public hearings in the Rockwall Herald Banner as required by the Unified Development Code (UDC). At the time this report was drafted, staff had received one (1) notice in opposition of the applicant's request.

CONDITIONS OF APPROVAL

If the Planning and Zoning Commission chooses to recommend approval of the applicant's request for a Specific Use Permit (SUP) to construct a single-family home as a *Residential Infill within an Established Subdivision*, then staff would propose the following conditions of approval:

- (1) The applicant shall be responsible for maintaining compliance with the operational conditions contained in the Specific Use Permit (SUP) ordinance and which are detailed as follows:
 - (a) Development of the *Subject Property* shall generally conform to the <u>Residential Plot Plan</u> as depicted in *Exhibit* 'A' of the draft ordinance.
 - (b) Construction of a single-family home on the *Subject Property* shall generally conform to the *Building Elevations* depicted in *Exhibit 'B'* of the draft ordinance.
 - (c) The subject property shall be replatted prior to the issuance of a Building Permit; and,
 - (d) Once construction of the single-family home has been completed, inspected, and accepted by the City, the Specific Use Permit (SUP) shall expire, and no further action by the property owner shall be required.
- (2) Any construction resulting from the approval of this Specific Use Permit (SUP) shall conform to the requirements set forth by the Unified Development Code (UDC), the International Building Code (IBC), the Rockwall Municipal Code of Ordinances, city adopted engineering and fire codes and with all other applicable regulatory requirements administered and/or enforced by the state and federal government.

	DEVELOPMENT APPLICA	TION [INING & ZONING CASE NO.
	City of Rockwall		NOTI CITY	E: THE APPLICATION IS NOT CONSIDERED ACCEPTED BY THE UNTIL THE PLANNING DIRECTOR AND CITY ENGINEER HAVE
	Planning and Zoning Department		SIGN	IED BELOW.
	385 S. Goliad Street Rockwall, Texas 75087			CTOR OF PLANNING:
			-	ENGINEER:
	PPROPRIATE BOX BELOW TO INDICATE THE TYPE O			
PLATTING APPLICA	100.00 + \$15.00 ACRE) ¹		G CH/	CATION FEES: ANGE (\$200.00 + \$15.00 ACRE) ¹
	AT (\$200.00 + \$15.00 ACRE) ¹ 0.00 + \$20.00 ACRE) ¹			SE PERMIT (\$200.00 + \$15.00 ACRE) ^{1 & 2} PMENT PLANS (\$200.00 + \$15.00 ACRE) ¹
REPLAT (\$300.00	REPLAT (\$300.00 + \$20.00 ACRE) ¹ OTHER APPLICATION FEES: AMENDING OR MINOR PLAT (\$150.00) I TREE REMOVAL (\$75.00)			
	EMENT REQUEST (\$100.00)	🔲 🗖 VARIA		REQUEST/SPECIAL EXCEPTIONS (\$100.00) 2
SITE PLAN APPLICA		NOTES: 1: IN DETERM	AINING T	THE FEE, PLEASE USE THE EXACT ACREAGE WHEN MULTIPLYING BY THE FOR REQUESTS ON LESS THAN ONE ACRE, ROUND UP TO ONE (1) ACRE.
	PLAN/ELEVATIONS/LANDSCAPING PLAN (\$100.00)	₹ A <u>\$1,000.</u> INVOLVES C	10 FEE	WILL BE ADDED TO THE APPLICATION FEE FOR ANY REQUEST THAT JCTION WITHOUT OR NOT IN COMPLIANCE TO AN APPROVED BUILDING
		PERMIT.		
PROPERTY INFO	RMATION [PLEASE PRINT]			
ADDRESS	178 Lynne Dr. Rock	Lwall	Tx	75032
SUBDIVISION				LOT BLOCK
GENERAL LOCATION				
ZONING, SITE PL	AN AND PLATTING INFORMATION [PLEAS	E PRINT]		
CURRENT ZONING		CURREN	T USE	
PROPOSED ZONING		PROPOSE	D USE	
ACREAGE	LOTS [CURRENT]		1	LOTS [PROPOSED]
SITE PLANS AND	PLATS BY CHECKING THIS BOX YOU ACKNOW FDGE TH	HAT DUE TO TH	E PASS	SAGE OF <u>HB3167</u> THE CITY NO LONGER HAS FLEXIBILITY WITH
REGARD TO ITS A	PPROVAL PROCESS, AND FAILURE TO ADDRESS ANY OF S	STAFF'S COMME	NTS B	Y THE DATE PROVIDED ON THE DEVELOPMENT CALENDAR WILL
	NT/AGENT INFORMATION [PLEASE PRINT/CH	ECK THE PRIMA		NTACT/ORIGINAL SIGNATURES ARE REQUIRED]
CONTACT PERSON		CONTACT PER	SON	
ADDRESS	78 Lynne Dr.	ADD	RESS	310 Lynne Dr.
	J			·
CITY, STATE & ZIP	Rockwall Tx 75032.	CITY, STATE	& ZIP	Rockwall Tx 75032.
PHONE C	972-800-3628	Ph	IONE	214-715-09-79
E-MAIL			MAIL	
NOTARY VERIFIC BEFORE ME, THE UNDERS STATED THE INFORMATIC	ATION [REQUIRED] SIGNED AUTHORITY, ON THIS DAY PERSONALLY APPEARE ON ON THIS APPLICATION TO BE TRUE AND CERTIFIED THE	FOLLOWING:	An	I Palacias Mora (OWNER) THE UNDERSIGNED, WHO
"I HEREBY CERTIFY THAT I . \$	TO COVER THE COST OF THIS APPLICATION HA	S BEEN PAID TO 1	THE CIT	TED HEREIN IS TRUE AND CORRECT; AND THE APPLICATION FEE OF Y OF ROCKWALL ON THIS THE
20, 20				
GIVEN UNDER MY HAND A	and seal of office on this the 6 day of 1000	cemper	20 2	
OWNER'S SIGNATURE Crief Patracios				
NOTARY PUBLIC IN AND FOR THE STATE OF TEXAS ZEVIKE Min arez MY COMMISSION EXPIRES				
DE	VELOPMENT APPLICATION . CITY OF ROCHMALL . 385 50	OUTH GOLIAD ST	REET •	





City of Rockwall Planning & Zoning Department 385 S. Goliad Street Rockwall, Texas 75087 (P): (972) 771-7745 (W): www.rockwall.com

The City of Rockwall GIS maps are continually under development and therefore subject to change without notice. While we endeavor to provide timely and accurate information, we make no guarantees. The City of Rockwall makes no warranty, express or implied, including warranties of merchantability and fitness for a particular purpose. Use of the information is the sole responsibility of the user.

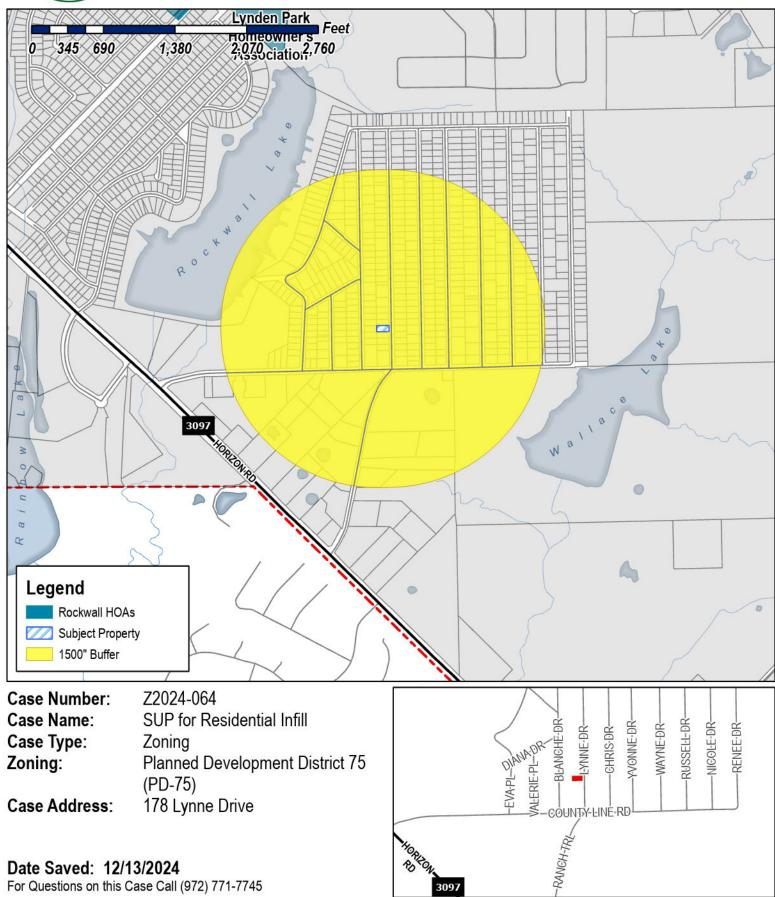


City of Rockwall Planning & Zoning Department 385 S. Goliad Street Rockwall, Texas 75087 (P): (972) 771-7745

(W): www.rockwall.com

The City of Rockwall GIS maps are continually under development and therefore subject to change without notice. While we endeavor to provide timely and accurate information, we make no guarantees. The City of Rockwall makes no warranty, express or implied, including warranties of merchantability and fitness for a particular purpose. Use of the information is the sole responsibility of the user.





For Questions on this Case Call (972) 771-7745

City of Rockwall

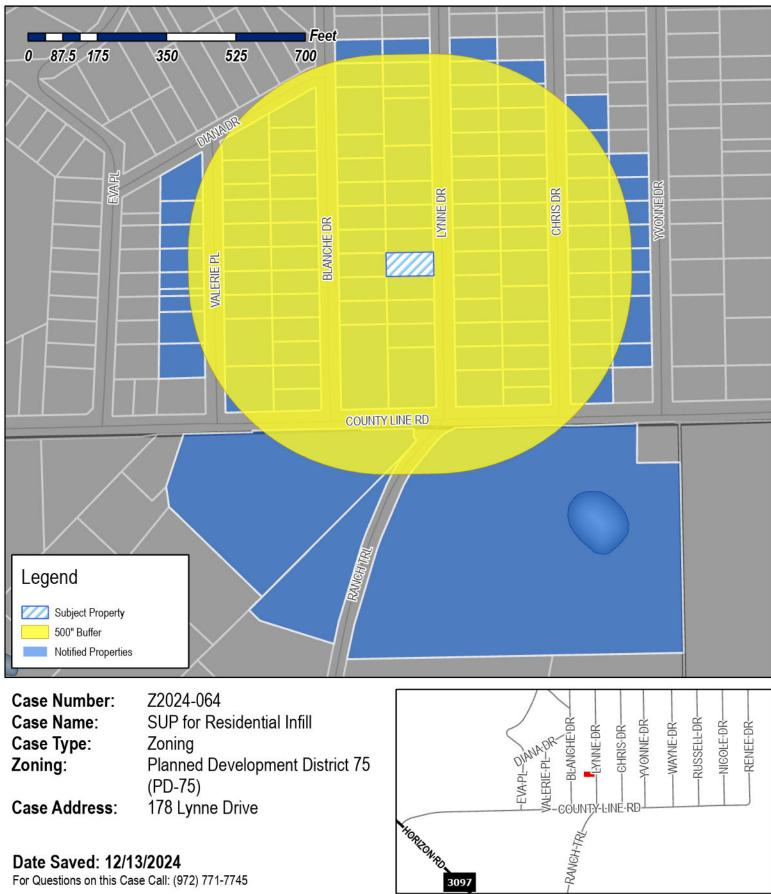
Planning & Zoning Department 385 S. Goliad Street

Rockwall, Texas 75087

(P): (972) 771-7745 (W): www.rockwall.com

The City of Rockwall GIS maps are continually under development and therefore subject to change without notice. While we endeavor to provide timely and accurate information, we make no guarantees. The City of Rockwall makes no warranty, express or implied, including warranties of merchantability and fitness for a particular purpose. Use of the information is the sole responsibility of the user.





3097

For Questions on this Case Call: (972) 771-7745

RESIDENT 109 BLANCHE DR ROCKWALL, TX 75032

GAMBOA SOCORRO 114 W RIDGEWOOD DR GARLAND, TX 75041

RESIDENT 120 BLANCHE DR ROCKWALL, TX 75032

RESIDENT 121 LYNNE DR ROCKWALL, TX 75032

MCDONNELL BRANDON THOMAS 124 CHRIS DRIVE ROCKWALL, TX 75032

> RESIDENT 131 LYNNE DR ROCKWALL, TX 75032

TORRES DESTINY MARY 134 YVONNE DR ROCKWALL, TX 75032

HOLGUIN CECILIA **140 YVONNE DRIVE** ROCKWALL, TX 75032

RESIDENT 144 BLANCHE DR ROCKWALL, TX 75032

ALMARAZ JUAN V DIAZ 147 CHRIS LANE ROCKWALL, TX 75032

SALAS ALBERTO R & ADELA A 109 VALERIE PL ROCKWALL, TX 75032

CANIZALES ELIDA VILLAREAL 115 CHRIS DR ROCKWALL, TX 75032

HPA CL1 LLC 120 S RIVERSIDE PLZ STE 2000 CHICAGO, IL 60606

> FERNANDEZ URBANO 1235 VZ CR3425 WILLS POINT, TX 75169

RANGEL ADELA 125 CHRIS DR ROCKWALL, TX 75032

132 BLANCHE DR ROCKWALL, TX 75032

RESIDENT 137 VALERIE PL ROCKWALL, TX 75032

HOLGUIN CECILIA **140 YVONNE DRIVE** ROCKWALL, TX 75032

RESIDENT 144 LYNNE DR ROCKWALL, TX 75032

VALDEZ MARY ESTHER 148 VALERIE PL ROCKWALL, TX 75032

RESIDENT 112 CHRIS DR ROCKWALL, TX 75032

RESIDENT 118 BLANCHE DR ROCKWALL, TX 75032

OLIVARES JAIME 1209 QUAIL DR GARLAND, TX 75040

RESIDENT 124 LYNNE DR ROCKWALL, TX 75032

NORTON ANA ESTELA & MITCHELL EVERETT NORTON 130 CHRIS DR ROCKWALL, TX 75032

> HERNANDEZ SONIA BETANCOURT 134 YVONNE DR ROCKWALL, TX 75032

> > SANCHEZ ROSA & **ISMAEL PALACIOS** 140 CHRIS DR ROCKWALL, TX 75032

> > RESIDENT 143 LYNNE DR ROCKWALL, TX 75032

BETETA RUTH E 1452 GREENBROOK DR ROCKWALL, TX 75032

RESIDENT 149 VALERIE PL ROCKWALL, TX 75032

RESIDENT

VARGAS RICARDO 149 BLANCHE DR ROCKWALL, TX 75032

LUU LONG MINH AND THUC-UYEN THI LE AND DUY THANH PHAM 154 LYNNE DR ROCKWALL, TX 75032

> RESIDENT 159 CHRIS DR ROCKWALL, TX 75032

ZAVALA HUMBERTO & IMELDA 160 YVONNE DR ROCKWALL, TX 75032

> LOREDO SUSANA 166 CHRIS DR ROCKWALL, TX 75032

> RESIDENT 168 VALERIE PL ROCKWALL, TX 75032

> RESIDENT 172 VALERIE PL ROCKWALL, TX 75032

TONG VINCENT HIEU AND TIFFANY PHU 174 SUNRAY CREEK DR KATY, TX 77493

CASTANEDA NOE A 175 BLANCHE DR ROCKWALL, TX 75032

PALACIOS ARIEL 178 LYNNE DR ROCKWALL, TX 75032 VARGAS RICARDO 149 BLANCHE DR ROCKWALL, TX 75032

VAZQUEZ RAMON LOPEZ 156 BLANCHE DR ROCKWALL, TX 75032

TEPOX FABIOLA DOMINGUEZ 159 VALERIE PL ROCKWALL, TX 75032

> VARGAS RICARDO 163 BLANCHE DR ROCKWALL, TX 75032

CHEPETLA ANTHONY 167 LYNNE DRIVE ROCKWALL, TX 75032

> ZALOMANTE LLC 1690 LYNN LN LUCAS, TX 75002

CARRILLO JORGE 173 CHRIS DR ROCKWALL, TX 75032

LOC PHU AND VINCENT TONG 174 SUNRAY CREEK DR KATY, TX 77493

> RESIDENT 178 BLANCHE DR ROCKWALL, TX 75032

RESIDENT 179 LYNNE DR ROCKWALL, TX 75032 RESIDENT 150 CHRIS DR ROCKWALL, TX 75032

RESIDENT 157 LYNNE DR ROCKWALL, TX 75032

DURAN ROCIO 160 VALERIE PL ROCKWALL, TX 75032

HERNANDEZ JOSE O AND MIRIAM G SALAZAR AND JESUS HERNANDEZ SALAZAR 164 LYNNE DR ROCKWALL, TX 75032

> RESIDENT 168 BLANCHE DR ROCKWALL, TX 75032

COLIN JOSE ENRIQUE OSORNIO 171 CRAWFORD LN ROYSE CITY, TX 75189

> TONG VINCENT 174 SUNRAY CREEK DR KATY, TX 77493

RESIDENT 175 VALERIE PL ROCKWALL, TX 75032

RESIDENT 178 VALERIE PL ROCKWALL, TX 75032

RESIDENT 180 YVONNE DR ROCKWALL, TX 75032 JIMENEZ ALMA RODRIGUEZ 181 CHRIS DR ROCKWALL, TX 75032

> RESIDENT 187 VALERIE PL ROCKWALL, TX 75032

SANCHEZ ALEJANDRO & KARLA CAMACHO 190 YVONNE DR ROCKWALL, TX 75032

RESIDENT 193 CHRIS DR ROCKWALL, TX 75032

MELENDEZ HOPE 199 DIANA DR ROCKWALL, TX 75032

MOONEY GERALD M & JEWELL F REV LIV TR 2 BROWNWOOD LONGVIEW, TX 75602

> RESIDENT 203 CHRIS DR ROCKWALL, TX 75032

> RESIDENT 204 LYNNE DR ROCKWALL, TX 75032

> RESIDENT 209 VALERIE PL ROCKWALL, TX 75032

CRUZ MARIA D AND IGNACIO D 212 LYNNE DR ROCKWALL, TX 75032 RESIDENT 185 BLANCHE DR ROCKWALL, TX 75032

RETANA JOSE L 187 LYNNE DR ROCKWALL, TX 75032

RESIDENT 192 LYNNE DR ROCKWALL, TX 75032

GARCIA JOSE 195 BLANCHE DR ROCKWALL, TX 75032

CANADY JERRY ANN 199 VALERIE PL ROCKWALL, TX 75032

ARROYO MARGARITO & LUCIA ARROYO-ESPINOSA 202 BLANCHE DR ROCKWALL, TX 75032

UNDERWOOD TAMMY M AND CAITLIN A DAVIS-WILSON 203 LYNNE DRIVE ROCKWALL, TX 75032

> RESIDENT 204 YVONNE DR ROCKWALL, TX 75032

URBINA ARACELI C 209 BLANCHE DR ROCKWALL, TX 75032

GALLEGOS JOSE GUADALUPE 212 LYNNE DR ROCKWALL, TX 75032 ESQUIVEL ZAIDA 186 CHRIS DRIVE ROCKWALL, TX 75032

ALVAREZ FRANCISCO J 190 BLANCHE DR ROCKWALL, TX 75032

JIMENEZ HERIBERTO FERRER AND CRISTINA MORENO SALAZAR 192 VALERIE PLACE ROCKWALL, TX 75032

> RESIDENT 196 CHRIS DR ROCKWALL, TX 75032

> CANADY JERRY ANN 199 VALERIE PLACE ROCKWALL, TX 75032

TOVAR JUAN GABRIEL 202 VALERIE PLACE ROCKWALL, TX 75032

UNDERWOOD TAMMY M AND CAITLIN A DAVIS-WILSON 203 LYNNE DRIVE ROCKWALL, TX 75032

TORRES JAIME AND BERNICE 204 CHRIS DR ROCKWALL, TX 75032

> RESIDENT 210 YVONNE DR ROCKWALL, TX 75032

RICO RUIZ CARLOS AND MARIA 212 VALERIE PL ROCKWALL, TX 75032 **BALDERAS JOSE C GARCIA & ERIKA MARTINEZ** PEREZ 213 CHRIS DRIVE ROCKWALL, TX 75032

> RESIDENT 216 CHRIS DR ROCKWALL, TX 75032

> CARMONA JOEL 221 NICOLE DR ROCKWALL, TX 75032

> RESIDENT 226 BLANCHE DR ROCKWALL, TX 75032

SCHULKE VANESSA AND ANTHONY FRESQUEZ 229 VALERIE PL ROCKWALL, TX 75032

> HERNANDEZ GUILLERMINA 231 CHRIS DRIVE ROCKWALL, TX 75032

RAMIREZ MARTHA E 235 LYNNE DRIVE ROCKWALL, TX 75032

RESIDENT 247 BLANCHE DR ROCKWALL, TX 75032

MARTINEZ CARLOS ALONZO 252 CHRIS DR ROCKWALL, TX 75032

SALAZAR-CARMONA MIRIAM GUADALUPE 263 LYNNE DR ROCKWALL, TX 75032

RESIDENT 214 BLANCHE DR ROCKWALL, TX 75032

RESIDENT 219 BLANCHE DR ROCKWALL, TX 75032

MAZARIEGOS ROMULO AND ESTELA 224 YVONNE DR ROCKWALL, TX 75032

> GUADALUPE JOSE AND 229 BLANCHE DR ROCKWALL, TX 75032

YANEZ MARIA TERESA 230 CHRIS DR ROCKWALL, TX 75032

234 BLANCHE DR ROCKWALL, TX 75032

RESIDENT 242 CHRIS DR ROCKWALL, TX 75032

GUARDIOLA GUADALUPE J 247 CHRIS DR ROCKWALL, TX 75032

RESIDENT 254 LYNNE DR ROCKWALL, TX 75032

RESIDENT 265 BLANCHE DR ROCKWALL, TX 75032

RESIDENT 215 LYNNE DR ROCKWALL, TX 75032

RUIZ JOSE C 219 VALERIE PL ROCKWALL, TX 75032

CASTILLO CELIA GURRUSQUIETA 225 LYNNE DR ROCKWALL, TX 75032

GUTIERREZ JOSE G & ANGELA A 229 BLANCHE DR ROCKWALL, TX 75032

> PEREZ FERMIN 230 LYNN DRIVE ROCKWALL, TX 75032

CARMONA MARTIN SALVADOR 235 LYNNE DR ROCKWALL, TX 75032

> RODRIGUEZ ALMA R 242 CHRIS DRIVE ROCKWALL, TX 75032

CARMONA EVELIA 249 LYNNE DR ROCKWALL, TX 75032

RESIDENT 262 CHRIS DR ROCKWALL, TX 75032

RESIDENT 266 LYNNE DR ROCKWALL, TX 75032

ANGELA ANN GUTIERREZ

RESIDENT

RESIDENT 273 LYNNE DR ROCKWALL, TX 75032

RESIDENT 283 LYNNE DR ROCKWALL, TX 75032

QUEVEDO OSCAR F 293 YVONNE ROCKWALL, TX 75032

PALICIOS MARIA 365 LYNNE DR ROCKWALL, TX 75032

CITY OF ROCKWALL ATTN;MARY SMITH 385 S GOLIAD ST ROCKWALL, TX 75087

MENDOZA ERICK CRUZ 4100 ANDYS LANE PARKER, TX 75002

CORDOVA JUAN JOSE RANGEL 4427 FM 550 ROYSE CITY, TX 75189

> LICEA JOSE DELFINO 448 LYNNE DR ROCKWALL, TX 75032

> RESIDENT 505 COUNTY LINE RD ROCKWALL, TX 75032

> FLORES DAYANARA & JAMES GLEASON 611 MEADOW DR ROCKWALL, TX 75032

RESIDENT 276 LYNNE DR ROCKWALL, TX 75032

RESIDENT 288 LYNNE DR ROCKWALL, TX 75032

RANCH TRAIL VENTURES LLC 315 RANCH TRAIL ROCKWALL, TX 75032

> RESIDENT 382 RANCH TRL ROCKWALL, TX 75032

CARMONA JOSE ROBERTO & MARIA BLANCA RESENDIZ 397 CHRIS DR ROCKWALL, TX 75032

RENOVATION SPECIALIST LLC 411 CHRIST DRIVE ROCKWALL, TX 75032

> RANGEL JUAN 4427 FM 550 ROYSE CITY, TX 75187

> DIAZ JOSE LUIS 494 LYNNE DR ROCKWALL, TX 75032

BIG LEAGUE SPORTS ACADEMY INC 5508 FOREST LANE DALLAS, TX 75230

GUTIERREZ DONATILO & BLANCA 6514 BUNKER HILL CT ROWLETT, TX 75089 RESIDENT 281 BLANCHE DR ROCKWALL, TX 75032

FRANCO RODOLFO & CARMEN FRANCO 291 SMITH ACRES DR ROYSE CITY, TX 75189

MAZARIEGOS EDGAR & SONIA I 3248 BLACKLAND RD ROYSE CITY, TX 75189

> CITY OF ROCKWALL 385 S GOLIAD ST ROCKWALL, TX 75087

> RESIDENT 405 RANCH TRL ROCKWALL, TX 75032

MBA CUSTOM HOMES LLC 430 RENEE DRIVE ROCKWALL, TX 75032

RONQUILLO ALMA DELIA 444 EVA PL ROCKWALL, TX 75032

DIAZ JOSE LUIS 494 LYNNE DR ROCKWALL, TX 75032

GARCIA MARTIN 590 SUN VALLEY DR ROYSE CITY, TX 75189

GUEVARA JOSE 6938 STATE HIGHWAY 50 COMMERCE, TX 75428 ROCKWALL HOUSING DEVELOPMENT CORPORATION 787 HAIL DRIVE ROCKWALL, TX 75032

GUEVARA CARLOS & MONICA A 802 N ALAMO RD ROCKWALL, TX 75087 PAVON MARISOL 810 E. DOUGHERTY DR GARLAND, TX 75041

SALAS HECTOR JABIER & CAROLINA ORTIZ 921 W YELLOWJACKET LANE APT 105 ROCKWALL, TX 75087

PUBLIC NOTICE

Property Owner and/or Resident of the City of Rockwall:

You are hereby notified that the City of Rockwall Planning and Zoning Commission and City Council will consider the following application:

Z2024-064: SUP for Residential Infill

Hold a public hearing to discuss and consider a request by Inocencio Barron on behalf of Ariel Palacios for the approval of a <u>Specific Use Permit (SUP)</u> for *Residential Infill in an Established Subdivision* on a 0.1650-acre parcel of land identified as Lot 910-A0 of Rockwall Lake Estates #2 Addition, City of Rockwall, Rockwall County, Texas, zoned Planned Development District 75 (PD-75) for Single Family 7 (SF-7) District, addressed as 178 Lynne Drive, and take any action necessary.

For the purpose of considering the effects of such a request, the Planning and Zoning Commission will hold a public hearing on <u>Tuesday</u>, <u>January 14</u>, <u>2025 at 6:00</u> <u>PM</u>, and the City Council will hold a public hearing on <u>Tuesday</u>, <u>January 21 2025 at 6:00 PM</u>. These hearings will be held in the City Council Chambers at City Hall, 385 S. Goliad Street.

As an interested property owner, you are invited to attend these meetings. If you prefer to express your thoughts in writing please return the form to:

Angelica Guevara Rockwall Planning and Zoning Dept. 385 S. Goliad Street Rockwall, TX 75087

You may also email your comments to the Planning Department at planning@rockwall.com. If you choose to email the Planning Department please include your name and address for identification purposes.

Your comments must be received by Tuesday, January 21 2025 at 4:00 PM to ensure they are included in the information provided to the City Council.

Sincerely,

Ryan Miller, AICP

Director of Planning & Zoning



MORE INFORMATION ON THIS CASE CAN BE FOUND AT: https://sites.google.com/site/rockwallplanning/development/development-cases

- - PLEASE RETURN THE BELOW FORM

Case No. Z2024-064: SUP for Residential Infill

Please place a check mark on the appropriate line below:

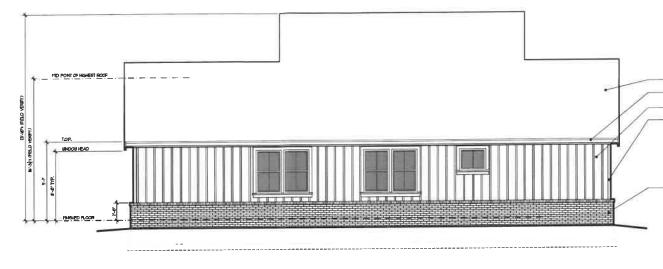
I am in favor of the request for the reasons listed below.

I am opposed to the request for the reasons listed below.

Name: Address:

Tex. Loc. Gov. Code, Sec. 211.006 (d) If a proposed change to a regulation or boundary is protested in accordance with this subsection, the proposed change must receive, in order to take effect, the affirmative vote of at least three-fourths of all members of the governing body. The protest must be written and signed by the owners of at least 20 percent of either: (1) the area of the lots or land covered by the proposed change; or (2) the area of the lots or land immediately adjoining the area covered by the proposed change and extending 200 feet from that area.

PLEASE SEE LOCATION MAP OF SUBJECT PROPERTY ON THE BACK OF THIS NOTICE



LEFT SIDE ELEVATION

5

r

μ.



FRONT ELEVATION SCALE : 14" . 1-0"



ROOFING MATERIAL (SEE ROOF PLAN)

G. L GUTTER ON 2 X & FASCIA CAU DOUNSPOUTS (SEE ROOF PLAN) I X 2 CEDAR BATTENS + 12' O.C. OVER V2' ACX PLYNOOD

5/4 X CEDAR CORNER BD&

THE TYPE OF EXTERSOR FINAL THE INSTALLATION AND THE GATERIPROPENS DETAILS ARE ALL TO BE THE FILL RESPONSIBILITY OF THE OWNERULAR THIS DESIGNER ASSIMES NO RESPONSED TO FOR THE INTERNITY OF THE OLIGI BANELOFFE

BRICK VENEER



Important: ornacion finilare studi vetti 41 conditione and dimensione before beginning construction. Any disceptionics shull be reported to Lafestyle Deegn Source for junification and as construction before proceeding with very. Contractor Buildea dual assimile capsonibility for all errors tito are not reported (SSS) 266-2139

THE CONTRACTOR ABSURED FULL RESPONSIBILITY FOR THE CONNECT NOTALLATION OF ALL ENTERIOR FINISHED AND UEAD EXPROCEMING.

1



.

L.





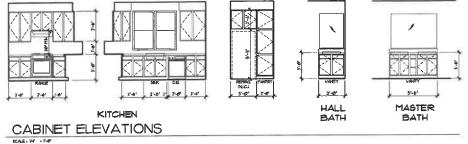


Emportant: Contractor Bolders that verify all conditions and dimensional before beginning constraction. Any there-proneed will be reported to 1.6580/eb Design Service for unditi-form and a convenient before proceeding with work. Contractor Builders that acouttie responsibility for all errors that are not reported 1.85812(c+119)

MAIN FLOOR	1198 SQ. FT.
TOTAL AREA	1195 SQ. FT.
GARAGE AREA	- 396 SQ. FT.

Г







10

L

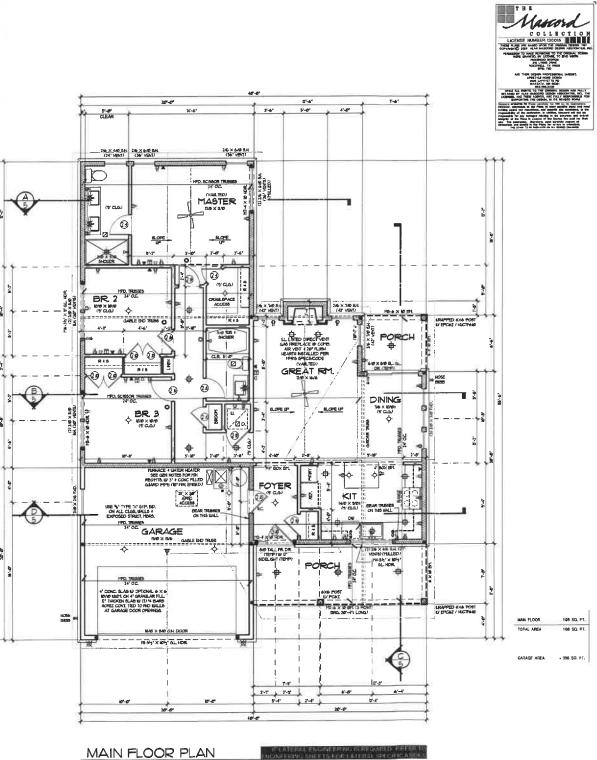
ځ

Important: Contractor Bindlers shall venty all conditions and dimensional before beginning constrained. May discrepancies shall be reported to LiefSible Beagin Service for justifications and or concertons below proceedings with vert. Contractor Builders alcell issume exponsibility for all errors that are not reported (2008; 266-3139)

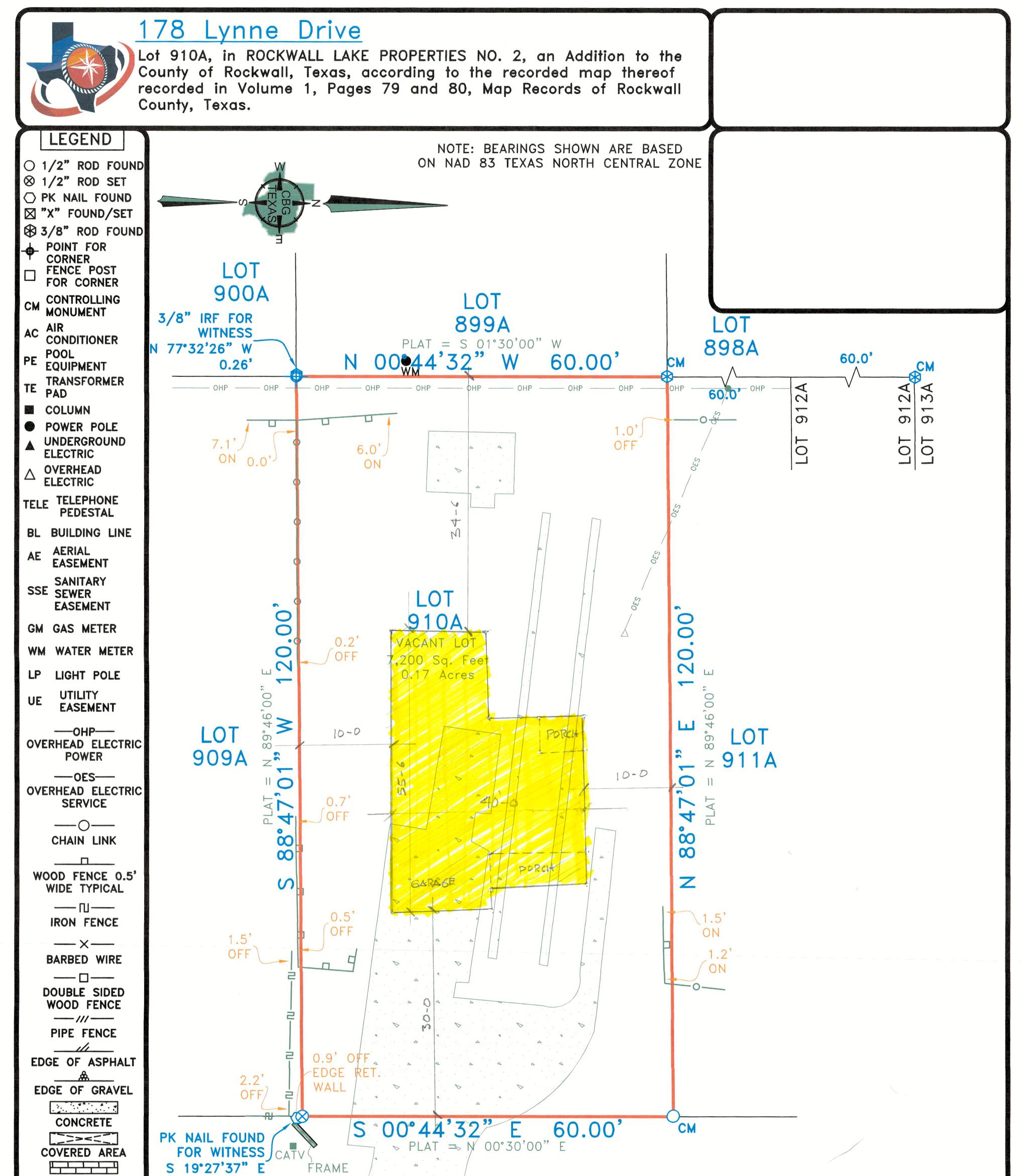


C.O., DET LOCATION CARRON HONOMOR ALAR'S SHALL BE LOCATED IN EA DEDROCH OR UTHAN'S HEET CUIDIDE OF EA BEDROCH DOOR AT EVERY ROOR LEVEL & DEDROCHS

(SEE SHEET 'G' FOR ADD'L INFO)



SCALE . 144' . T-0'



BRICK 0.84' RET. WALL	
WOOD DECK 335.5' TO COUNTY LINE ROAD (PER PLAT = COUNTY ROAD)	LYNNE DRIVE
EXCEPTIONS: NOTE: This survey is made in conjunction with the information provided by the client. CBG Surveying Texas, LLC has not researched the land title records for the existence of easements, restrictive covenants or other encumbrances.	 50' R.O.W. NOTES: NOTE: BEARINGS, EASEMENTS AND BUILDING LINES ARE BY RECORDED PLAT UNLESS OTHERWISE NOTED. FLOOD NOTE: According to the F.I.R.M. No. 48397C0040L, this property does lie in Zone X and DOES NOT lie within the 100 year flood zone. This survey is made in conjunction with the information provided by the client. Use of this survey by any other parties and/or for other purposes shall be at user's own risk and any loss resulting from other use shall not be the responsibility of the undersigned. This is to certify that I have on this date made a careful and accurate survey on the ground of the subject property. The plat hereon is a correct and accurate representation of the property lines and dimensions are as indicated; location and type of buildings are as shown; and EXCEPT AS SHOWN, there are no visible and apparent encroachments or protrusions on the ground.
	Drawn By: <u>SG</u> Scale: $1" = 20'$ Drawn $OO_{1/2}/OA$
Accepted by: Purchaser Date: Purchaser	Date: 09/13/24 ABEL P. STENDAHL GF No.: 419 Century Plaza Dr., Ste. 210 6754 GFN 9 214.349.9485 9 214.349.9485 Job No. 2414765 F 214.349.2216 Www.cbgtxllc.com Bel STENDAHL



HOUSING ANALYSIS FOR CASE NO. Z2024-064

PLANNING AND ZONING DEPARTMENT

385 S. GOLIAD STREET • ROCKWALL, TX 75087 PHONE: (972) 771-7745 • EMAIL: PLANNING@ROCKWALL.COM

ADJACENT HOUSING ATTRIBUTES

ADDRESS	HOUSING TYPE	YEAR BUILT	HOUSE SF	ACCESSORY BUILDING	EXTERIOR MATERIALS
121 Lynne Drive	Vacant	N/A	N/A	N/A	N/A
143 Lynne Drive	Modular Home	2019	1,952	N/A	Siding
144 Lynne Drive	Modular Home	1980	1,788	740	Siding
157 Lynne Drive	Modular Home	1980	1,024	N/A	Siding
164 Lynne Drive	Single-Family Home	2004	3,186	N/A	Brick and Stone
167 Lynne Drive	Single-Family Home	2017	1,700	192	Brick and Stone
178 Lynne Drive	Modular Home	1974	1,976	312	Siding
179 Lynne Drive	Vacant	N/A	N/A	100	N/A
187 Lynne Drive	Modular Home	1980	1,064	400	Siding
192 Lynne Drive	Modular Home	1982	1,064	320	Siding
	AVERAGES:	1992	1,719	344	·



HOUSING ANALYSIS FOR CASE NO. Z2024-064

PLANNING AND ZONING DEPARTMENT 385 S. GOLIAD STREET • ROCKWALL, TX 75087 PHONE: (972) 771-7745 • EMAIL: <u>PLANNING@ROCKWALL.COM</u>





HOUSING ANALYSIS FOR CASE NO. Z2024-064

PLANNING AND ZONING DEPARTMENT 385 S. GOLIAD STREET • ROCKWALL, TX 75087 PHONE: (972) 771-7745 • EMAIL: <u>PLANNING@ROCKWALL.COM</u>



144 Lynne Drive





HOUSING ANALYSIS FOR CASE NO. Z2024-064

PLANNING AND ZONING DEPARTMENT 385 S. GOLIAD STREET • ROCKWALL, TX 75087 PHONE: (972) 771-7745 • EMAIL: <u>PLANNING@ROCKWALL.COM</u>



164 Lynne Drive





HOUSING ANALYSIS FOR CASE NO. Z2024-064

PLANNING AND ZONING DEPARTMENT 385 S. GOLIAD STREET • ROCKWALL, TX 75087 PHONE: (972) 771-7745 • EMAIL: <u>PLANNING@ROCKWALL.COM</u>







HOUSING ANALYSIS FOR CASE NO. Z2024-064

PLANNING AND ZONING DEPARTMENT 385 S. GOLIAD STREET • ROCKWALL, TX 75087 PHONE: (972) 771-7745 • EMAIL: <u>PLANNING@ROCKWALL.COM</u>



ORDINANCE NO. <u>25-XX</u>

SPECIFIC USE PERMIT NO. S-3XX

AN ORDINANCE OF THE CITY COUNCIL OF THE CITY OF ROCKWALL, TEXAS, AMENDING PLANNED DEVELOPMENT DISTRICT 75 (PD-75) [ORDINANCE NO. 16-01] AND THE UNIFIED DEVELOPMENT CODE (UDC) [ORDINANCE NO. 20-02] OF THE CITY OF ROCKWALL, ROCKWALL COUNTY, TEXAS, AS PREVIOUSLY AMENDED, SO AS TO GRANT A SPECIFIC USE PERMIT (SUP) FOR RESIDENTIAL INFILL IN AN ESTABLISHED SUBDIVISION TO ALLOW THE CONSTRUCTION OF A SINGLE-FAMILY HOME ON A 0.1650-ACRE PARCEL OF LAND, **IDENTIFIED AS LOT 910-A0 OF THE ROCKWALL LAKE ESTATES** #2 ADDITION, CITY OF ROCKWALL, ROCKWALL COUNTY, TEXAS; AND MORE SPECIFICALLY DESCRIBED AND DEPICTED IN EXHIBIT 'A' OF THIS ORDINANCE; PROVIDING FOR SPECIAL **CONDITIONS**; PROVIDING FOR A PENALTY OF FINE NOT TO EXCEED THE SUM OF TWO THOUSAND DOLLARS (\$2,000.00) FOR EACH OFFENSE; PROVIDING FOR A SEVERABILITY CLAUSE; PROVIDING FOR A REPEALER CLAUSE; PROVIDING FOR AN EFFECTIVE DATE.

WHEREAS, the City has received a request by Inocencio Barron on behalf of Ariel Palacios for the approval of a <u>Specific Use Permit (SUP)</u> for Residential Infill in an Established Subdivision for the purpose of constructing a single-family home on a 0.1650-acre parcel of land identified as Lot 910-A0 of the Rockwall Lake Estates #2 Addition, City of Rockwall, Rockwall County, Texas, zoned Planned Development District 75 (PD-75) for Single-Family 7 (SF-7) District land uses, addressed as 178 Lynne Drive, and being more specifically described and depicted in *Exhibit 'A'* of this ordinance, which herein after shall be referred to as the *Subject Property* and incorporated by reference herein; and

WHEREAS, the Planning and Zoning Commission of the City of Rockwall and the governing body of the City of Rockwall, in compliance with the laws of the State of Texas and the ordinances of the City of Rockwall, have given the requisite notices by publication and otherwise, and have held public hearings and afforded a full and fair hearing to all property owners generally, and to all persons interested in and situated in the affected area and in the vicinity thereof, the governing body in the exercise of its legislative discretion has concluded that Planned Development District 75 (PD-75) [*Ordinance No. 16-01*] and the Unified Development Code (UDC) [*Ordinance No. 20-02*] of the City of Rockwall should be amended as follows:

NOW, THEREFORE, BE IT ORDAINED by the City Council of the City of Rockwall, Texas;

SECTION 1. That Planned Development District 75 (PD-75) [Ordinance No. 16-01] and the Unified Development Code (UDC) [Ordinance No. 20-02] of the City of Rockwall, as heretofore amended, be and the same is hereby amended so as to grant a Specific Use Permit (SUP) for Residential Infill in an Established Subdivision to allow for the construction of a single-family home in an established subdivision in accordance with Article 04, Permissible Uses, of the Unified Development Code (UDC) [Ordinance No. 20-02] on the Subject Property; and,

SECTION 2. That the Specific Use Permit (SUP) shall be subject to the requirements set forth in Planned Development District 75 (PD-75) [*Ordinance No. 16-01*] and Subsection 03.01, *General Residential District Standards*, and Subsection 03.09, *Single-Family 7 (SF-7) District*, of Article 05, *District Development Standards*, of the Unified Development Code (UDC) [*Ordinance No. 20-02*] -- as heretofore amended and may be amended in the future -- and with the following conditions:

2.1 OPERATIONAL CONDITIONS

The following conditions pertain to the construction of a single-family home on the *Subject Property* and conformance to these operational conditions are required:

- 1) The development of the *Subject Property* shall generally conform to the <u>Residential Plot Plan</u> as depicted in *Exhibit 'B'* of this ordinance.
- 2) The construction of a single-family home on the *Subject Property* shall generally conform to the *Building Elevations* depicted in *Exhibit 'C'* of this ordinance.
- 3) The subject property shall be replatted prior to the issuance of a Building Permit.
- 4) Once construction of the single-family home has been completed, inspected, and accepted by the City of Rockwall, this Specific Use Permit (SUP) shall expire, and no further action by the property owner shall be required.

2.2 COMPLIANCE

Approval of this ordinance in accordance with Subsection 02.02, *Specific Use Permits (SUP)* of Article 11, *Development Applications and Review Procedures*, of the Unified Development Code (UDC) will require the *Subject Property* to comply with the following:

 Upon obtaining a Building Permit, should the contractor operating under the guidelines of this ordinance fail to meet the minimum operational requirements set forth herein and outlined in the Unified Development Code (UDC), the City may (after proper notice) initiate proceedings to revoke the Specific Use Permit (SUP) in accordance with Subsection 02.02(F), Revocation, of Article 11, Development Applications and Revision Procedures, of the Unified Development Code (UDC) [Ordinance No. 20-02].

SECTION 3. That the official zoning map of the City be corrected to reflect the changes in zoning described herein.

SECTION 4. That all ordinances of the City of Rockwall in conflict with the provisions of this ordinance be, and the same are hereby repealed to the extent of that conflict.

SECTION 5. Any person, firm, or corporation violating any of the provisions of this ordinance shall be deemed guilty of a misdemeanor and upon conviction shall be punished by a penalty of fine not to exceed the sum of *TWO THOUSAND DOLLARS (\$2,000.00)* for each offence and each and every day such offense shall continue shall be deemed to constitute a separate offense.

SECTION 6. If any section or provision of this ordinance or the application of that section or provision to any person, firm, corporation, situation or circumstance is for any reason judged invalid, the adjudication shall not affect any other section or provision of this ordinance or the application of any other section or provision to any other person, firm, corporation, situation or circumstance, and

the City Council declares that it would have adopted the valid portions and applications of the ordinance without the invalid parts and to this end the provisions of this ordinance shall remain in full force and effect.

SECTION 7. That this ordinance shall take effect immediately from and after its passage.

PASSED AND APPROVED BY THE CITY COUNCIL OF THE CITY OF ROCKWALL, TEXAS, THIS THE 3rd DAY OF FEBRUARY, 2025.

ATTEST: Kristy Teague, <i>City Secretary</i> APPROVED AS TO FORM: Frank J. Garza, <i>City Attorney</i> 1 st Reading: <u>January 21, 2025</u> 2 rd Reading: <u>February 3, 2025</u>		
Kristy Teague, City Secretary APPROVED AS TO FORM: Frank J. Garza, City Attorney 1 st Reading: <u>January 21, 2025</u> 2 rd Reading: <u>February 3, 2025</u>		Trace Johannesen, Mayor
Kristy Teague, City Secretary APPROVED AS TO FORM: Frank J. Garza, City Attorney 1 st Reading: <u>January 21, 2025</u> 2 rd Reading: <u>February 3, 2025</u>		
APPROVED AS TO FORM: Frank J. Garza, City Attorney 1st Reading: January 21, 2025 2rd Reading: February 3, 2025	ATTEST:	
APPROVED AS TO FORM: Frank J. Garza, City Attorney 1st Reading: January 21, 2025 2rd Reading: February 3, 2025		
APPROVED AS TO FORM: Frank J. Garza, City Attorney 1st Reading: January 21, 2025 2rd Reading: February 3, 2025	Kristy Teague, City Secretary	
Frank J. Garza, <i>City Attorney</i> 1 st Reading: <u>January 21, 2025</u> 2 nd Reading: <u>February 3, 2025</u>		
1 st Reading: <u>January 21, 2025</u> 2 nd Reading: <u>February 3, 2025</u>	APPROVED AS TO FORM:	
1 st Reading: <u>January 21, 2025</u> 2 nd Reading: <u>February 3, 2025</u>		
1 st Reading: <u>January 21, 2025</u> 2 nd Reading: <u>February 3, 2025</u>	Frank J. Garza, City Attorney	
2 nd Reading: <u>February 3, 2025</u>		
	1 st Reading: <u>January 21, 2025</u>	
	2 nd Reading: <i>February 3, 2025</i>	

Z2024-064: SUP for 178 Lynne Drive Ordinance No. 25-XX; SUP # S-3XX

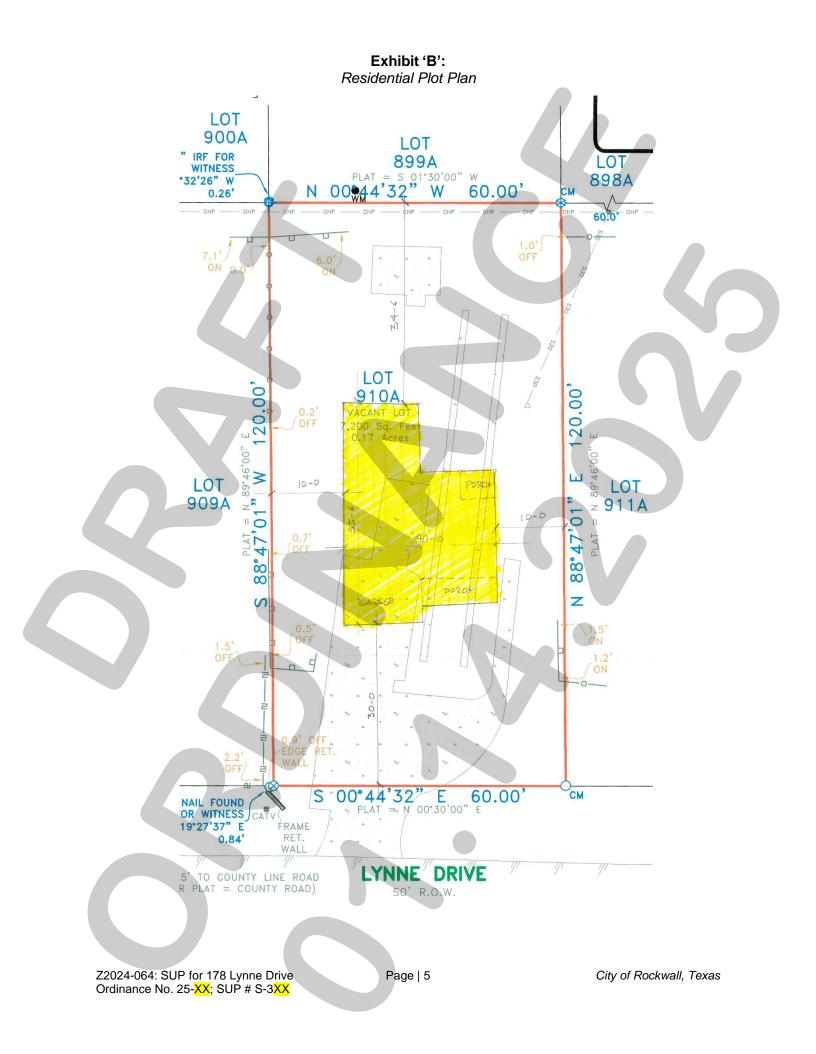
Exhibit 'A': Location Map

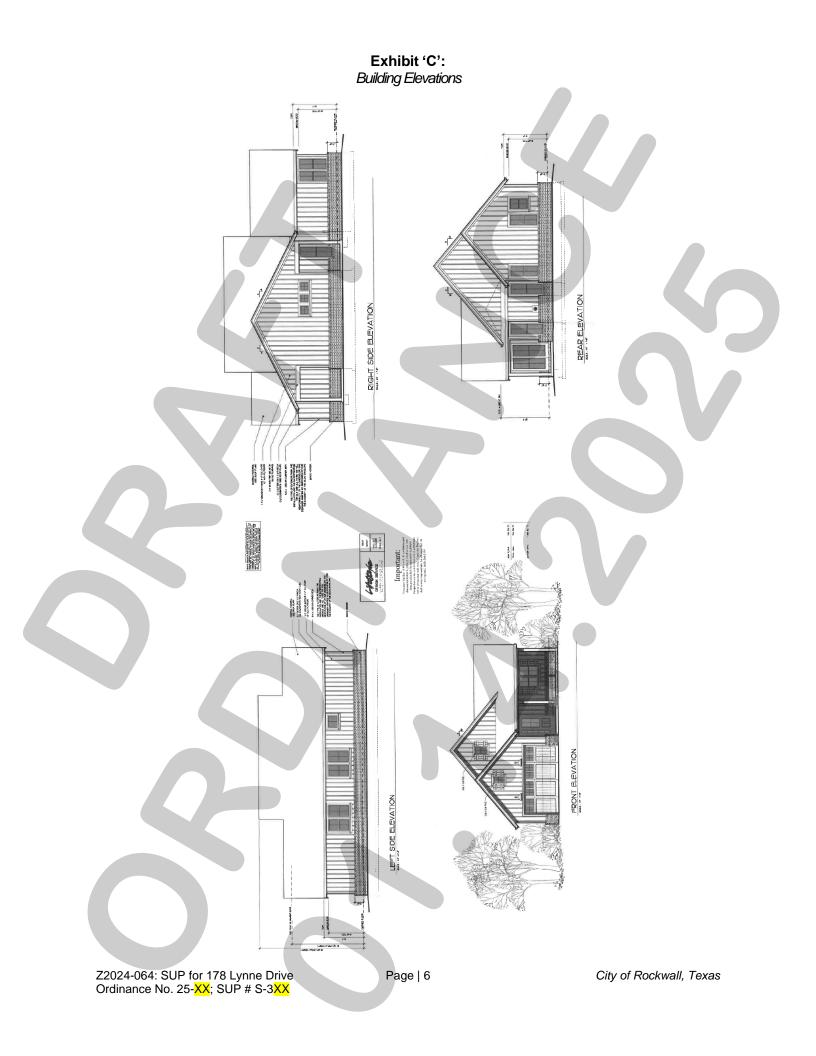
Address: 178 Lynne Drive

Legal Description: Lot 910-A of the Rockwall Lake Estates #2 Addition



Z2024-064: SUP for 178 Lynne Drive Ordinance No. 25-XX; SUP # S-3XX







PLANNING AND ZONING COMMISSION MEMORANDUM

PLANNING AND ZONING DEPARTMENT 385 S. GOLIAD STREET • ROCKWALL, TX 75087 PHONE: (972) 771-7745 • EMAIL: PLANNING@ROCKWALL.COM

TO:	Planning and Zoning Commission
FROM:	Angelica Guevara, Planning Technician
DATE:	January 14, 2025
SUBJECT:	MIS2024-020; Exception to the Fence Material Standards for 214 Lakeview Drive

The applicant, Donyelle Fenton, is requesting the approval of an *Exception* to the *Fence Standards* to allow the construction of a fence on the subject property. The subject property is located on a 0.239-acre parcel of land (*i.e. Lot 5, Block A, Lakeridge Park Addition*) and is addressed as 214 Lakeview Drive. In this case, the applicant is requesting to repair and replace the existing wood picket fence and wooden posts with the same building materials. Based on the applicant's letter, they are requesting a wood picket fence in order to maintain an unobstructed view from their back yard as shown in *Figure 1*.



FIGURE 1: EXISTING WOOD PICKET FENCE AND VIEW FROM YARD

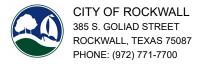
According to Article 13, Definitions, of the Unified Development Code (UDC), a fence is defined as "(a)ny wall or structure of any material for which the purpose is to provide protection from intrusion, both physical and visual, to prevent escape, mark a boundary, enclose, screen, restrict access to, or decorate any lot, building, or structure." In addition, Subsection 08.02, General Fence Standards, Article 08, Landscape and Fence Standards, of the Unified Development Code (UDC) states that, "(u)nless otherwise provided for in this section (i.e. Section 08. Fence Standards), the following material requirements shall apply to all residential and non-residential fences: ... (1) Permitted fencing materials are limited to wood pickets, vinyl coated chain link, wrought iron, decorative metal (i.e. with the appearance of wrought iron but is made of powder-coated steel, aluminum or covered with a corrosion protection finish), brick, stone, split face CMU or burnished block, vinyl,

fiberglass composite, and concrete with stone face/form liner ..." Subsection 08.03, *Residential Fences*, Article 08, *Landscape and Fence Standards*, of the Unified Development Code (UDC), states that "(a)ll new transparent fencing shall be wrought iron that is a minimum of four (4) feet in height and a maximum of eight (8) feet in height.." In addition, Subsection 08.03 (B) *Fence Standards for Existing and Infill Single-Family and Duplex Properties*, Article 08, *Landscape and Fence Standards*, of the Unified Development Code (UDC), states that, "all fences being proposed in established residential areas...shall be architecturally compatible with the design, materials, and colors of the existing fences in the area."

In accordance with the UDC requirements outlined above, a wood picket fence is an allowable fence material for the subject property; however, as the property is located within an established residential area, it is subject to the *Transparent Fencing* standards, which mandate the use of a wrought iron fence. In addition, wood fence posts would not be permitted by the fence standards. Furthermore, staff reviewed the surrounding properties along Lakeview Drive and found that the majority of homes either feature a wrought iron fence or have no fence at all, making the applicant's request inconsistent with the fencing conditions in the area. Staff should point out that this same request was brought forward by the applicant at the November 26, 2024 meeting. At this meeting, a motion to approve failed by a vote of 3-1 with Commissioner Hagaman dissenting; however, a subsequent motion to deny the request without prejudice passed by a vote of 4-0 to allow the applicant the ability to resubmit the request.

With all of this being said, the approval of an exception is a discretionary decision for the Planning and Zoning Commission. Should the Planning and Zoning Commission have any questions concerning the applicant's request, staff will be available at the meeting on <u>January 14, 2025</u>.

PROJECT COMMENTS



DATE: 12/19/2024

PROJECT NUMBER:	MIS2024-020
PROJECT NAME:	Variance Request for 214 Lakeview Drive
SITE ADDRESS/LOCATIONS:	214 LAKEVIEW DR

CASE CAPTION: Discuss and consider a request by Donyelle Fenton for the approval of a Miscellaneous Case for an Exception to the Fence Standards to allow the construction of a fence on a 0.239-acre parcel of land identified as Lot 5, Block A, Lakeridge Park Addition, City of Rockwall, Rockwall County, Texas, zoned Single-Family 10 (SF-10) District, addressed as 214 Lakeview Drive, and take any action necessary.

DEPARTMENT	REVIEWER	DATE OF REVIEW	STATUS OF PROJECT	
ENGINEERING	Madelyn Price	12/18/2024	Approved w/ Comments	
12/18/2024: 1. Fence can't be i	n easement or ROW.			
DEPARTMENT	REVIEWER	DATE OF REVIEW	STATUS OF PROJECT	
BUILDING	Craig Foshee	12/19/2024	Approved w/ Comments	
12/18/2024: Will need to obtain	a fence permit through the Building Inspection	Department if approved.		
DEPARTMENT	REVIEWER	DATE OF REVIEW	STATUS OF PROJECT	
FIRE	Ariana Kistner	12/18/2024	Approved	
No Comments				
DEPARTMENT	REVIEWER	DATE OF REVIEW	STATUS OF PROJECT	
GIS	Lance Singleton	12/16/2024	Approved	
No Comments				
DEPARTMENT	REVIEWER	DATE OF REVIEW	STATUS OF PROJECT	
POLICE	Chris Cleveland	12/16/2024	Approved	
No Comments				
DEPARTMENT	REVIEWER	DATE OF REVIEW	STATUS OF PROJECT	
PARKS	Angelica Guevara	12/19/2024	N/A	
No Comments				
DEPARTMENT	REVIEWER	DATE OF REVIEW	STATUS OF PROJECT	
PLANNING	Angelica Guevara	12/19/2024	Approved w/ Comments	

Please address the following comments (M= Mandatory Comments; I = Informational Comments)

1.1 This is a request approval of a Miscellaneous Case for an Exception to the Fence Standards to allow the construction of a fence on a 0.239-acre parcel of land identified as Lot 5, Block A, Lakeridge Park Addition, City of Rockwall, Rockwall County, Texas, zoned Single-Family 10 (SF-10) District, addressed as 214 Lakeview Drive.

1.2 For questions or comments concerning this case please contact Angelica Guevara in the Planning Department at (972) 772-6438 or email aguevara@rockwall.com.

I.3 According to Article 13, Definitions, of the Unified Development Code (UDC), a fence is defined as "(a)ny wall or structure of any material for which the purpose is to provide protection from intrusion, both physical and visual, to prevent escape, mark a boundary, enclose, screen, restrict access to, or decorate any lot, building, or structure."

1.4 According to Subsection 08.02, General Fence Standards, Article 08, Landscape and Fence Standards, of the Unified Development Code (UDC), "Unless otherwise provided for in this section (i.e. Section 08, Fence Standards), the following material requirements shall apply to all residential and non-residential fences:

• Permitted fencing materials are limited to wood pickets, vinyl coated chain link, wrought iron, decorative metal (i.e. with the appearance of wrought iron but is made of powder-coated steel, aluminum or covered with a corrosion protection finish), brick, stone, split face CMU or burnished block, vinyl, fiberglass composite, and concrete with stone face/form liner."

1.5 According to Subsection 08.03, Residential Fences, Article 08, Landscape and Fence Standards, of the Unified Development Code (UDC), "Transparent Fencing. (a) Wrought Iron Fences. All new transparent fencing shall be wrought iron that is a minimum of four (4) feet in height and a maximum of eight (8) feet in height."

I.6 Subsection 08.03(B)(3), Special Exceptions, Article 08, Landscape and Fence Standards, of the Unified Development Code (UDC) states that, "the Planning and Zoning Commission may consider alternative materials that are permitted by Subsection 08.02(B), and/or alternative fence standards on a case-by-case basis."

1.7 In this case, the applicant is requesting to repair and replace the four (4) foot, wood picket fence and wooden posts. While wood picket fences are a permitted fencing material, wooden posts are not permitted per the UDC standards. In addition, the subject property is subject to the Transparent Fencing standards which requires a wrought iron fence on the subject property.

I.8 Please note the scheduled meeting for this case:

(1) Planning & Zoning meeting will be held on January 14, 2025 at 6:00 PM in the City Hall Council Chambers.

1.9 Please note that a representative is required to be present for the meeting to answer any questions the Planning and Zoning Commission may have regarding your request.





City of Rockwall Planning & Zoning Department 385 S. Goliad Street Rockwall, Texas 75087 (P): (972) 771-7745 (W): www.rockwall.com

The City of Rockwall GIS maps are continually under development and therefore subject to change without notice. While we endeavor to provide timely and accurate information, we make no guarantees. The City of Rockwall makes no warranty, express or implied, including warranties of merchantability and fitness for a particular purpose. Use of the information is the sole responsibility of the user.



	DEVELOPMENT APPLICA City of Rockwall Planning and Zoning Department 385 S. Goliad Street Rockwall, Texas 75087		STAFF USE ONLY PLANNING & ZONIF NOTE: THE APPLIC CITY UNTIL THE PL SIGNED BELOW. DIRECTOR OF PLA CITY ENGINEER:	ATION IS NOT CO ANNING DIRECTC NNING:	R AND CITY ENGI	
	PROPRIATE BOX BELOW TO INDICATE THE TYPE O				30X]:	
☐ PRELIMINARY PL ☐ FINAL PLAT (\$300 ☐ REPLAT (\$300.00 ☐ AMENDING OR M ☐ PLAT REINSTATE SITE PLAN APPLICA ☐ SITE PLAN (\$250.0	100.00 + \$15.00 ACRE) ¹ AT (\$200.00 + \$15.00 ACRE) ¹ 0.00 + \$20.00 ACRE) ¹ + \$20.00 ACRE) ¹ INOR PLAT (\$150.00) MENT REQUEST (\$100.00) TION FEES:	☐ ZONIII ☐ SPEC ☐ PD DE OTHER A ☐ TREE ☑ VARIA <u>NOTES:</u> È IN DETER PER ACRE A À \$ \$1,000.	APPLICATION FEES NG CHANGE (\$200.0 IFIC USE PERMIT (\$ EVELOPMENT PLAN APPLICATION FEES REMOVAL (\$75.00) NNCE REQUEST/SPI MINING THE FEE, PLEASE MOUNT. FOR REQUESTS OF FEE WILL BE ADDED CONSTRUCTION WITHOUT	0 + \$15.00 ACRE 200.00 + \$15.00 S (\$200.00 + \$15 : ECIAL EXCEPTION USE THE EXACT ACF ON LESS THAN ONE A TO THE APPLICATION	ACRE) 1 & 2 5.00 ACRE) 1 DNS (\$100.00) 2 REAGE WHEN MULTIPL ICRE, ROUND UP TO O IN FEE FOR ANY RE	NE (1) ACRE. QUEST THAT
	RMATION [PLEASE PRINT]	- 75007				
ADDRESS	214 Lakeview Drive, Rockwall Texas	s 75087				
SUBDIVISION	Lakeridge Park		LOT	5	BLOCK	А
GENERAL LOCATION						
ZONING, SITE PLA	N AND PLATTING INFORMATION [PLEASE	E PRINT]				
CURRENT ZONING		CURREN	TUSE			
PROPOSED ZONING		PROPOSE	DUSE			
ACREAGE	LOTS [CURRENT]			.OTS (PROPOSE	וח	
SITE PLANS AND P REGARD TO ITS AP RESULT IN THE DEN	LATS: BY CHECKING THIS BOX YOU ACKNOWLEDGE TH PROVAL PROCESS, AND FAILURE TO ADDRESS ANY OF S IIAL OF YOUR CASE.	IAT DUE TO TH STAFF'S COMME	E PASSAGE OF <u>HB31</u> NTS BY THE DATE PF	67 THE CITY NO ROVIDED ON THE	LONGER HAS FLE DEVELOPMENT C	EXIBILITY WITH ALENDAR WILL
OWNER/APPLICA	NT/AGENT INFORMATION [PLEASE PRINT/CHE	ECK THE PRIMAI	RY CONTACT/ORIGIN/	L SIGNATURES	RE REQUIRED]	
	onyelle Fenton		CANT			
CONTACT PERSON		CONTACT PEF	SON			
ADDRESS 21	4 Lakeview Dr	ADDF	RESS			
CITY, STATE & ZIP RO	ockwaili, TX	CITY, STATE	& ZIP			
PHONE 97	72-896-7158	PH	IONE			
E-MAIL do	onyellef@aol.com	E-	MAIL			
STATED THE INFORMATION	ATION [REQUIRED] GNED AUTHORITY, ON THIS DAY PERSONALLY APPEARED I ON THIS APPLICATION TO BE TRUE AND CERTIFIED THE I M THE OWNER FOR THE PURPOSE OF THIS APPLICATION; ALD , TO COVER THE COST OF THIS APPLICATION, HAS	FOLLOWING:	SUBMITTED HEREIN IS	TRUE AND CORRE	ER] THE UNDERS	
Decenter INFORMATION CONTAINED N	20 Hereit Constant and the cost of this application, i agree MTHIN THIS APPLICATION TO THE PUBLIC. THE CITY IS WITH THIS APPLICATION, IF SUCH REPRODUCTION IS ASSOC	E THAT THE CITY ALSO AUTHORIZ	OF ROCKWALL (I.E. "(ED AND PERMITTED	CITY") IS AUTHORI TO REPRODUCE A T-FOR PUBLIC INFO	NY COPYRIGHTED	D TO PROVIDE INFORMATION
GIVEN UNDER MY HAND AN	ID SEAL OF OFFICE ON THIS THE <u>5</u> DAY OF <u>Dec</u> OWNER'S SIGNATURE	ember	2024	My My	oril Christine Tode Commission Expir 9/22/2025 Notary ID 133347323	d es
NOTARY PUBLIC IN AND FO		d	L L MY C	COMMISSION EXPL		.2092





City of Rockwall Planning & Zoning Department 385 S. Goliad Street Rockwall, Texas 75087 (P): (972) 771-7745 (W): www.rockwall.com

The City of Rockwall GIS maps are continually under development and therefore subject to change without notice. While we endeavor to provide timely and accurate information, we make no guarantees. The City of Rockwall makes no warranty, express or implied, including warranties of merchantability and fitness for a particular purpose. Use of the information is the sole responsibility of the user.



Donyelle Fenton 972-896-7158 214 Lakeview Dr Rockwall, TX 75087

Series A

Dec 5th, 2024

Re: Fence/Other Structure replacement - Permits


I'm requesting approval to obtain a permit to replace existing backyard transparent wood fencing and other structure with cedar pickets and posts.

My property has a view of the lake, for that reason I'd prefer not to obstruct that view by installing a privacy fence. As for options of transparent fencing, I don't feel wrought iron is aesthetically pleasing for my home. Lakeridge Park is a custom home neighborhood where no one house is the same. Varying in age and value, there are many fencing styles/types constructed throughout the neighborhood.

Appreciate your consideration.

Regards,

donyellef@aol.com

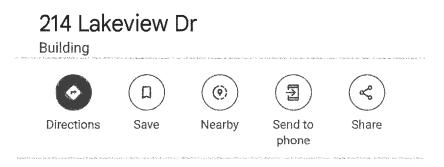




214 Lakeview Dr



Map data ©2024 , Map data ©2024 Google 20 ft





214 Lakeview Dr, Rockwall, TX 75087